

Coffs Harbour City Council

Transport Asset Management Plan

2014 to 2024





Document Control

Document ID: Transport Asset Management Plan

Rev.	Date	Revision details	Author	Approval
1	November 2010	First edition	C Smith	
2	December 2011	"First Cut" Asset management plan for all General Fund assets (mostly involving the addition of other asset classes)	Morrison Low	B Lawson
3	January 2014	"Second Cut" Transport-specific Asset Management Plan. Format change, community consultation and modelling of proposed maintenance and renewal strategies added.	B Lawson	B Lawson

This document relies heavily upon the guidance of the International Infrastructure Management Manual, 2011 and also acknowledges the community of interest shared with other NSW Councils managing assets on behalf of their community.

Table of Contents

1.	Executive Summary	6
2.	Introduction	7
	2.1 Background	7
	2.1.1 Community Strategic Plan	7
	2.1.2 Resourcing Strategy	9
	2.1.3 Relationship with Council's Annual Financial Statements	9
	2.2 Purpose of the Transport Asset Management Plan	.10
	2.3 Asset Management Approach	. 10
	2.4 Scope of this Plan	. 11
	2.4.1 Road Ownership and Classification	. 12
	2.4.2 Road Asset Hierarchy	.12
	2.5 Internal Stakeholders and Structure	.16
3.	Levels of Service	. 17
	3.1 Customer research and expectations	. 17
	3.1.1 Customer Requests	.17
	3.1.2 Community Survey regarding Levels of Service 2012	.18
	3.1.3 Community Engagement Regarding Levels of Service 2013	.19
	3.2 Legislative requirements	.23
	3.3 Current levels of service	.25
	3.3.1 Customer Levels of Service	.25
	3.3.2 Technical Levels of Service – Maintenance	.25
	3.3.3 Technical Levels of Service – Capital Works Prioritisation	. 25
	3.4 Desired levels of service	.26
	3.5 Review of levels of service and adoption of LoS Standards	.26
4.	Future Demand	.27
	4.1 Demand drivers, forecasts, impacts and response	.27
	4.2 Demand Management Plan	.28
	4.3 Planning for Growth	.29
	4.3.1 Developer Contributions	.29
	4.3.2 Pacific Highway	.29
5.	Lifecycle Management Plan for Sealed Roads	.30
	5.1 Background Data	30

5.1.1 Age	30
5.1.2 General Characteristics of the Sealed Road Network	31
5.1.3 Asset Capacity and Performance	31
5.1.4 Asset Condition	32
5.1.5 Asset Valuations and Other Calculations for Financial Repo	rting34
5.1.6 Deterioration Modelling	35
5.1.7 Modelling pavement maintenance costs relative to asset co	ondition37
5.2 Risk Management Plan	39
5.3 Routine Operations and Maintenance Management Plan	40
5.3.1 Historical funding for sealed road maintenance	40
5.3.2 Routine Operations Strategy	41
5.3.3 Responsive Maintenance Strategy	41
5.3.4 Emergency Response	43
5.3.5 Preventative Maintenance	43
5.4 Renewal Management Plan	44
5.4.1 Target Level of Service	44
5.4.2 Prioritisation, Scope and Estimation of Work	44
5.4.3 Strategy	44
5.4.4 Renewal of pavements	45
5.5 Creation / acquisition / upgrade Plan	47
5.6 Disposal plan	49
6. Lifecycle Management Plan for Other Transport Assets	50
6.1 Scope	50
6.2 Identification and prioritisation of defects	51
6.3 Lifecycle Management for other Transport Assets	51
Concrete bridges	51
Footpaths and Cycleways	51
Kerb and Gutter	51
Unsealed Roads	51
Footbridges (including boardwalks)	51
Medians and Roundabouts	52
Road furniture	52
Timber Bridges	52
7. Financial Summary	Error! Bookmark not defined.

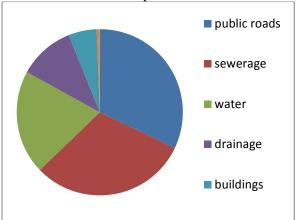
8. /	Asset Management Practices	53
	Asset Tasks and Duties	.53
	Service Level Agreement	53
	Monthly Reporting	53
	Standards	.53
	Works Orders	.53
9. ا	Improvement Plan	.55
AP	PENDIX 1 — Target Road Asset Inspection Frequencies Error! Bookmark not define	ed.
AP	PENDIX 2- Draft Maintenance Response Levels of Service Error! Bookmark not define	ed.
Ар	pendix 3 – Proposed Capital Works Program – Roads	.57
Ар	pendix 4 – Proposed Capital Works Program for Other Transport Assets	.58

1. Executive Summary

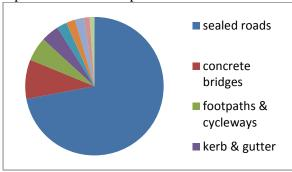
The NSW Local Government Act, 1993 establishes Coffs Harbour City Council as the "custodian and trustee" of a diverse array of public assets, including roads.

The Roads Act, 1993 establishes Council as the roads authority for all public roads within the Coffs Harbour City Local Government Area (LGA) with the exception of the Pacific Highway.

Public roads make up almost one third of the total \$2B replacement value of public assets for which Council is responsible.



Council's 704km of sealed roads make up almost three quarters of the \$627M replacement value of public roads.



Given that sealed roads are the majority of the asset value, they are also the focus of challenges around service provision not only in terms of funding, but also satisfying community expectations.

Feedback from the 2012 Community Survey clearly identified sealed road maintenance as *the* most important service Council provides, yet it (along with unsealed road and public toilet maintenance) were rated lower in terms of satisfaction than any other services.

Council's annual financial statements tell the story with regards to the financial challenge of improving the delivery of transport assetrelated services:

- \$4.8M is spent on maintenance, but \$5.8M is required to maintain them to a satisfactory standard.
- \$3.2M is spent on asset renewal, but they are depreciating at a rate of \$14.9M each year. \$66.8M is estimated to be required to address the 'backlog' and bring assets up to a satisfactory condition.

In 2013, in recognition of its limited resources, Council undertook community engagement regarding levels of service. Participants were able to understand the impacts of their choices on the average residential rate bill.

In the case of transport assets, an additional \$3.2M was required to maintain current levels of service.

The consensus from a statistically significant reference panel was that the services Council provides are valued, and the community is willing to pay to maintain them.

This Transport Asset Management Plan (TAM Plan) has been prepared to describe how Council plans to deliver current levels of service now and into the future in the most cost effective way.

Given the long-lived nature of these assets, decisions made today can make a big difference for future generations. The adoption of this TAM Plan represents responsible custodianship by Council.

When Coffs Harbour 2030, the Community Strategic Plan, is reviewed in 2016 following the election by the incoming Council, the levels of service and priorities for funding provided for the programs described herein will be reviewed.

As the information upon which this TAM Plan is based and the organisational structures and systems that support it are refined and mature, the picture will become clearer. An improvement plan is included to guide these efforts, and should be read in conjunction with Council's Asset Management Strategy.

2. Introduction

2.1 Background

Council's Charter (section 8 of the Local Government Act, 1993) establishes Council's charter including Council's role as the custodian and trustee of public assets. Council is to effectively plan for, account for and manage the assets for which it is responsible.

2.1.1 Community Strategic Plan

Section 402 of the Act requires Council to develop a Community Strategic Plan that identifies the main priorities and aspirations for the future of the local government area.

The Community Strategic Plan, Coffs Harbour 2030, is divided into five themes:

- Learning and Prospering
- Looking after our Community
- Looking after our Environment
- Moving Around; and
- Places for Living.

Whilst the Transport Asset Management Plan arguably underpins many other objectives and strategies within the other themes, obviously the achievement of the vision, objectives and strategies under the "Moving Around" theme is the primary focus.

Moving Around



Vision - We make best use of an excellent, environmentally friendly public transport system. Many of us walk and cycle from place to place. We are well connected to each other and services.

Objective - MA 1 We have an integrated, accessible and environmentally-friendly mixed mode transport system servicing the region

transport system servicing the region						
Strategy	Role	External Stakeholders				
MA 1.1 Plan for new transport infrastructure	ProviderFacilitatorAdvocate	 Public transport providers Roads and Maritime Services Federal Government Transport NSW 	 Australian Rail Track Corporation Department of Planning and Infrastructure (NSW) 			
MA 1.2 Improve the effectiveness of the existing transport system	ProviderFacilitatorAdvocate	 Public transport providers Roads and Maritime Services Airlines Transport NSW 	 Australian Rail Track Corporation Department of Planning and Infrastructure (NSW) 			
MA 1.3 Promote increased public transport, pedestrian and cycle usage and reduced car usage	ProviderFacilitator	 Public transport providers Roads and Maritime Services Business Leaders Transport NSW 	 Department of Planning and Infrastructure (NSW) Federal Government 			
MA 1.4 Integrate cycle way and footpath networks including linking schools, shops and public transport	 Provider 	Roads and Maritime Services	Transport NSW			

Objective - MA 2 We have a system of well-maintained and safe roads for all users

Strategy	Role	External Stakeholders	
MA 2.1 Ensure adequate maintenance and renewal of roads, footpaths and cycleways	• Provider	 Roads and Maritime Services Transport NSW 	Department of Infrastructure and Transport (Federal)
MA 2.2 Facilitate safe traffic, bicycle and pedestrian movement	• Provider	 Roads and Maritime Services Transport NSW 	Department of Planning and Infrastructure (NSW)
MA 2.3 Reduce the impact of the highway on our community	Facilitator Advocate	 Roads and Maritime Services Australian Rail Track Corporation Transport NSW 	 Department of Trade and Investment (NSW) Railcorp

2.1.2 Resourcing Strategy

Section 403 of the Act requires Council to develop a Resourcing Strategy, including long term financial planning, workforce management planning and asset management planning for the provision of the resources required to implement the strategies established by the community strategic plan that the council is responsible for.

The Resourcing Strategy then informs the Delivery Program (DP) and Operational Plan (OP) – Council's 4 and 1 year budgets. The relationship between the relevant documents is shown in the figure below.



It is important to note that this Asset Management Plan has been prepared to **integrate** with the "sustainable case" for the Long Term Financial Plan (LTFP). Should the resources allocated in the LTFP, DP and OP change, this Plan must be revised to define what levels of service can be provided, and how lifecycle costs associated with delivering this level of service are to be minimised.

With less funding than proposed to be allocated in this Asset Management Plan, the current level of service will not be able to be provided.

Council's Asset Management Policy is included in the Asset Management Strategy (part of the Resourcing Strategy) and formalises Council's commitment to asset management.

Council recognises that the Policy vision is yet to be fully realised and so the Strategy identifies:

- gaps between the current situation (how we manage assets) and the Policy vision
- actions to be taken to close the gaps, including resources and timeframes

2.1.3 Relationship with Council's Annual Financial Statements

Whilst not specifically noted in the diagram above, information in the Annual Report is supplemented by Council's Annual Financial Statements. Asset-related information is critical to enable Council to give stakeholders a clear picture of Council's financial situation. The information contained in this Asset Management Plan aligns information reported in Council's Financial Statements. Section 5.1.5 details how information relevant to the production of the statements is calculated.

2.2 Purpose of the Transport Asset Management Plan

This Transport Asset Management (TAM) Plan describes how the resources allocated by Council will be utilised to deliver the proposed levels of service for transport assets in the most cost effective way.

Key elements of the plan are:

- 2. Background and description of the assets covered by the Plan
- 3. Levels of service to be provided
- 4. Future demand requirements, particularly for growth, and how these will be addressed
- 5. Lifecycle management plan for sealed roads, specifically:
 - o Information and assumptions on the asset
 - o maintenance levels of service
 - o renewal programs
 - o new asset acquisition and construction
 - o risk management
- 6. Lifecycle management plan for other transport assets
- 7. Financial summary
 - o Where limited resources will be spent (as per lifecycle management plan)
 - o Sources of funding
- 8. Asset management practices (systems and processes to manage assets)
- 9. Monitoring and review
- 10. Improvement plan

Appendices to the TAM Plan provide specific details on maintenance and capital (new and replacement) programs.

2.3 Asset Management Approach

The International Infrastructure Management Manual defines two approaches to asset management:

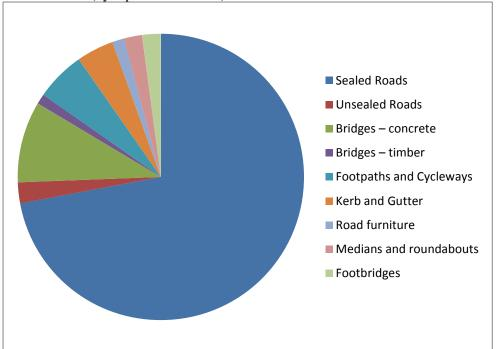
- 'core' asset management is a 'top down' approach where analysis is undertaken at the system or network level regarding the strategies for delivering agreed service levels.
- 'advanced' asset management is a 'bottom up' approach where information is gathered on individual assets to support the optimisation of activities and programs to meet agreed service levels.

Whilst Council has significantly increased its emphasis on Asset Management in recent years (as discussed further in the Asset Management Strategy) the organisational capacity arising from a clear asset-focused structure, systems and processes will take time to build and mature. Also, the information necessary to enable 'advanced' asset management decision making will take time to gather and evaluate.

The focus at this stage is on the 'big ticket' items – a 'core' asset management approach. With respect to transport assets, this is particularly the sealed road network, where there is a clear need to take action to improve current maintenance and renewal activities in order to maintain current levels of service and reduce the long-term (lifecycle) costs of providing the asset.

2.4 Scope of this Plan

This TAM Plan covers all transport assets under the care and control of Council. By far the majority of these assets (by replacement value) are in the sealed road network as shown below.



The quantities and replacement value of each transport asset category are set out in the table below.

Asset Category	Quantity	Total Replacement Value (\$M)
Sealed Roads ¹	704km	451,810
Unsealed Roads	128 km	14,789
Bridges – concrete	102 No	57,521
Bridges – timber	69 No	7,081
Footpaths and Cycleways	150 km	35,131
Kerb and Gutter	540 km	26,413
Road furniture		8,443
Signs and fixtures	2,300 No	
Bus shelters	60 No	
Guardrail and barriers	15,290 m	
Medians and roundabouts ²	35 No	12,846
Footbridges and boardwalks	183 No	13,166
Total replacement value of transport assets		627,200

^{1.} sealed roads includes Airport runway, taxiway, carpark etc. however these assets are separately funded by revenues from Airport operations as set out in section 7. Both ground level and multi-storey carparks are included in sealed roads in accordance with accounting definitions.

^{2.} whilst roundabouts are reported separately herein in accordance with Special Schedule 7 of the annual financial statements, the maintenance and renewal of these is considered together with sealed roads (given that the assets are the same).

2.4.1 Road Ownership and Classification

The Roads Act, 1993 establishes Council as the roads authority for all public roads (i.e. land dedicated as public road, in Council's ownership) within the Coffs Harbour City Local Government Area (LGA) other than freeways, crown roads and roads for which some other public authority such as Roads and Maritime Services (RMS) have been declared the roads authority.

The Pacific Highway is declared a freeway from the southern boundary of the LGA to Englands Road, and classified as a state road (where RMS is the road authority) from here through the city to Sapphire. The Sapphire to Woolgoolga project to the north (currently nearing completion) will also a declared freeway.

The significance of the upgrades in terms of this TAM Plan is that Council will become the road authority for those portions of the old highway (i.e. the road assets currently classified as state road and managed by NSW Roads and Maritime Services) that remain in use under the terms of a handover agreement.

Issues surrounding the Pacific Highway are further discussed in section 4.3.2.

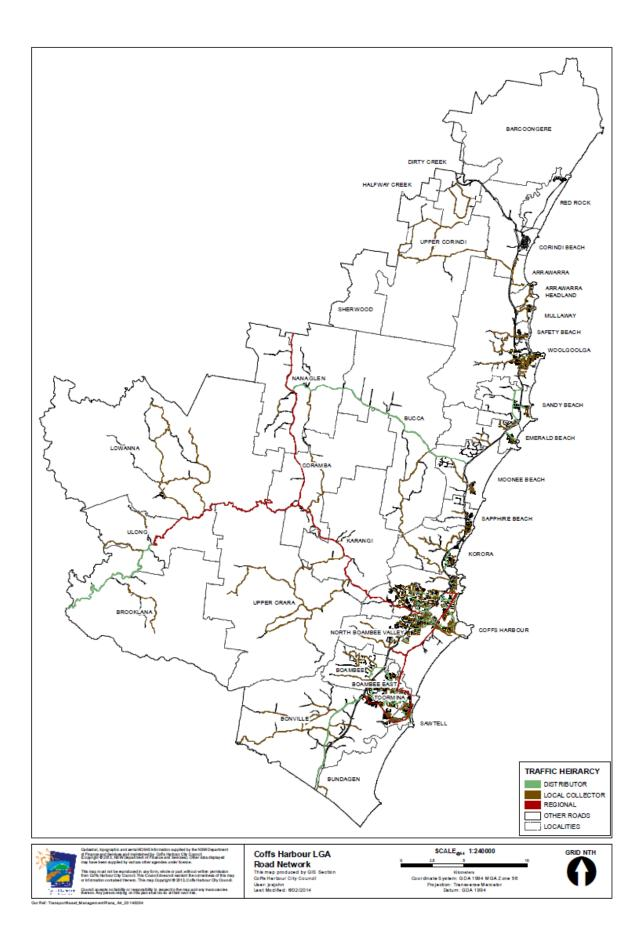
There are a number of roads classified as regional roads in the LGA where Council is the road authority. Under the terms of the Regional Roads Block Grant program Council receives funding assistance from RMS as detailed in section 7.

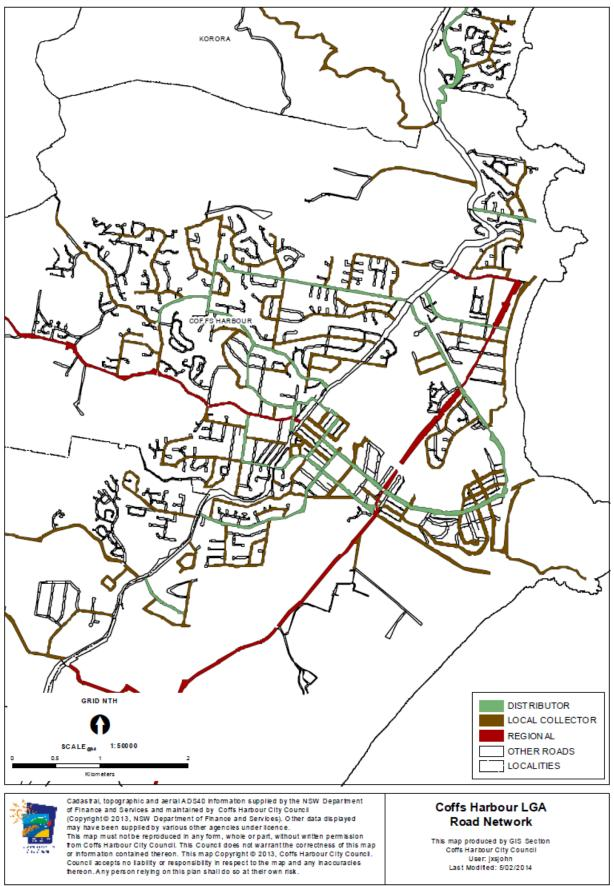
2.4.2 Road Asset Hierarchy

In order for Council to prioritise its limited resources, a road asset hierarchy has been developed (in accordance with Ausspec Guidelines). The lengths of road in each class of the hierarchy are set out below.

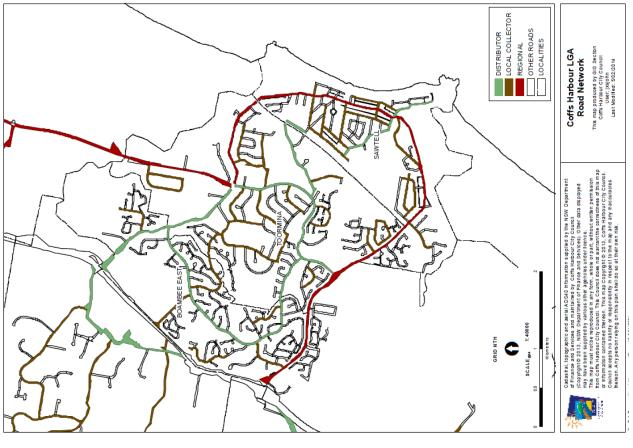
Road Hierarchy	Length (km)
Regional Roads	70
Distributor Roads	81
Collector Roads	293
Local Roads	
Sealed	258
Unsealed	128
Unmade	24

The following maps provide an overview of the road assets under Council control.





Our Ref: TransportAsset_ManagementPlans_A5_2 0140204





2.5 Internal Stakeholders and Structure

Within Council's Corporate Business directorate, the Finance division has the largest involvement in the management of assets terms of satisfying statutory obligations regarding asset-related reporting. Council's Corporate Information Systems division provides services in relation to the Asset Management Software systems utilised, and also the Geographical Information System that forms the foundation of much of the asset-related data.

Within Council's City Planning directorate, the Sustainable Planning division has involvement in terms of understanding the infrastructure needs of future growth areas and demand from growth generally. The Development Assessment division is responsible in relation to new developments (where Council is the approval authority for developments) for ensuring that Council's requirements regarding the provision of community assets to be acquired by Council as part of a development are met.

Primary responsibility for management of assets rests with the City Infrastructure Services directorate, which is structured into three basic functions:

- Strategic Asset Planning (developing strategies regarding what assets we have and what we need in future to deliver the required level of service as determined by Council)
- Infrastructure Program Management (ensuring Council obtains value for money from internal and external service providers delivering infrastructure-related services)
- Internal Service Providers deliver a range of services including:
 - o Engineering Services (investigation and design of new and renewed assets as well as assessment of infrastructure-related issues arising from development applications)
 - o CityWorks (operations, maintenance, renewal and construction of new assets)
 - o Environmental Laboratory (testing for water, sewage and other purposes)

The roles and responsibilities of each group are best understood in the context of the Asset Management Practices performed. These are discussed in section 8.

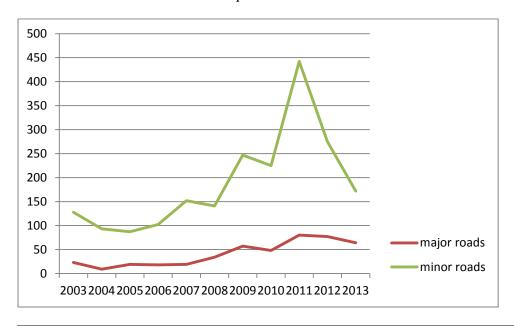
3. Levels of Service

3.1 Customer research and expectations

3.1.1 Customer Requests

Customer requests are the most basic means by which failure to meet expectations with regards to services delivered via transport assets can be measured.

The following chart details the number of customer requests regarding transport assets over the past ten years. It would appear that the general trend is that requests are increasing. The spike in 2011 is due to a wet year with sustained rainfall, meaning deterioration of pavements was higher than normal and resources for maintenance inadequate.



	2003	2004	2005	2006	2007	2008	2009	2010	2011	2012	2013
major roads	23	9	19	18	19	34	57	48	80	77	64
minor roads	128	93	87	102	152	141	247	225	442	275	172
Total	151	102	106	120	171	175	304	273	522	352	236

3.1.2 Community Survey regarding Levels of Service 2012

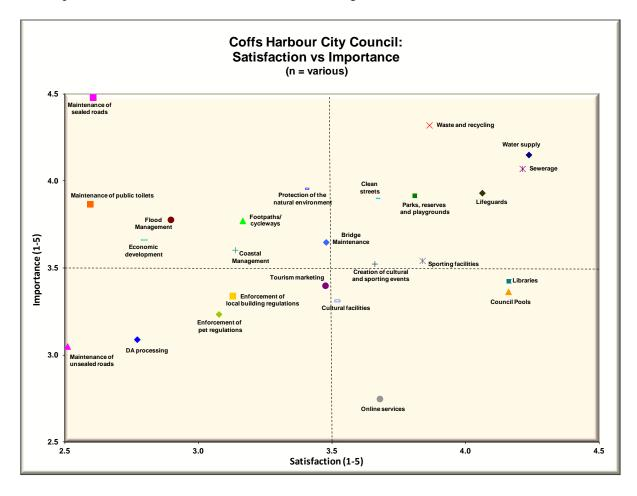
In early 2012, Council undertook a community survey regarding levels of service and asked the community to rate each of 26 external services with regards to:

- importance of the service
- satisfaction with current level of service delivered.

Further information can be found in the Resourcing Strategy. With respect to assets included in this Transport Asset Management Plan, the following services were included:

- maintenance of sealed roads
- maintenance of unsealed roads
- maintenance of bridges
- footpaths and cycleways
- cleanliness of streets

The responses for each of these services is included in figure 1 below.



The 'gap' between importance and satisfaction for the maintenance of sealed roads service was higher than for any other service Council provides, indicating that Council should consider devoting more resources towards delivering this service in order to close the gap.

With respect to other services covered by this AMP, footpaths and cycleways was arguably the next priority – understandable given our ageing population and identified needs to connect a number of portions of the network.

Bridge maintenance was arguably the next priority – although perhaps this needs to be taken in context: with the exception of structures in very poor condition (e.g. poor ride quality), bridges are generally seen to be providing the service they are designed for so long as they are not load limited (which very few of Council's bridges are).

The low priority score for unsealed roads arguably reflects the fact that the majority of the population of the local government area reside in urban areas and many do not travel on unsealed roads. The low satisfaction rating arguably reflects the fact that those who do are unsatisfied with the service being provided.

It would appear that current levels of service for street cleaning are considered adequate relative to other services.

3.1.3 Community Engagement Regarding Levels of Service 2013

In late 2013, Council undertook a community engagement process around levels of service (LoS) with the specific intention of achieving a financially sustainable financial position as discussed in the Resourcing Strategy under the "road to sustainability".

The community was asked to provide feedback on LoS bearing in mind the costs of service delivery for a total of 24 services corresponding to the services defined in the 2012 Community Survey.

The following services are related to this TAM Plan:

- Roads and Bridges
- Footpaths and Cycleways
- Public Toilets, Street Cleaning and Litter Bins (in relation to street cleaning)

Respondents had to choose from a number of LoS options for each service. For each option there was:

- A description of what that LoS would "looked like" in a way that would be meaningful to the community
- A cost for the delivery of that LoS.

As part of the introduction to the "budget allocator" tool, Council's unsustainable financial position was noted, and the fact that inadequate funding for maintenance and renewal of infrastructure (i.e. that current levels of service could not be maintained) was a key reason for this.

As such, respondents were only given two options with regards to infrastructure-related services:

- 1. Enhanced LoS
- 2. Sustainable LoS

The impact of adopting a sustainable LoS for infrastructure was that an additional \$6M funding was required.

With regards to operational services (such as street cleaning) respondents were given four options:

- 1. Increase LoS
- 2. Maintain current LoS
- 3. Mid-range decrease to LoS
- 4. Minimum LoS

If respondents wished to offset the impact on rates of the funding increase for infrastructure, it was possible to select the minimum LoS for all other services and avoid a Special Rate Variation.

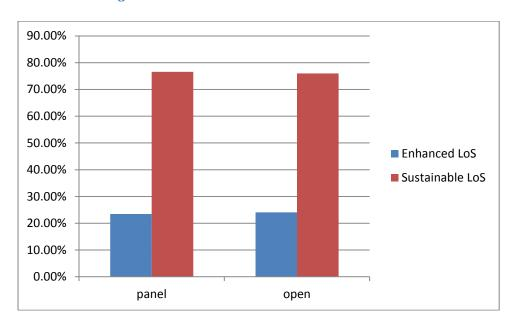
Effectively, respondents were asked whether they wanted to maintain the current levels of service – and the consensus was that they did.

On the basis of this feedback, Council resolved to seek feedback from the community regarding a special rate variation to maintain current levels of service.

Further details of this process are provided in the Resourcing Strategy.

The information relevant to services contained in this TAM Plan is presented on the following pages.

Roads and Bridges

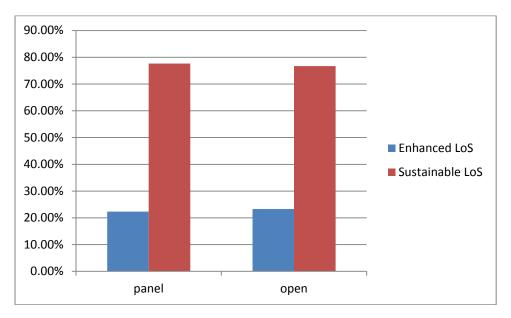


Ontion	Funding	LoC description
Option	required (\$)	LoS description
		In addition to sustainable LOS, address more of the backlog of
Enhanced		outstanding work (failed roads, kerb, carparks, etc.) (use comments
LOS	11,040,000	to tell us your priorities
		Each year: renewal of 6-7km of failed road pavements (total road
		length 820km) and better road maintenance (patching potholes,
		etc.), replace 2-3 of our 170 bridges, 750m of failed kerb and gutter
Sustainable		(total kerb length 540km), replace worn out signs and guardrail,
LOS	10,840,000	renew 2-3 of our 57 carparks
Current		
Budget	7,630,000	Unsustainable

Summary of comments

- Safety issue, high priority
- Various areas noted as needing kerb and gutter, footpaths
- Need better maintenance practices, not fix it and come back again
- Lower standards to save money

Footpaths and Cycleways



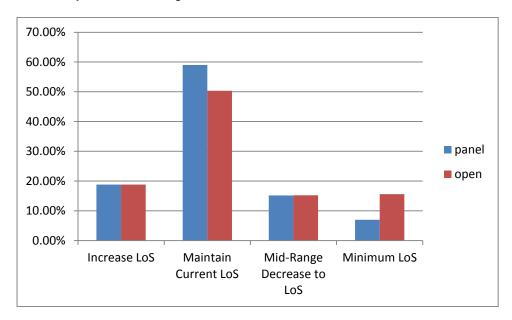
	Funding	
Option	required (\$)	LoS description
		In addition to sustainable LOS, address more of the backlog of
		outstanding work (damaged footpath) and recommence construction
Enhanced		of new footpaths and cycleways in high use / high priority areas
LOS	480,000	(use comments section to make suggestions)
Sustainable		Each year: repair and renewal of 1km of our 150km of footpaths
LOS	430,000	and cycleways
Current		
Budget	330,000	Unsustainable

Summary of comments

- Safety issue, high priority
- Various areas noted as needing kerb and gutter, footpaths
- Need better maintenance practices, not fix it and come back again
- Lower standards to save money
- Footpaths and cycleways encourage sustainable transport modes and will attract tourists
- There are more options for cyclists but footpaths are important for accessibility for and ageing population

Public Toilets, Street Cleaning and Litter Bins

Note: only street cleaning is relevant to this TAM Plan



Option	Funding required (\$)	LoS description
Орион	required (\$)	•
		High-use toilets cleaned three times daily (more in peak periods),
		low use toilets cleaned daily, pressure clean all toilets 3 times/year,
		"attention to detail" clean weekly, annual pressure washing of
Increase		footpaths in CBD and town centres, add extra litter bins in priority
LOS	1,300,000	locations (use comments section to tell us your priorities)
		High-use toilets cleaned three times daily, low use toilets cleaned
Maintain		once daily, CBD and town centres cleaned of litter and
LOS	1,200,000	objectionable material, emptying of litter bins in streets and parks
		High-use toilets cleaned three times daily, low use toilets cleaned
		once every 3 days (currently daily), consider demolition of 3 low-use
Mid-range		toilets, reduce cleaning efforts in CBD and town centres increasing
decrease		litter and objectionable material on streets and paths, reduce
LOS	1.080.000	number of litter bins (tell us your priorities)
	.,000,000	High-use toilets cleaned twice daily (currently 3), low use toilets
		cleaned once every 3 days (currently daily), 3 low-use toilets
Decrease		demolished, cleaning efforts in CBD and town centres cut by a third,
LOS to	000 000	increasing litter and objectionable material on streets and paths,
minimum	960,000	significantly reduce number of litter bins (tell us your priorities)

Summary of comments

- Support as the service is valued, good for tourism, etc.
- Need to increase prosecution of 'litter bugs'
- Comfortable with demolition of low use toilets

3.2 Legislative requirements

Council has obligations under a range of legislation as set out below.

Legislation	Requirement
Civil Liability (Personal Responsibility) Act 2002	minimising the risks to those using its assets via the establishment of systems to identify, prioritise and repair maintenance defects in its assets. The only defence available to Council (in defending public liability claims) is that Council was unable to undertake a particular repair that resulted in an injury because of inadequate resources. In such cases, Council must demonstrate that it has prioritised its limited resources for the repair of such defects based on the level of risk. Funding for maintenance of transport assets overall has been prioritised relative to other services as part of the formulation of Council's Resourcing Strategy and Delivery Program, having regard to the life cycle costs of providing the infrastructure. The maintenance response levels of service contained are the means by which Council will prioritise the repair of maintenance defects that present a risk to those using Council's transport assets.
Environmental Planning and Assessment Act 1979	An Act to institute a system of environmental planning and assessment for the State of New South Wales. Among other requirements the Act outlines the requirement for the preparation of Local Environmental Plans (LEP), Development Control Plans (DCP), Environmental Impact Assessments (EIA) and Environmental Impact Statements.
Work Health and Safety Act, 2011 Workers Compensation Act, 1987 Workplace Injury Management and Workers Compensation Act, 1998	Sets out roles and responsibilities to secure the health, safety and welfare of persons at work and covering injury management, emphasizing rehabilitation of workers particularly for return to work. Council is to provide a safe working environment and supply equipment to ensure safety.
Threatened Species Conservation Act 1995	An Act to conserve threatened species, populations and ecological communities of animals and plants.
Protection of the Environment Operations Act 1997	Council is required to exercise due diligence to avoid environmental impact and among others are required to develop operations emergency plans and due diligence plans to ensure that procedures are in place to prevent or minimise pollution.
Road Transport (Safety and Traffic Management) Act 1999	Facilitates the adoption of nationally consistent road rules in NSW, the Australian Road Rules. It also makes provision for safety and traffic management on roads and road related areas including alcohol and other drug use, speeding and other dangerous driving, traffic control devices and vehicle safety accidents.
Road Transport (General) Act 2005	Provides for the administration and enforcement of road transport legislation. It provides for the review of decisions made under road transport legislation. It makes provision for the use of vehicles on roads and road related areas and also with respect to written off and

Legislation	Requirement
	wrecked vehicles.
Roads Act 1993	Sets out rights of members of the public to pass along public roads, establishes procedures for opening and closing a public road, and provides for the classification of roads. It also provides for declaration of the RTA and other public authorities as roads authorities for both classified and unclassified roads, and confers certain functions (in particular, the function of carrying out roadwork) on the RTA and other roads authorities. Finally it provides for distribution of functions conferred by this Act between the RTA and other roads authorities, and regulates the carrying out of various activities on public roads.
Disability Discrimination Act 1992	The Federal Disability Discrimination Act 1992 (D.D.A.) provides protection for everyone in Australia against discrimination based on disability. It encourages everyone to be involved in implementing the Act and to share in the overall benefits to the community and the economy that flow from participation by the widest range of people.
Native Vegetation Act 2003	This Act regulates the clearing of native vegetation on all land in NSW, except for excluded land listed in Schedule 1 of the Act. The Act outlines what landowners can and cannot do in clearing native vegetation.
Australian Standard AS 1742	Australian Standard 1742 which refers to a variety of road and traffic issues.
NSW Road Rules 2008	Road rules that are based on the Australian Road Rules so as to ensure that the road rules applicable in this State are substantially uniform with road rules applicable elsewhere in Australia.

3.3 Current levels of service

Levels of service (LoS) must be considered from three perspectives:

- Customer LoS how users of the asset experience the service being delivered (may include qualitative e.g. user confidence and quantitative e.g. travel speed measures)
- Technical LoS generally quantitative measures of what service was delivered (such as roughness and surface condition of roads, response times to defects)
- LoS standards the 'norm' Council adopts as the service to be delivered (which will include both customer and technical LoS)

3.3.1 Customer Levels of Service

Both the 2012 community survey and 2013 community engagement measured satisfaction with current community LoS (refer section 3.1), albeit that the measures of this LoS were unstated.

As noted in ACTION 1 in the Asset Management Strategy, customer LoS standards will be developed to enable community engagement regarding these in conjunction with the review of the Community Strategic Plan following the 2016 Local Government elections.

For roads, these are likely to include anecdotal measures such as ride quality and the number of potholes. The Customer Request statistics detailed in section 3.1.1 are a very basic measure of some of these.

3.3.2 Technical Levels of Service - Maintenance

As discussed further in section 8, Council has implemented the *Reflect* Maintenance Management System to manage the inspection, prioritisation and repair of maintenance defects.

The draft Maintenance Response Levels of Service in the TAM Plan Summary have been utilised as technical levels of service in the implementation of the system as a 'first cut'.

As noted in ACTION 1 of the Improvement Plan (section 9), the next stage of this project is to evaluate the capacity for Council to achieve these maintenance response levels of service and under what circumstances (e.g. as noted in the draft, resources and asset condition simply do not permit the achievement of these in periods of wet weather).

It is then proposed that the maintenance response levels of service will be recommended to Council for adoption as part of an updated TAM Plan.

It is important to note that they will remain contingent upon weather, however, since in periods of wet weather roads deteriorate rapidly and in Coffs Harbour's situation resources are often required at such times to respond to flood events.

3.3.3 Technical Levels of Service - Capital Works Prioritisation

The condition rating of assets (discussed in section 5.1.4) provides another opportunity to define levels of service. Whilst potholes can be repaired, for example, within a certain timeframe (i.e. by undertaking maintenance works) the road itself will remain rough (poor ride quality) unless rehabilitation or renewal works are undertaken.

For the purposes of community engagement regarding levels of service in 2013, the technical level of service adopted was the maintenance (i.e. holding steady) of current asset condition on average across the network i.e. renewing enough assets to keep pace with deterioration. This LoS has been adopted to produce the renewal strategies set out in section 5.4.

3.4 Desired levels of service

The desired levels of service were gauged in feedback from the 2012 Community Survey regarding Levels of Service.

Maintenance of unsealed roads was the only service where satisfaction, measured on a scale of 1 (unsatisfied) to 5 (satisfied) was less than half (2.5), scoring 2.48.

Maintenance of sealed roads scored only slightly higher (2.61), with footpaths and cycleways (3.17), bridges (3.48) and cleanliness of streets (3.67) scoring higher.

The location of the maintenance of sealed roads service figure 3.1.2-A (top left, high importance / low satisfaction) indicates it is a priority for increased funding.

Yet the desired level of service must be considered in the context of willingness to pay.

As noted in section 3.1.3, the "sustainable LoS" was the lowest-cost option that could be chosen in the 2013 Community Engagement regarding Levels of Service. Unsurprisingly, the majority of respondents chose this option. However it is interesting to note that a significant number of respondents (over 23 and 24% for roads and bridges, 22 and 23% for footpaths and cycleways from the panel and open responses respectively) chose an enhanced level of service despite the increased costs associated with this LoS.

The desired LoS is taken to be the current LoS when the costs of service delivery are considered.

3.5 Review of levels of service and adoption of LoS Standards

As noted in section 3.3.2, plans are in place to review technical LoS for maintenance which will then be presented to Council for adoption as a LoS standard.

As noted in section 3.3.1, plans are also in place to review community LoS standards in conjunction with the review of the Community Strategic Plan.

4. Future Demand

4.1 Demand drivers, forecasts, impacts and response

The table below sets out the drivers for change in demand, the forecast impact of these on the provision of transport asset-related services and what response is planned to address the change in demand.

Demand factor	Present position (2014)	Projection (2031)	Impact on services / how to meet demand
Population	Estimated Resident Population 72431	Projected Population 94,896	Infrastructure needs have been assessed for and plans are in place for those areas identified to grow in population or experience growing demand from population growth. Refer section 4.3.
Demographi cs	Median Age 42 % Population older than 45 is 47%	Median Age 44 % Population older than 45 is 48%	The trend towards an aging population will place a higher demand on some infrastructure assets e.g. footpaths. Pedestrian Access and Mobility Plan (PAMP) have been developed, but often dependent upon grant funding.
Level of service expectation s	Some areas have lower LoS e.g. no kerb or footpath due to lower development standards in the past	Increasing expectations from new residents who come from areas with higher LoS	Council must be clear about funding limitations and inability to deliver higher LoS e.g. no extension of footpaths, no new kerb and gutter.
Transportati on Changes	Environmental responsibility, rising fuel prices and increasing traffic	Increased use of public transport, bicycles and accessible footpath networks	Council to advocate for integrated transport system with a reduced reliance on the use of private motor vehicles. Development of Bike Plan (due for completion 2014) to identify priorities for new cycleways.
Higher Mass Limit (HML) vehicles	HML vehicles are permitted only with Council's concurrence	As technology improves, more HML vehicles may be used	Possible re-evaluation of design parameters. Currently no obligation on council to approve HML access.
Technology	Some technological opportunities identified and adopted.	Technology will be critical for effective asset management	Identify and pursue opportunities to utilise technology. Include in Improvement Plan.
New construction techniques	Modern techniques used	Advancements	Identify and pursue opportunities to adopt new construction techniques.
Increasing Costs	Asset construction, maintenance and renewal costs increasing faster than revenues	Cost increases will continue. Revenue growth will remain restricted.	Better long-term planning. Focus on maximising the service that can be delivered within the funding limitations. Seek efficiency & effectiveness gains.
Environmen t and Climate Change	Current position is known	Future position is uncertain, but indications are that change is likely.	Coastal Zone Management Plan (2013) identifies infrastructure assets affected by coastal erosion and/or inundation hazards under a range of scenarios, assesses risks, costs to address these and actions to be taken.

4.2 Demand Management Plan

Demand for new or enhanced services will be addressed through a combination of managing existing assets, upgrading existing assets and providing new assets based on the ability to fund the priorities identified.

Demand management practices are 'non-asset solutions', an important alternative to 'hard' infrastructure. These may include such things as policy changes, community education and insuring against risks of asset failures.

The CBD is arguably the highest priority for exploration of demand management options for transport assets. The development of a CBD Master Plan in 2013 included a Traffic Study.

A number of new transport assets were identified as priorities under the plan, to be funded via the CBD Special Rate Variation. Whilst the provision of a lift and sails to increase use of the upper levels of the Castle Street multi-storey carpark is from one perspective an "asset-based" solution, from another it is a means of promoting better use of an existing asset, and thus a good example of demand management in action. Note that because the Castle Street carpark is classified as a building asset, it is included in the Buildings Asset Management Plan, despite it being one of Council's critical assets associated with transport.

A number of other non-asset based solutions were also identified in the parking strategy as well as ways to increase pedestrian and cycle transport. As noted in the table above, promoting more sustainable modes of transport is a critical demand management strategy.

4.3 Planning for Growth

As noted in the table above, the residential population of Coffs Harbour is projected to grow at around 1.6% per annum to almost 100,000 by the year 2030.

Council's Our Living City Settlement Strategy (2008) identifies where this increased population will be accommodated and such growth is then enabled by the Coffs Harbour Local Environmental Plan (2013) prepared in accordance with the Environmental Planning and Assessment (EP&A) Act, 1979.

4.3.1 Developer Contributions

Under section 94 of the EP&A Act, Council is able to levy contributions from developers of land for the construction of community assets that service the land provided that it has prepared and adopted a section 94 contributions plan that:

- Identifies the land benefitting from the new community assets required to be constructed to service that land
- Identifies the costs of providing these assets
- Calculates the contribution required from each property towards these assets.

Further information is provided in Council's Development Control Plans.

A list of all section 94 contributions plans is provided on Council's website.

In relation to transport assets impacting the City generally, the most critical section 94 contributions plan impacting transport services on a broad scale is the Coffs Harbour Road Network Contributions Plan. The plan will be revised to include a number of 'bottlenecks' on Hogbin Drive, the road carrying the highest traffic volume in the LGA other than the Pacific Highway. As the city grows, the augmentation of these locations will become more critical. It is unlikely that sufficient funding will be available from the contributions plans alone, and that Council will need to consider funding from another source as well as seeking grant funds where opportunities become available.

4.3.2 Pacific Highway

Whilst Council is not the road authority for the Pacific Highway (see section 2.4.1) in the longer term the road authority for the "old" sections will be handed over to Council, including the portion through the city (between Englands Road and Sapphire). According to current advice from RMS, the bypass will not commence until funding negotiations between State and Federal Governments are agreed.

Even beyond the construction of the bypass, the road will remain the most important transport link in the LGA and as such, Council has an advocacy role regarding improvements to the road, particularly upgrades to intersections with Council's own road network that are 'bottlenecks'.

Three actions in the Improvement Plan relevant to this issue are (ACTION 2) the continued advocacy for the commencement of the Coffs Harbour bypass and (ACTION 3) seeking a commitment from RMS for ongoing monitoring of peak hour traffic flows and consideration of implementation of peak hour clearways if required; and (ACTION 4) RMS to undertake traffic modelling of options such as provision of service roads and revised controls at critical intersections, with a view to formulating a program of works to improve traffic flows. This network simulation model should be updated and consultation undertaken on Pacific Highway traffic management and land-use options for the short, medium and long term.

5. Lifecycle Management Plan for Sealed Roads

As noted in section 2.3, the management of sealed road assets have been identified as a priority given that they represent almost three quarters of the total value of transport assets.

The lifecycles of the two key components of sealed roads (pavements and surfaces) are intrinsically linked. It is vitally important to recognise that the premature failure of road pavements (the largest value and longest lived component of sealed roads) is often related to the failure of road surfacing (the purpose of which, as well as providing a smooth surface, is to keep water out – the strength of many gravel pavements is far less wet than dry). Thus, an appropriate renewal program of sealed road surfaces can significantly extend the life of sealed road pavements.

Similarly, whilst maintenance and renewal programs for sealed roads are distinct operations, the way in which roads are maintained can significantly extend the useful life of the road pavement and thus delay the need for the significant costs involved in renewal. Put another way, a dollar invested in preventative maintenance can save many more by delaying the costs of renewal and achieving the full design life of the asset.

Managing the asset throughout all phases of the lifecycle – design, construction, operations, maintenance, renewal and disposal – is fundamental to minimising life cycle costs. Whilst these phases are considered separately in what follows, it is important to remember that these must be considered holistically in formulating an optimised lifecycle management plan.

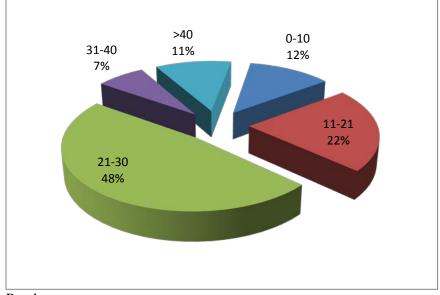
To aid with the preparation of this TAM Plan, an independent report from Moloney Asset Management Systems (the source of Council's condition assessment methodology) was commissioned. The strategies contained in this Plan align with those recommended by the Moloney assessment.

5.1 Background Data

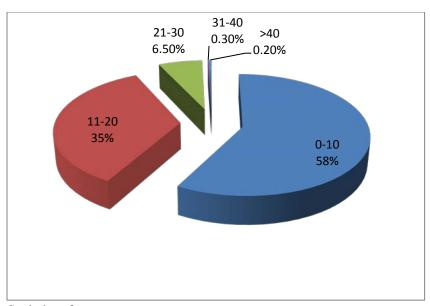
The scope of sealed road assets under Council's care and control was set out in section 2.4.

5.1.1 Age

The age of transport assets based on historical information is set out in the figure below.



Road pavements



Sealed surfaces

5.1.2 General Characteristics of the Sealed Road Network

Whilst roads classified as distributor and collector roads under Council's road hierarchy are generally built to relevant design standards, many local roads associated with development have been built to minimal standards in previous years in terms of pavement depths, road widths, drainage, etc.

As a consequence, in addition to the higher level of service expectations from residents (i.e. the desire for upgraded asset-related services), these roads present a future liability in terms of maintaining current levels of service. Strengthening of pavements by providing deeper gravel depths will be required. The addition of agents such as lime has limited benefits given that the underlying subgrade materials are poor, and cannot form part of the pavement.

A related problem is that local gravels of Argillite have often been utilised for road pavement materials. This breaks down over time, and many road pavements are deteriorating as a result. In this case, the addition of additives such as lime can strengthen the pavement.

One of the most important factors in the management of the sealed road network is the climate in Coffs Harbour. With a mean average rainfall of just over 1.7m per year, water ingress, which weakens the pavement and speeds up deterioration, is a key issue. It was well said that the three rules of road design are drainage, drainage and drainage.

5.1.3 Asset Capacity and Performance

The problems noted above with regards to lower design standards is an issue in terms of asset capacity and performance.

The current (inadequate) levels of funding for maintenance and renewal of the sealed road network is a fundamental barrier to optimising performance of assets in terms of ensuring assets reach (or exceed) their design life and thus minimising lifecycle costs.

Because maintenance programs are reactive rather than proactive, opportunities to improve performance (by extending the life of assets, the time to renewal) have not been realised.

Capacity issues associated with increasing demand due to population growth were discussed in section 4.3.

5.1.4 Asset Condition

The condition of sealed road pavements and surfacing is generally assessed every 2 to 3 years, with the most recent inspection being completed in 2011. The development of an asset condition inspection schedule is ACTION 3 in the Asset Management Strategy.

Unfortunately, surveys before 2011 did not separately rate the condition of pavements and surfaces, so it is impossible to compare "apples with apples" and so understand the deterioration over time.

The latest survey was delayed due to resourcing issues, but is due for completion in 2014. As discussed in section 5.1.6 deterioration of the network over the period between surveys will be assessed at this time, as per ACTION 5 of the Improvement Plan.

Certainly, more regular inspections of assets in poor condition are important to gauge deterioration (i.e drop in condition) and identify assets that should receive top priority for renewal. This process is further discussed in section 5.4.

Condition assessment methodology

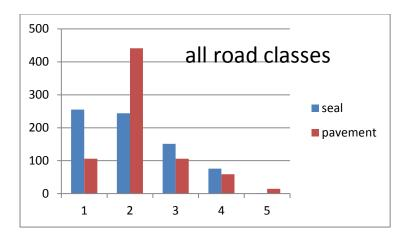
Council uses the Moloney condition assessment system, which rates pavements and surfacing on a scale of 1 to 10 (1 being good, 10 being poor). This is converted to the 1 to 5 scale utilised for the reporting of asset condition in Special Schedule 7 as follows:

Moloney	SS7
0 -> 1	1
2 -> 3	2
4 -> 5	3
6 -> 7	4
8 -> 10	5

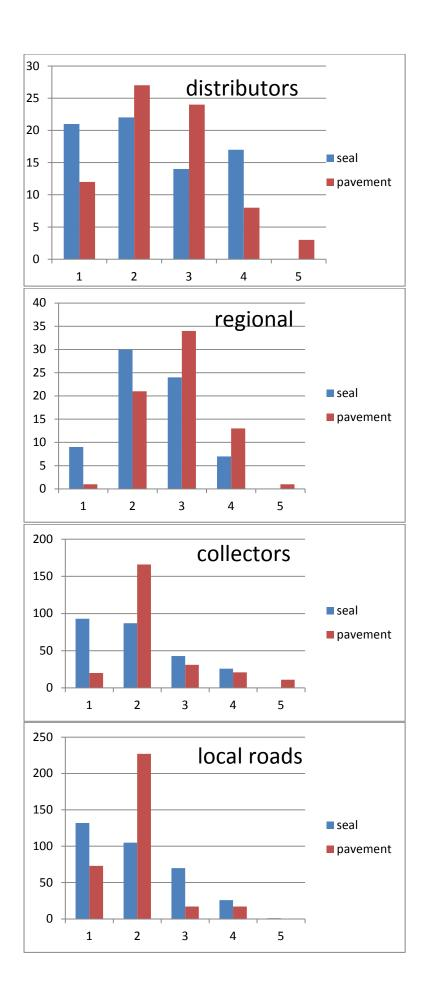
Current condition

The graphs below shows the latest results (from the 2011 survey) for sealed road pavements and surfaces for the network as a whole, and also based on road hierarchy.

The backlog of sealed road assets requiring renewal was calculated by determining the replacement value of roads in condition 4 and 5 as discussed in section 5.1.5.



The graphs below show condition of each road on the hierarchy



5.1.5 Asset Valuations and Other Calculations for Financial Reporting

Assumptions regarding valuation and useful life have a significant impact on the value of depreciation reported and also funds required / available for future work. Council utilises the IPWEA Valuation Guidelines for roads and bridges as a basis of these figures.

The table below sets out the replacement values for all asset components for sealed roads that was utilised for valuation purposes in the production of Council's annual financial statements for the year ending 30 June 2013.

Asset component	Units	Value / unit
Sealed pavements	m2	45
Bitumen surface	m2	4.5
Asphaltic concrete surface	m2	30
Concrete pavement (includes	m2	100
surface)		

As noted in section 8 (as part of the discussion regarding asset management practices), the unit rates for asset renewal utilised for valuation purposes will be reviewed each year based on actual costs of such work in works orders.

Depreciation of sealed road assets is calculated using the straight line method. It is important to distinguish between this (a financial issue) and the deterioration modelling (an asset management issue) discussed in section 5.1.6.

The useful life of an asset defines the number of years over which the expense of acquiring it needs to be spread e.g. if an asset lasts 40 years, then the depreciation expense in any one year will be one fortieth of the replacement value.

The table below defines the useful lives of all asset components of sealed roads that were utilised to determine the depreciation expenses in Council's annual financial statements for the year ended 30 June 2013.

Asset component	Useful life (years)
Sealed pavements	40
Bitumen surface	18
Asphaltic concrete surface	22
Concrete pavement (includes surface)	60

As noted in ACTION 5 in the Improvement Plan and further discussed in section 5.1.6, an analysis of deterioration over time will assist in a refinement of the useful life of assets.

Calculation of Backlog and Required Maintenance for Special Schedule 7

In the production of Special Schedule 7 (the condition of public works) in Council's annual financial statements, two figures are required to be determined in addition to valuation information above and the actual costs of asset movements (additions, disposals, depreciation, impairment) that are captured via the works order system (see section 8).

The first of these is the "estimated cost to bring up to a satisfactory condition / standard", often referred to as the "infrastructure renewal backlog". The note to the schedule nominates Council as the one who must deem what is satisfactory or not, and notes that this does not include any planned enhancements to the existing asset.

Given that no new information on the condition of sealed roads was available, the 2011 road condition survey remained valid. The figures reported for the year ended 30 June 2012 as to the cost to bring assets up to a satisfactory condition / standard were indexed by 5.6%, based on information from the IPWEA valuation guide for roads and bridges.

ACTION 14 of the Asset Management Strategy is to adopt a common methodology for the calculation of figures reported in Special Schedule 7.

It should be noted that as alternative maintenance and renewal strategies for sealed roads are formalised (noted as ACTION 6 in the Improvement Plan) it is expected that the calculation of this figure will be refined. For example, rather than calculating the estimated cost to bring up to satisfactory as the replacement value of all assets in condition 4 and 5, the cost to bring these roads up to a satisfactory standard may be the cost of heavy patching the failed sections rather than full pavement renewal.

The exploration of alternative maintenance and renewal strategies is discussed in further detail in section 5.4.

For the year ended 30 June 2013 the required annual maintenance expenditure was calculated by indexing the required annual maintenance expense reported for the year ended 30 June 2012 were indexed by 5.6%, based on information from the IPWEA valuation guide for roads and bridges.

With regards to the calculation of this figure the analysis of actual compliance with the draft maintenance response levels of service (ACTION 1 in the Improvement Plan) will include a consideration of a formal mechanism for defining the required maintenance. The required maintenance must be referenced against the level of service to be provided.

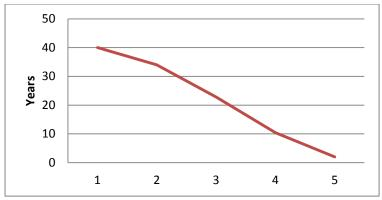
Given that Council cannot achieve the draft maintenance levels of service at all times (e.g. during periods of wet weather), the calculation will have to consider the risk level (i.e. the calculation of the priority for the repair of a maintenance defect) that is deemed serious enough to be "required" to be repaired. The cost of repairing all defects down to this risk prioritisation level will then be the figure reported as the required annual maintenance expense.

5.1.6 Deterioration Modelling

As noted in section 5.1.5, the modelling of depreciation (for financial purposes) is distinct from the modelling of deterioration (for asset management purposes).

The fundamental difference is that while depreciation is a straight line (a loss of an equal portion of the total value of the asset each year), deterioration (the movement of an asset through various levels of condition – from excellent to good to average to poor to very poor, using the terminology of Special Schedule 7) is not. Even though it is close to a straight line, the principle of reviewing deterioration over time will be important in considering revision of useful lives, etc.

Moloney Asset Management Systems offer a deterioration model in addition to their condition assessment system (described in section 5.1.4). This is described in the table and chart below.



Remaining life (years) based on condition

Condition	1	2	3	4	5	Total
% of life in condition	15	28	31	21	5	100
Years in condition	6	11.2	12.4	8.4	2	40

ACTION 5 in the Improvement Plan is to review the actual percentage movement in assets between the 2011 and 2014 surveys against that predicted by the model with a view to refining the model. It should be noted that other factors – such as the relatively dry weather experienced at times over this period, lower than the average median rainfall for Coffs Harbour – must also be considered.

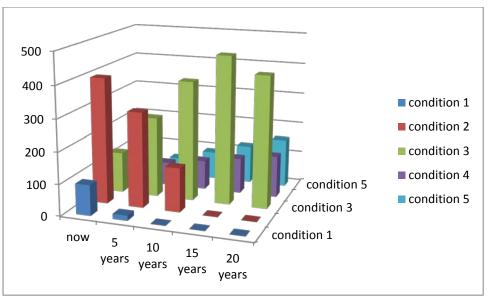
As noted in section 5.1.4, condition surveys prior to 2011 unfortunately rated pavements and surfaces together, so it is impossible to calibrate the actual deterioration over time. This makes the review of the 2014 data against 2011 more important.

Over time, as actual deterioration of assets is reconciled against predictions from the model, forecast of future condition will improve.

Based on the model as it stands and the current condition data, future asset condition has been modelled over time. This is presented in the table and chart below.

condition	km NOW	km 5 yrs	km 10 yrs	km 15 yrs	km 20 yrs
1	97	16	0	0	0
2	398	301	140	0	0
3	130	255	381	468	416
4	55	75	94	114	133
5	24	57	90	122	155
total	704	704	704	704	704

Based on 2011 condition survey and current deterioration model



Deterioration of condition over time (km of road in each condition)

Note that these figures represent the future condition of the sealed road network <u>before</u> any capital renewal programs. Given that Council's historical funding levels are not sustainable, and that within the next few years all available funds will need to be spent on maintenance and resealing (as discussed in section 5.1.7), this presents a reasonable forecast of future condition without the funds generated from the proposed Special Rate Variation discussed in the Resourcing Strategy.

As can be seen, the model predicts that the length of sealed roads in condition 4 (poor) and 5 (very poor) will increase from around 77km now (i.e. the current infrastructure renewal backlog), to 184km in 10 years and 288km in 20 years.

Clearly, delaying the difficult decision of increasing funding for the renewal of sealed roads will only increase the size of the problem. The community will not only face the costs of renewing the current backlog, but the additional roads that deteriorate into poor or very poor condition over the intervening period. At the same time, the cost of maintaining these roads will increase (as discussed in section 5.1.7).

5.1.7 Modelling pavement maintenance costs relative to asset condition

The following table describes the methodology used to estimate the costs of maintaining sealed roads of varying condition. This was based on information from Moloney and local experience.

The analysis of actual expenditure and maintenance accomplishment from Reflect (ACTION 1 of the Improvement Plan), the maintenance management system described in section 8, will enable the accuracy of the apportionment of maintenance costs for each condition level to be improved.

The actual costs of maintenance will be influenced significantly by the draft maintenance response levels of service (ACTION 1, discussed in section 3.3.2) and so will need to be reviewed following any changes to these LoS standards, and in an ongoing way as part of the reporting from the service provider (CityWorks) to the Infrastructure Program branch.

It should also be noted that the model is simplistic in that road hierarchy is not factored in, even though maintenance effort for an asset of equivalent condition is higher (i.e. due to a higher risk priority being allocated to the defect) for a road further up in the hierarchy.

Determination of Sealed Paver	ment Maint	Costs per l	ĸm.			
Current Annual Expenditure or	Sealed Pa	avement Ma	aintenance		\$1,33	30,000
Condition	1	2	3	4	5	Total
Length of Road (km) Year 0	95	403	127	55	21	701
% Apportionment of Maint.	0	5	15	35	45	100
ProRata km (km x % Maint)	0	2017	1899	1939	927	6782
\$ Per Prorata Unit		•	\$19	6.11		
Maint \$ Factored Up	\$0	\$395,541	\$372,330	\$380,263	\$181,867	\$1,330,000
Average Maint \$/km	\$0	\$981	\$2,942	\$6,864	\$8,825	\$1,897

Figure 3 – Determination of Sealed Maintenance Costs per Km

Based on these figures, the funding required to maintain current levels of service is as follows:

Forecasting Sealed Pavement	Maintenan	ce Costs				
Condition	1	2	3	4	5	Total
Length of Road (km) Year 0	95	403	127	55	21	701
Length of Road (km) Year 5	16	303	255	74	53	701
Length of Road (km) Year 10	0	141	383	92	86	701
Average Maint \$/km	\$0	\$981	\$2,942	\$6,864	\$8,825	
Check Maint \$ Now	\$0	\$395,541	\$372,330	\$380,263	\$181,867	\$1,330,000
Estimated Maint \$ at Year 5	\$0	\$297,320	\$750,054	\$504,943	\$469,741	\$2,022,058
Estimated Maint \$ at Year 10	\$0	\$137,830	\$1,125,223	\$633,793	\$757,567	\$2,654,412

Figure 4 – Forecast Sealed Pavement Maintenance Funding Requirements

The figure below sets out the growth in maintenance costs over time <u>under the scenario where funding</u> for renewals does not increase, i.e. where condition deteriorates over time.

The actual funding required to maintain service levels will be influenced significantly by those service levels and also any deterioration in asset condition.

The need for additional preventative maintenance for pavements is discussed in section 5.3 and has been factored into required increases to achieve a sustainable asset-based service provision at current service levels and minimum life cycle costs.

5.2 Risk Management Plan

Council has adopted a Corporate Risk Management Framework which establishes a methodology for the identification of hazards, assessment and management of risks.

Many risks associated with the sealed road network are managed by effective maintenance, as described in section 5.3.

The CityWorks Project Management System (refer section 8 for details) includes the identification, assessment and management of risks associated with operations.

Risks to sealed road assets in addition to these are set out in the following table.

Hazard	Risk	Assessment	Controls
Unauthorised	Safety issue creates public	M	Inspections of network to
works undertaken	liability risk e.g. unprotected		identify and rectify defects.
on the roadway	excavation, trip hazard, blocking		Approval mechanisms for
	of traffic lanes		works on roadway (road
			opening permits).
Overloaded	Causes significant pavement	L	Deterrents such as road
vehicles	damage		regulations are in place

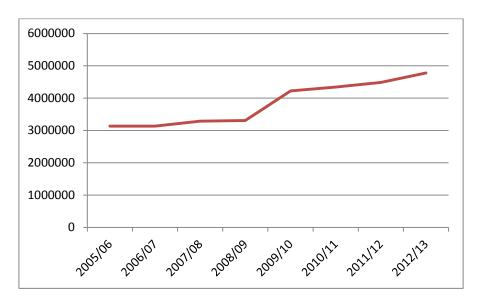
5.3 Routine Operations and Maintenance Management Plan

The objectives of routine operations and maintenance are to:

- Ensure the asset delivers the established level of service
- Avoid premature failure of the asset by undertaking timely maintenance, thereby delaying the cost of asset renewal and minimising life cycle costs of providing the asset.

5.3.1 Historical funding for sealed road maintenance

The table below sets out the value of maintenance work undertaken on sealed roads over the past eight years.



It is difficult to draw conclusions from the graph. Maintenance expenditure is often related to budgets rather than service levels. Budget increases were restricted between 2009/10 and 2011/12. Interestingly, the number of Customer Requests increased over this time (as set out in section 3.1.1). Customer requests are the best gauge of the historical acceptability of service levels.

The challenge in calculating the required annual maintenance expenditure (as reported in Special Schedule 7) was noted in section 5.1.5, as was the plan to establish a methodology for doing so following analysis of compliance with current draft Maintenance Response Levels of Service.

A factor in the significant jump in 2009/10 was the wet weather and grant funding associated with four natural disaster-declared flood events.

The jump in 2012/13 reflects an increased focus on maintenance over renewal. On 25 October 2012, Council considered a report recommending a shift away from full road reconstructions and towards more major maintenance (e.g. heavy patching) work and bitumen sealing to extend the life of the existing assets. This is discussed further in section 5.3.5 below.

As discussed in section 8, analysis of reporting of maintenance accomplished over time will be a key element of the program management function.

5.3.2 Routine Operations Strategy

Routine operations are undertaken to deliver an established level of service, but do not affect the life of the asset. This includes such activities as street sweeping and roadside mowing.

Whilst defects requiring rectification via these activities may require an urgent response (e.g. a major spill of material on a road needs to be swept up because it presents a significant risk), generally such defects are rectified on a cyclical basis as part of a defined "run".

5.3.3 Responsive Maintenance Strategy

The majority of maintenance activities are undertaken in response to the identification of a defect in the asset. The repair of such defects is prioritised in accordance with the draft Maintenance Response Levels of Service and also having regard for Council's available funds.

Defect Identification

Defects are identified via two main channels:

- customer requests
- programmed inspection of assets specifically to identify defects (the repair may be undertaken at that time in the case of pothole patching on regular "runs")

Customer Requests

Customer requests (CRs) are an important source of information for Council about maintenance defects that develop in between programmed inspections.

CRs received by way of phone calls, letters, emails and counter enquiries. During business hours this is generally undertaken by staff in the CityWorks operational area. After hours, phone calls are received by Council's after hours contact centre, and urgent requests referred to on call staff (Operational Coordinators participate in an on call roster).

Details of the request including the location, name of the person reporting it, etc. are recorded in Council's Electronic Content Management (ECM) system (see section 8).

Prioritisation of the repair of defects is discussed below. Note that defects identified through Customer Requests are generally prioritised in the same manner as those identified via asset maintenance inspections. Where appropriate, the customer is informed of the action taken.

Asset Maintenance Inspections

Assets are inspected in accordance with the schedules set out in the TAM Plan Summary, subject to resourcing. Higher use / more critical assets (i.e. roads higher in the hierarchy) are inspected more regularly.

Defects are recorded in the *Reflect* maintenance management system (refer section 8). Defects requiring immediate repair are also referred to maintenance staff directly.

Inspectors identify and record a defect that, because of its severity and/or extent, meets the minimum recording levels set out in the draft Maintenance Response Levels of Service.

The defect is recorded by selecting the most appropriate description from options in 'drop down' menus on a mobile computer. The location of the defect is recorded automatically via a Geographical Positioning System. The relevant asset is recorded automatically via a link to the Geographical Information System containing locations of the relevant asset. The system is discussed further in section 8.

Prioritisation of Defect Repair

Council has developed a risk-based tool to prioritise the repair of defects. This is based on the Best Practice Manual – Road Network Risk Management developed by Statewide Mutual (the insurer for most NSW Councils) and utilised by the majority of NSW Councils as a means of discharging duty of care and satisfying the requirements of the Civil Liabilities (Personal Responsibility) Act, 2002.

Defects identified via a Customer Request or Asset Maintenance Inspection are assigned a Maintenance Defect Risk Score (out of 100) as a means of prioritising the repair and incorporating higher risk defects into works programs, considering the resources available to repair them. High risk defects get a high score, and low risk defects a low score.

The Maintenance Defect Risk Score is derived from a combination of a number of factors impacting the risk.

Severity Score: a score out of 10 which is a reflection of the severity of the defect and it's potential to cause harm. A weighting of 40% is applied to the severity score.

Location Score: a score out of 10 which is a reflection of the relative importance and usage of the asset of where the defect is located. A weighting of 40% is applied to the Location Score.

Position Score: a score out of 10 which is a reflection of the relative importance of the position of the defect within the asset. A weighting of 20% is applied to the Position Score.

The Risk Score of a particular defect is then calculated according to the following formula:

Risk		Location	,,	Location		Severity	,	Severity		Position	,	Position
Score	=	Score	Х	Weighting	+	Score	Х	Weighting	+	Score	Х	Weighting

Council has historically undertaken only very minimal work to repair of significant defects on unmade roads. Examples include repairing a bridge that is in danger of failure and gravelling a particularly steep and slippery section of road.

In the review of the draft Maintenance Response Levels of Service (ACTION 1 in the Improvement Plan), consideration will be given to adding a location score for unmade roads. Given the low importance and usage of such roads, it is expected that only defects with a very high severity score will be identified as priorities for repair.

Response Times

The draft Maintenance Response Levels of Service establish the target response times for the repair of defects. Times vary in recognition of the risk from immediate action (for defects presenting a high risk to users of the asset) to several years (for defects presenting a low risk).

It is important to note that response times are dependent upon resources available. Without urgent priorities requiring maintenance resources to be devoted elsewhere, it should be expected that the target response times will be met, however in periods of extended wet weather where sealed road assets deteriorate rapidly and maintenance resources are devoted to emergency response, the achievement of these target response times is clearly not possible.

As noted in section 3.3.2, the draft Maintenance Response Levels of Service are to be addressed as ACTION 1 in the Improvement Plan.

5.3.4 Emergency Response

On occasion, Council is required to respond to emergency situations such as flooding, wind storms, landslips, oil spills, traffic accidents etc.

CityWorks large workforce not only in maintenance of sealed roads, but also operations, maintenance and construction of a wide variety of other assets means that Council has a significant capacity to respond to emergencies.

Emergency response works are undertaken with the necessary resources required, without consideration to other planned works for those resources.

5.3.5 Preventative Maintenance

Preventative maintenance specifically in terms of maintenance of sealed roads is focused on to proactive inspections to identify and rectify a defect before it grows larger, and crack sealing of Asphalt surfacing to prevent water ingress.

The key "preventative" technique for sealed roads is resealing as per section 5.4.3.

Actions 9 and 12 of the Asset Management Strategy are relevant in this regard. These relate to the restructure of the general ledger and Capitalisation Policy, each of which will influence classification of works into either maintenance or capital (renewal / rehabilitation).

5.4 Renewal Management Plan

5.4.1 Target Level of Service

As noted in section 3.3.3, the renewal of road pavements has a direct impact on levels of service and this TAM Plan has been developed on the basis of maintaining current condition across the sealed road network.

This means that the number of kilometres in condition 1, 2, 3, 4 and 5 (as reported in section 5.1.4) should remain consistent (as a minimum), but the worst of these would be identified and renewed, with other roads deteriorating to condition 4 and 5 over time.

5.4.2 Prioritisation, Scope and Estimation of Work

A capital works program has been developed (presented in the Appendices) by identifying assets in condition 4 and 5 from the asset register, considering the usage and importance of the road (i.e. the position on the hierarchy set out in section 2.4.2) and evaluating these in the field to verify the accuracy of the information.

In addition to the renewal of pavements and surfacing, such inspections will often identify the need to undertake renewal of associated assets, particularly kerb and gutter but potentially some stormwater drainage pipes as well. As noted in section 6, failed kerb and gutter assets often create pavement and surface failures because water ponds rather than draining away.

Preliminary estimates for such work are based on a unit rate (i.e. \$ per square metre) based on the valuation of such assets in AssetMaster, which are then refined on a site-specific basis as part of the works order process discussed in section 8.

5.4.3 Strategy

The Report to Council's 25 October 2012 meeting noted earlier under section 5.3.5, as well as increasing the focus on maintenance, also focused Council's funding on work to extend the life of existing assets rather than renewal (building new assets) and an enhanced resurfacing program.

In summary, around \$1M per year was reallocated to increased maintenance, heavy patching and resealing.

Timely resurfacing of sealed roads is perhaps the "pivotal moment" for this asset category in terms of minimising life cycle costs.

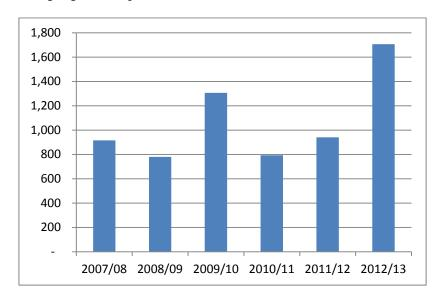
Bitumen and asphalt surfaces act to prevent water ingress into road pavements. This is critical because the wet strength of many gravels (such as those used to construct roads in the local government area – refer section 5.1.2) is far less than the dry strength (think about dry mud versus wet mud).

Bitumen and asphalt surfaces need to be renewed because the bituminous components oxidise over time, making the surface brittle, subject to cracking, which then permits water ingress.

When the figures in section 5.1.5 are considered, and when it is borne in mind that timely resurfacing of a road pavement (currently the useful life is taken to be 18 years, however this is being re-evaluated with a view to increasing the frequency of resealing) will ensure it reaches its design life (40 years) and that the cost of surfacing is far less than pavement rehabilitation / renewal, it is clearly a good investment.

Council often receives queries about "why are they sealing my road – there is nothing wrong with it!", however this is the reason.

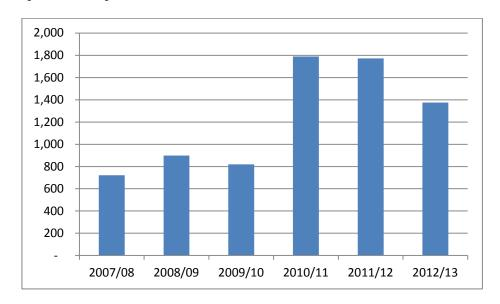
Historical information on resurfacing expenditure is presented in the chart below. It should be noted that the expenditure in this and the pavement renewals is inter-related, with funds transferring between the two, depending on priorities. Prior to 2010/11, significant grant funds were focused on replacing timber bridges given the priorities in this area.



As alternative maintenance and renewal strategies are formulated for sealed roads, the inability to seal those roads requiring a reseal but with pavement in poor condition needs to be considered. Often, this will mean that rehabilitation or renewal of the pavement must occur before resealing.

5.4.4 Renewal of pavements

Historical expenditure on pavement renewal is shown in the chart below.



Proposed capital works (with the aim of maintaining current asset condition across the network) are set out in the Appendices.

A large proportion of the additional \$2M in road renewal expenditure arising from the Special Rate Variation will be focused on renewal of pavements, because this has had to be left (based on the limited funds) to ensure that adequate maintenance was carried out (to maintain service levels and keep roads safe) and to increase resealing programs (to keep water out of pavements).

Over time, a key focus area for the Roads Program Engineer will be on the optimisation of such programs using a variety of treatments to extend the useful life of existing assets in preference to building new ones. ACTION 6 in the Improvement Plan is the review of Maintenance and Renewal Strategies for Sealed Roads.

5.5 Creation / acquisition / upgrade Plan

Council acquires new transport assets primarily from development.

Forecast acquisitions from development are set out in the table below.

An analysis of acquisitions from previous years will be provided in future updates of this TAM Plan.

\$,000	2013/14	2014/15	2015/16	2016/17	2017/18	2018/19	2019/20	2020/21	2021/22	2022/23	Total
Old Easements & Road Matters	5	5	5	5	6	6	6	6	6	6	56
Dust Sealing			186	191	197	203	209	215	222	228	1651
Corindi Roads Upgrades	163										163
Newmans Road Highway Intersection			800								800
Moonee Collector Road	160	165	180	170	165	160	160	160	160	160	1640
West Korora Road Upgrade		550									550
Park Beach Traffic Calming	57										57
West Coffs Collector Roads	250	500				500					1250
N Boambee Valley Collector Roads	250			500			500				1250
N Bonville Valley Collector Roads		250									250
Hearnes Lake Collector Roads	350			450							800
South Coffs Collector Roads			250								250
Hogbin Drive intersections		300			300						600
Local roads from subdivisions	1400	1442	1485	1530	1576	1623	1672	1722	1773	1827	16049
Footpaths Construction	200	206	212	219	225	232	239	246	254	261	2294
Cycleways Construction	500	515	530	546	563	580	597	615	633	652	5732
Bus Shelter Construction	11	11	12	12	12	13	13	13	14	14	125
Woolgoolga Car Parking Construction		300				50					350
Jetty Area Car parking Construction			200			250					450
Roads Survey/Acquisition	30	31	32	33	34	35	36	37	38	39	346
Roads & Traffic Signs - New	21	22	22	23	24	24	25	26	27	27	241
Traffic Facilities - Council Roads	16	16	17	17	18	19	19	20	20	21	182
Traffic Safety Improvements	21	22	22	23	24	24	25	26	27	27	241
Traffic Infrastructure Improvements	21	22	22	23	24	24	25	26	27	27	241
Total Foregot acquisitions Transport Accets	3455	4357	3976	3742	3167	3743	3526	3111	3200	3291	35568

Forecast acquisitions – Transport Assets

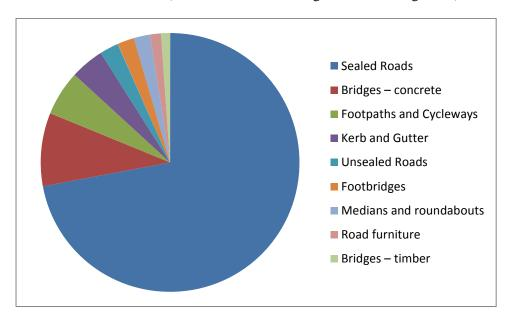
5.6 Disposal plan

Generally, old road assets are disposed of when they are renewed. The assets disposed of are identified as part of the Works Order process involving renewal of assets as per section 8.

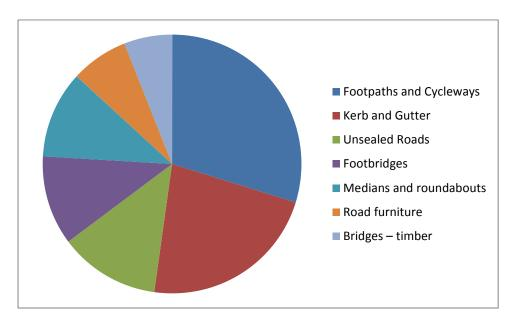
6. Lifecycle Management Plan for Other Transport Assets

6.1 Scope

The replacement value of other transport assets is very small in comparison to sealed road assets as shown in the chart below (the order has been arranged in descending value).



When sealed roads (lifecycle management plan considered in section 5) and the next largest asset class, concrete bridges are eliminated (these assets have a useful life of 100 years) the remaining value of assets is as follows.



Whilst significant, the same degree of rigour has not yet been applied to developing lifecycle management plans for these asset categories in view of limited resources to do so. Together, these other transport assets represent \$117M or 19% of the total value of transport assets. The broad principles of lifecycle management for these asset categories are set out in section 6.3.

6.2 Identification and prioritisation of defects

Inspections carried out as part of road maintenance defect inspections (refer section 5.3.3) cover most other transport assets apart from bridges and footpaths, each of which are inspected in specific programs.

Assets requiring renewal are also identified during specific inspections to determine asset condition as opposed to maintenance defects. Note that action 3 of the Asset Management Strategy involves development of a 5 year asset inspection program.

Often, as noted in section 5.4 above, kerb and gutter defects are rectified as part of renewal works on sealed road pavements.

6.3 Lifecycle Management for other Transport Assets

The key principles of lifecycle management for each asset class to minimise costs and meet current service levels are discussed below.

Concrete bridges

Critical to achieving design life for those assets within the tidal zone is cathodic protection. This is installed on all such bridges, and includes a periodic testing to ensure this is still working.

Otherwise, maintenance involves clearing of scuppers (drain holes) and accumulated flood debris as required.

Footpaths and Cycleways

Responsive maintenance required is generally grinding of trip hazards, and clearing of vegetation on high-use cycleways.

Kerb and Gutter

Street sweeping operations (5.3.1) clean debris to reduce litter flowing to the environment after rain, but otherwise little maintenance is required. Council is increasingly installing subsoil drainage as a means of draining water from beneath kerb and/or in the adjacent pavement to prevent failure from wetting up of pavements. Garbage trucks are the biggest source of kerb failure, as these regularly drive on the edge of pavements. Also, buses do similar damage.

Unsealed Roads

Council undertakes regular grading programs to re-establish effective drainage on unsealed roads. This is important to shed water from the gravel surface (thus avoiding faster erosion of the gravel pavement) and restore acceptable ride quality to the road surface. Drainage maintenance (table drains) and restoration of guideposts are usually undertaken in conjunction with this work.

Footbridges (including boardwalks)

Footbridges are maintained similar to trafficable bridges, depending on the material of construction. Work includes securing timber planks, cleaning scuppers, debris, etc.

Medians and Roundabouts

Medians and roundabouts constructed as per sealed pavements were included in section 5. Other material types are maintained to respond to defects as required.

Road furniture

Council has an extensive number of road signs and street furniture. A large proportion of signs (around 527) and around 200m of guardrail is identified as being in need of renewal as of 2011.

Timber Bridges

Timber bridges are often a vital link for rural areas with one way in and one way out of a valley. A Special Rate Variation specifically for timber bridges was commenced in 2008which has enabled Council to replace several timber bridges each year with concrete.

Maintenance works include repairing loose planks and clearing flood debris. Often, individual members are replaced rather than the entire structure.

8. Asset Management Practices

Asset Tasks and Duties

The Asset Tasks and Duties Procedure describes the key processes associated with Asset Management generally.

Service Level Agreement

A Service Level Agreement has been prepared setting out the roles, responsibilities and key processes between branches in the City Infrastructure Services division.

Monthly Reporting

Monthly reporting systems for reporting of maintenance accomplishment and cost are to be developed for reporting from the Service Provider (CityWorks) to the Infrastructure Program Management Branch. ACTION 7 in the Improvement Plan.

These reports will be reviewed by the Roads Program Engineer, who is responsible for reporting on progress in the implementation of Council's Delivery Program regarding transport assets to Council as part of normal corporate (six monthly) reporting processes.

Standards

Council has adopted AusSpec specification and documentation (as amended) as the standard to which it constructs and maintains its civil infrastructure, including infrastructure acquired through a development process.

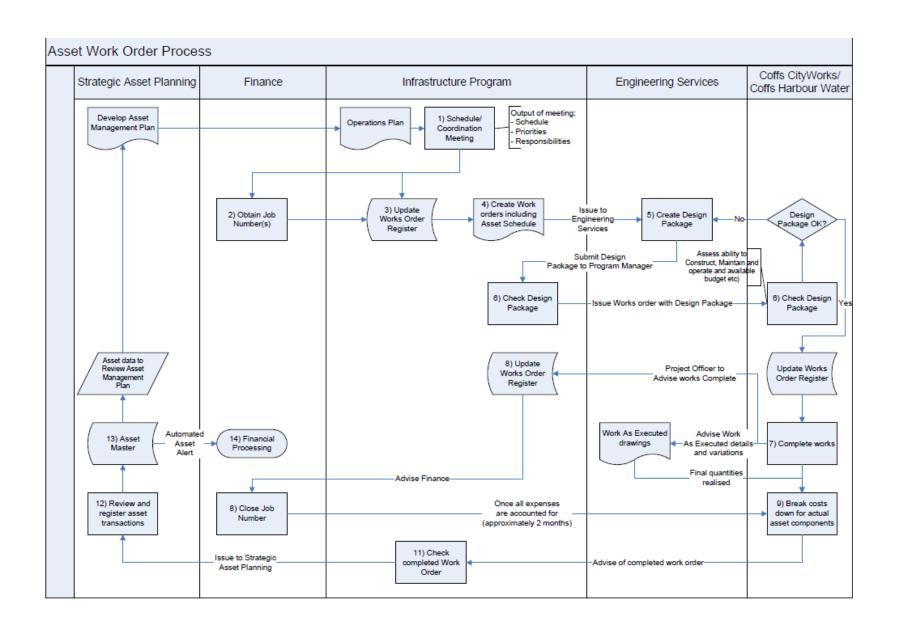
Where the AusSpec documentation does not address a relevant work activity, industry practice as well as the Australian Standards form the basis of the standard for that activity.

Works Orders

The attached flowchart details the Works Order process utilised for capital works. This process ensures:

- Works are accurately scoped and estimated prior to commencement
- Details of asset creation (asset category, quantities and cost) is collected to enable updating of Council's asset register
- Details of each asset disposed of (by asset ID) is recorded.

Current status of works orders is an agenda item at Asset Accounting Team Meetings.



9. Improvement Plan

The improvement actions identified throughout the Plan are summarised in the table below.

Action	Section	Details	Who	When
1	3.3.2	Review capacity to achieve draft Maintenance	Roads	September
	5.1.7	Response Levels of Service (for adoption by	Program	2014
	5.3.3	Council in updated TAM Plan), including the costs	Engineer	
		of maintaining assets of varying condition and add		
		a location score for unmade roads		
2	4.3.2	Continued advocacy for the commencement of the	Council	Ongoing
		Coffs Harbour bypass		
3	4.3.2	Seek a commitment from RMS for ongoing	Executive	May 2014
		monitoring of peak hour traffic flows and	Manager	
		consideration of implementation of peak hour	Engineering	
		clearways if required	Services	
4	4.3.2	Seek RMS commitment to undertake traffic	Executive	May 2014
		modelling of options such as provision of service	Manager	
		roads and revised controls at critical intersections,	Engineering	
		with a view to formulating a program of works to	Services	
		improve traffic flows. This network simulation		
		model should be updated and consultation		
		undertaken on Pacific Highway traffic		
		management and land-use options for the short,		
		medium and long term.		
5	5.1.4	Compare deterioration of road assets from 2011	Manager	February
	5.1.6	and 2014 road condition surveys and compare	Strategic	2015
		against deterioration model	Asset	
			Planning	
6	5.1.5	Review of maintenance and renewal strategies for	Roads	August
	5.4.4	sealed roads	Program	2014
			Engineer	
7	8	Development of monthly reports on	Roads	May 2014
		accomplishment, cost and compliance with levels	Program	
		of service for transport assets	Engineer	

As this TAM Plan is reviewed and improved, formal performance measures will be developed.

Appendices

- Proposed Capital Works Program Roads
 Proposed Capital Works Program Other Transport Assets

Appendix 1 - Proposed Capital Works Program - Roads

10 year road renewal program

Road or Street Name	District Location	Estimated Rehab. Cost (\$)	Program Year
BONVILLE ST: From: RALEIGH ST To: CURACOA ST	COFFS HARBOUR	32,190	2014-15
MULLAWAY : From : SH 10 To : ARRAWARRA RD	NTH BEACHES	192,700	2014-15
JORDAN : From : CAMPERDOWN ST To : BOAT RAMP ENT	COFFS HARBOUR	198,660	2014-15
JORDAN : From : 556M To : END	COFFS HARBOUR	188,000	2014-15
BORONIA: From: PARK To: END	SAWTELL	66,000	2014-15
NEWMAN ST: From : BULTITUDE ST To : END OF NEWMAN ST	WOOLGOOLGA	25,750	2014-15
MARKET : From : NIGHTINGALE ST To : QUEEN ST	WOOLGOOLGA	198,380	2014-15
BEACH : From : HEADLAND RD To : LAKESIDE DR	SAPPHIRE	104,160	2014-15
BEACH : From : LAKESIDE DR To : END	SAPPHIRE	42,900	2014-15
HIBISCUS : From : LAKESIDE DR To : END	SAPPHIRE	38,540	2014-15
POINCIANNA: From: LAKESIDE DR To: END	SAPPHIRE	36,900	2014-15
LAKESIDE : From : POINCIANNA AVE To : END	SAPPHIRE	66,010	2014-15
FITZGERALD : From : 86M To : END	COFFS HARBOUR	82,875	2014-15
ELEVENTH: From: ELIZABETH ST To: FIRST AVE	SAWTELL	60,480	2014-15
HARRISON : From : KEN PL To : BAYLDON RD	SAWTELL	83,790	2014-15
HARRISON : From : MEDIUM To : KEN PL	SAWTELL	55,860	2014-15
HARRISON : From : LYONS RD To : MEDIUM	SAWTELL	61,200	2014-15
TOTAL FOR 2014-15		1,534,395	2017 10
BOULTWOOD ST : From : OCEAN PDE To : HOGBIN DR NTH	COFFS HARBOUR	115.607	2015-16
PIPECLAY: From: MACDOUGALL ST To: END	CORINDI	80,943	2015-16
ELSWICK : From : ISLES DR To : END	CORINDI COFFS HARBOUR	99,900	2015-16
GUNDAGAI: From: HIGH ST To: END KORORA SCHOOL: From: JAMES SMALL DR TO: SCOUR	COFFS HARBOUR	54,508	2015-16
VALVE	KORORA	48,328	2015-16
KORORA SCHOOL: From: SCOUR VALVE To: HIGHWAY JAMES SMALL: FROM: KORORA SCHOOL DR TO: START	KORORA	152,363	2015-16
CONCRETE E	KORORA	103,453	2015-16
JAMES SMALL : From : START CONCRETE F/P To : END KERB	KORORA	84,831	2015-16
JAMES SMALL : From : NORMAN HILL DR To : PLANTAIN RD	KORORA	91,928	2015-16
HARBOUR : From : SALAMANDER ST To : HARDACRE ST	COFFS HARBOUR	82,977	2015-16
HARBOUR : From : HOGBIN DR To : DIBBS ST	COFFS HARBOUR	319,218	2015-16
MULLAWAY: From: RAINBOW AVE EAST TO: THE	NTH BEACHES	47,390	2015-16
MULLAWAY : From : ARRAWARRA RD To : DARKUM RD	NTH BEACHES	229,422	2015-16
EMERALD HEIGHTS: From: ANSELMO CL To: STEFAN CL	EMERALD BEACH	95,852	2015-16
WATERLOO : From : NIGHTINGALE ST To : QUEEN ST	WOOLGOOLGA	77,466	2015-16
AUBREY: From: END DIVIDED RD To: THOMPSONS RD	COFFS HARBOUR	279,182	2015-16
CHARLOTTE: From: END A/C To: END	COFFS HARBOUR	23,031	2015-16
GROSS MICHEL: From: NORMAN HILL DR To: END	KORORA	22,413	2015-16
HEADLAND : From : BEACH RD To : ELOURA DR	SAPPHIRE	67,980	2015-16
HURLEY: From: RAY MCCARTHY DR To: END	COFFS HARBOUR	55,744	2015-16
RAY MCCARTHY: From: HURLEY DR NTH To: HURLEY DR STH	COFFS HARBOUR	207,339	2015-16
TOTAL FOR 2015-16		2,339,872	
GORDON: From: VERNON ST To: COFF ST	COFFS HARBOUR	269,575	2016-17
RIVER : From : BEACH ST To : GORDON ST	WOOLGOOLGA	90,898	2016-17
TURON : From : BULTITUDE ST (STH) To : KIM CL	WOOLGOOLGA	270,911	2016-17
WINGARA : From : FRASER DVE To : FRASER DVE (NTH)	COFFS HARBOUR	129,356	2016-17
WINGARA: From: O'KEEFE DVE TO: COOK DVE	COFFS HARBOUR	98,833	2016-17
OCEAN : From : PRINCE ST To : BOULTWOOD ST	COFFS HARBOUR	99,104	2016-17
WOODHOUSE: From: RUSHTON AVE To: END DIVIDED ROAD WOOLGOOLGA CREEK: From: 1095 To: 1497	MOONEE	14,587	2016-17
	WOOLGOOLGA	179,122	2016-17
COMBINE : From : ELIZABETH ST To : GARDINER AVE	COFFS HARBOUR	58,997	2016-17
COMBINE : From : GRAFTON ST To : ELIZABETH ST	COFFS HARBOUR	30,565	2016-17
MATHIE: From: CORNISH ST To: START PAVERS	COFFS HARBOUR	23,616	2016-17
ROBERT GARRETT : From : REID DR To : LOUDEN CL	COFFS HARBOUR	223,627	2016-17
CORNISH: From: END PAVERS To: REID DR	COFFS HARBOUR	74,857	2016-17
CORNISH: From: START PAVERS To: END PAVERS NO1	COFFS HARBOUR	5,347	2016-17
	COFFS HARBOUR	14,258	2016-17
CORNISH: From: START PAVERS To: END PAVERS NO5	IOOFFO LIABBOLIB	4,350	2016-17
CORNISH: From: START PAVERS To: END PAVERS NO5 REID: From: START PAVERS To: END PAVERS	COFFS HARBOUR		
	COFFS HARBOUR COFFS HARBOUR	5,347	2016-17
REID : From : START PAVERS To : END PAVERS		5,347 63,803	2016-17 2016-17
REID: From: START PAVERS To: END PAVERS CORNISH: From: START PAVERS To: END PAVERS NO7 REID: From: THOMPSONS RD To: ROBERT GARRETT ST BULTITUDE: From: BEACH ST To: TURON PDE	COFFS HARBOUR		
REID: From: START PAVERS To: END PAVERS CORNISH: From: START PAVERS To: END PAVERS NO7 REID: From: THOMPSONS RD To: ROBERT GARRETT ST BULTITUDE: From: BEACH ST To: TURON PDE SAFETT BEACH: FROM: SCHOPIELD DR TO: SCHOPIELD DR	COFFS HARBOUR COFFS HARBOUR	63,803	2016-17
REID: From: START PAVERS To: END PAVERS CORNISH: From: START PAVERS To: END PAVERS NO7 REID: From: THOMPSONS RD To: ROBERT GARRETT ST BULTITUDE: From: BEACH ST To: TURON PDE SAFETT BEACH: FROM: SCHOPFIELD DR TO: SCHOPFIELD DR (FOWSETT: From: CHRISTMAS BELLS RD TO: START DUST	COFFS HARBOUR COFFS HARBOUR WOOLGOOLGA	63,803 89,710	2016-17 2016-17
REID: From: START PAVERS To: END PAVERS CORNISH: From: START PAVERS To: END PAVERS NO7 REID: From: THOMPSONS RD To: ROBERT GARRETT ST BULTITUDE: From: BEACH ST To: TURON PDE SAFETT BEACH: FROM: SCHOPIELD DR TO: SCHOPIELD DR	COFFS HARBOUR COFFS HARBOUR WOOLGOOLGA NTH BEACHES	63,803 89,710 198,951	2016-17 2016-17 2016-17

	Rate per sq metre	increased maintenance costs	available rehab funds	cumulative cost \$	
Year 1	\$50.00	200,000	692,000	32,190	year1
				224,890	
				423,550	
				611,550	
		400,000	492,000	66,000	year 2
				91,750	
				290,130	
				394,290	
				437,190	
				475,730	
		600,000	292,000	36,900	year 3
				102,910	
				185,785	
				246,265	
		800,000	192,000	83,790	year 4
				139,650	
				200,850	
Year 2	\$51.50	892,000	-	0	year 5

from year 5 there will be no funds available for road rehabilitation as all the road to recovery funds will be needed for road maintenance

Year 3 \$53.05

NINE LANE: From : GORDON ST To : END	COFFS HARBOUR	19,096	2016-17
NORTHSIDE : From : YORK ST To : END KERB	COFFS HARBOUR	36,468	2016-17
PARK AVENUE LANE : From : EARL ST TO : START OF KERB &	COFFS HARBOUR	38,962	2016-17
SMITH ST: From: END KERB To: CRABBE ST	WOOLGOOLGA	50,923	2016-17
THREE: From: BRODIE DR To: VOST ST	COFFS HARBOUR	28,856	2016-17
WESTSIDE : From : KING ST To : END	COFFS HARBOUR	61,617	2016-17
CAVANBA : From : WOLLONGBA PL To : JEFFRESS PL	TOORMINA	57,575	2016-17
GARDINER: From: COMBINE ST To: TO END	COFFS HARBOUR	27,955	2016-17
HOWARD LANE: From : DIBBS ST TO : BARRIE ST(HOWARD	COFFS HARBOUR	17,346	2016-17
MCIVER: From: ALEXANDER ST To: START DUSTSEAL	WOOLGOOLGA	12,476	2016-17
HARBOUR: From: EARL ST To: CURACOA ST	COFFS HARBOUR	289,201	2016-17
HOWARD : From : SERVICE RD To : END OF KERB	COFFS HARBOUR	234,332	2016-17
TOTAL FOR 2016-17	00.101###200#	3,046,624	2010 11
RED ROCK RD : From : 50KM SIGN To : LAWSON ST	CORINDI	218,622	2017-18
MARCIA : From : CORAL AVE To : JUNE ST	COFFS HARBOUR	131,734	2017-18
CORAL : From : MARCIA ST To : PRINCE JAMES AVE	COFFS HARBOUR	82,610	2017-18
PRINCE JAMES : From : BAILEY AVE To : CORAL AVE	COFFS HARBOUR	219,835	2017-18
KORORA BAY : From : MIRANDA PL To : SANDY BEACH DR	KORORA	45,108	2017-18
BEACON: From: TAYLOR CL To: LIGHTS ST	EMERALD BEACH	78,966	2017-18
SCHAFER: From: FORD ST To: RED ROCK RD	RED ROCK	70,481	2017-18
MACKAYS : From : END OF KERB To : BRAY ST	COFFS HARBOUR	46,026	2017-18
COMBINE : From : DYER ROAD To : MURPHY CRES	COFFS HARBOUR	57,324	2017-18
PIPE CLAY: From: OLD HIGHWAY To: 257	NTH BEACHES	120,757	2017-18
SCARBOROUGH: From: BEACH ST To: SHORT ST	WOOLGOOLGA	66,438	2017-18
CROSSMAGLEN : From : BAKES RD To : END	BONVILLE	659,734	2017-18
CORNISH: From: START PAVERS To: END PAVERS NO3	COFFS HARBOUR	15,298	2017-18
EUGOURIE : From : MURRAY DR To : END	COFFS HARBOUR	36,224	2017-18
KNOX : From : KNOX ST To : NASH LNE	WOOLGOOLGA	21,111	2017-18
PARK AVENUE LANE: FROM: START OF KERB & GUTT TO: GORDON ST	COFFS HARBOUR	31,962	2017-18
HULBERTS : From : BUCKMAN CL To : WALLIS AVE	TOORMINA	166,073	2017-18
WAKELANDS : From : HIGHWAY To : FAIRVIEW RD	MOONEE	147,070	2017-18
CREEK TOWERS : From : ELBOW ST To : CONCRETE	COFFS HARBOUR	20,674	2017-18
BONVILLE WATERS : From : LYONS RD To : CUNNINGHAM CR	TOORMINA	57,805	2017-18
WEST ARGYLL : From : END K@G To : JOYCE ST	COFFS HARBOUR	149,878	2017-18
SHORT: From: BEACH ST To: SCARBOROUGH ST	WOOLGOOLGA	94,849	2017-18
ROBERT GARRETT : From : LOUDEN CL To : CORNISH ST	COFFS HARBOUR	53,199	2017-18
ORLANDO LANE : From : ORLANDO ST To : START A/C	COFFS HARBOUR	16,391	2017-18
LEA: From: MEADOW ST To: END	COFFS HARBOUR	47,588	2017-18
KANE : From : HUGHES CL To : GRANT CL	COFFS HARBOUR	70,678	2017-18
MARCIA: From: ROSE AVE To: END KERB & GUTTER	COFFS HARBOUR	69,956	2017-18
DICHMOND - From - MACLEAV DL To - BRUNOWICK AVE	COFFC LIADDOLID		
RICHMOND : From : MACLEAY PL To : BRUNSWICK AVE	COFFS HARBOUR	24,056	2017-18
RICHMOND : From : MACLEAY PL To : BRUNSWICK AVE RICHMOND : From : MACAULEYS HDL DR To : MANNING AVE	COFFS HARBOUR	24,056 63,990	2017-18 2017-18
RICHMOND : From : MACAULEYS HDL DR To : MANNING AVE	COFFS HARBOUR	63,990	2017-18
RICHMOND : From : MACAULEYS HDL DR To : MANNING AVE RICHMOND : From : MANNING AVE To : MACLEAY PL	COFFS HARBOUR	63,990 29,329	2017-18
RICHMOND: From: MACAULEYS HDL DR To: MANNING AVE RICHMOND: From: MANNING AVE To: MACLEAY PL TOTAL FOR 2017-18 CHRISTMAS BELLS: From: AVIATION DR To: A/C BORAL GAS ANDREWS: From: OCEAN ST To: END	COFFS HARBOUR COFFS HARBOUR	63,990 29,329 2,913,767	2017-18 2017-18
RICHMOND: From: MACAULEYS HDL DR To: MANNING AVE RICHMOND: From: MANNING AVE To: MACLEAY PL TOTAL FOR 2017-18 CHRISTMAS BELLS: From: AVIATION DR To: A/C BORAL GAS	COFFS HARBOUR COFFS HARBOUR COFFS HARBOUR	63,990 29,329 2,913,767 542,642	2017-18 2017-18 2018-19
RICHMOND: From: MACAULEYS HDL DR To: MANNING AVE RICHMOND: From: MANNING AVE To: MACLEAY PL TOTAL FOR 2017-18 CHRISTMAS BELLS: From: AVIATION DR To: A/C BORAL GAS ANDREWS: From: OCEAN ST To: END CIRCULAR: From: NITH BELLGROVE ST To: BELLGROVE ST	COFFS HARBOUR COFFS HARBOUR COFFS HARBOUR CORINDI	63,990 29,329 2,913,767 542,642 57,097	2017-18 2017-18 2018-19 2018-19
RICHMOND: From: MACAULEYS HDL DR To: MANNING AVE RICHMOND: From: MANNING AVE To: MACLEAY PL TOTAL FOR 2017-18 CHRISTMAS BELLS: From: AVIATION DR To: A/C BORAL GAS ANDREWS: From: OCEAN ST To: END CIRCULAR: From: NTH BELLGROVE ST To: BELLGROVE ST ANT	COFFS HARBOUR COFFS HARBOUR COFFS HARBOUR CORINDI SAWTELL	63,990 29,329 2,913,767 542,642 57,097 140,604	2017-18 2017-18 2018-19 2018-19 2018-19
RICHMOND: From: MACAULEYS HDL DR To: MANNING AVE RICHMOND: From: MANNING AVE To: MACLEAY PL TOTAL FOR 2017-18 CHRISTMAS BELLS: From: AVIATION DR To: A/C BORAL GAS ANDREWS: From: OCEAN ST To: END CIRCULAR: From: NTH BELLGROVE ST TO: BELLGROVE ST ANT PARK BEACH: From: BURKE ST To: PHILLIP ST	COFFS HARBOUR COFFS HARBOUR COFFS HARBOUR CORINDI SAWTELL COFFS HARBOUR	63,990 29,329 2,913,767 542,642 57,097 140,604 229,975	2017-18 2017-18 2018-19 2018-19 2018-19 2018-19
RICHMOND: From: MACAULEYS HDL DR To: MANNING AVE RICHMOND: From: MANNING AVE To: MACLEAY PL TOTAL FOR 2017-18 CHRISTMAS BELLS: From: AVIATION DR To: A/C BORAL GAS ANDREWS: From: OCEAN ST To: END CIRCULAR: From: NITH BELLGROVE SI TO: BELLGROVE SI ANT PARK BEACH: From: BURKE ST To: PHILLIP ST WERAMBIE: From: LALAGULI DVE To: TURBILL ST NEWCASTLE: From: BELLGROVE ST (STH) To: BELLGROVE ST (COFFS HARBOUR COFFS HARBOUR COFFS HARBOUR CORINDI SAWTELL COFFS HARBOUR TOORMINA TOORMINA SAWTELL	63,990 29,329 2,913,767 542,642 57,097 140,604 229,975 98,797 38,830 195,568	2017-18 2017-18 2018-19 2018-19 2018-19 2018-19 2018-19
RICHMOND: From: MACAULEYS HDL DR To: MANNING AVE RICHMOND: From: MANNING AVE To: MACLEAY PL TOTAL FOR 2017-18 CHRISTMAS BELLS: From: AVIATION DR To: A/C BORAL GAS ANDREWS: From: OCEAN ST To: END CIRCULAR: From: NITH BELLGROVE ST TO: BELLGROVE ST ANT PARK BEACH: From: BURKE ST To: PHILLIP ST WERAMBIE: From: LALAGULI DVE To: TURBILL ST NEWCASTLE: From: BELLGROVE ST (STH) To: BELLGROVE ST (HUBBARD: From: PULLEN ST To: SARE ST	COFFS HARBOUR COFFS HARBOUR COFFS HARBOUR CORINDI SAWTELL COFFS HARBOUR TOORMINA TOORMINA SAWTELL WOOLGOOLGA	63,990 29,329 2,913,767 542,642 57,097 140,604 229,975 98,797 38,830	2017-18 2017-18 2018-19 2018-19 2018-19 2018-19 2018-19 2018-19
RICHMOND: From: MACAULEYS HDL DR To: MANNING AVE RICHMOND: From: MANNING AVE To: MACLEAY PL TOTAL FOR 2017-18 CHRISTMAS BELLS: From: AVIATION DR To: A/C BORAL GAS ANDREWS: From: OCEAN ST To: END CIRCULAR: From: NITH BELLGROVE ST TO: BELLGROVE ST ANT PARK BEACH: From: BURKE ST To: PHILLIP ST WERAMBIE: From: LALAGULI DVE To: TURBILL ST NEWCASTLE: From: BELLGROVE ST (STH) To: BELLGROVE ST (HUBBARD: From: PULLEN ST To: SARE ST WILLIAM: From: START OF KERB To: CALTOWIE PL	COFFS HARBOUR COFFS HARBOUR COFFS HARBOUR CORINDI SAWTELL COFFS HARBOUR TOORMINA TOORMINA SAWTELL	63,990 29,329 2,913,767 542,642 57,097 140,604 229,975 98,797 38,830 195,568	2017-18 2017-18 2018-19 2018-19 2018-19 2018-19 2018-19 2018-19 2018-19
RICHMOND: From: MACAULEYS HDL DR To: MANNING AVE RICHMOND: From: MANNING AVE To: MACLEAY PL TOTAL FOR 2017-18 CHRISTMAS BELLS: From: AVIATION DR To: A/C BORAL GAS ANDREWS: From: OCEAN ST To: END CIRCULAR: From: NITH BELLGROVE ST TO: BELLGROVE ST INT PARK BEACH: From: BURKE ST To: PHILLIP ST WERAMBIE: From: LALAGULI DVE To: TURBILL ST NEWCASTLE: From: BELLGROVE ST (STH) To: BELLGROVE ST (HUBBARD: From: PULLEN ST To: SARE ST WILLIAM: From: START OF KERB To: CALTOWIE PL TOLHURST: From: THOMPSONS RD To: END	COFFS HARBOUR COFFS HARBOUR COFFS HARBOUR CORINDI SAWTELL COFFS HARBOUR TOORMINA TOORMINA SAWTELL WOOLGOOLGA	63,990 29,329 2,913,767 542,642 57,097 140,604 229,975 98,797 38,830 195,568 44,908	2017-18 2017-18 2018-19 2018-19 2018-19 2018-19 2018-19 2018-19 2018-19 2018-19
RICHMOND: From: MACAULEYS HDL DR To: MANNING AVE RICHMOND: From: MANNING AVE To: MACLEAY PL TOTAL FOR 2017-18 CHRISTMAS BELLS: From: AVIATION DR To: A/C BORAL GAS ANDREWS: From: OCEAN ST To: END CIRCULAR: From: NITH BELLGROVE ST TO: BELLGROVE ST INT PARK BEACH: From: BURKE ST To: PHILLIP ST WERAMBIE: From: LALAGULI DVE To: TURBILL ST NEWCASTLE: From: 410M To: END CIRCULAR: From: BELLGROVE ST (STH) To: BELLGROVE ST (HUBBARD: From: PULLEN ST To: SARE ST WILLIAM: From: START OF KERB To: CALTOWIE PL TOLHURST: From: THOMPSONS RD To: END WERAMBIE: From: TURBILL ST To: MINORIE DVE	COFFS HARBOUR COFFS HARBOUR COFFS HARBOUR CORINDI SAWTELL COFFS HARBOUR TOORMINA TOORMINA SAWTELL WOOLGOOLGA COFFS HARBOUR COFFS HARBOUR COFFS HARBOUR	63,990 29,329 2,913,767 542,642 57,097 140,604 229,975 98,797 38,830 195,568 44,908 30,546	2017-18 2017-18 2018-19 2018-19 2018-19 2018-19 2018-19 2018-19 2018-19 2018-19 2018-19
RICHMOND: From: MACAULEYS HDL DR To: MANNING AVE RICHMOND: From: MANNING AVE To: MACLEAY PL TOTAL FOR 2017-18 CHRISTMAS BELLS: From: AVIATION DR To: A/C BORAL GAS ANDREWS: From: OCEAN ST To: END CIRCULAR: From: NITH BELLGROVE ST TO: BELLGROVE ST INT PARK BEACH: From: BURKE ST To: PHILLIP ST WERAMBIE: From: LALAGULI DVE To: TURBILL ST NEWCASTLE: From: 410M To: END CIRCULAR: From: BELLGROVE ST (STH) To: BELLGROVE ST (HUBBARD: From: PULLEN ST To: SARE ST WILLIAM: From: START OF KERB To: CALTOWIE PL TOLHURST: From: THOMPSONS RD To: END WERAMBIE: From: TURBILL ST To: MINORIE DVE BRUNSWICK: From: RICHMOND DRIVE To: KARUAH AVE	COFFS HARBOUR COFFS HARBOUR COFFS HARBOUR CORINDI SAWTELL COFFS HARBOUR TOORMINA TOORMINA SAWTELL WOOLGOOLGA COFFS HARBOUR COFFS HARBOUR TOORMINA COFFS HARBOUR	63,990 29,329 2,913,767 542,642 57,097 140,604 229,975 98,797 38,830 195,568 44,908 30,546 112,371	2017-18 2017-18 2018-19 2018-19 2018-19 2018-19 2018-19 2018-19 2018-19 2018-19 2018-19 2018-19
RICHMOND: From: MACAULEYS HDL DR To: MANNING AVE RICHMOND: From: MANNING AVE To: MACLEAY PL TOTAL FOR 2017-18 CHRISTMAS BELLS: From: AVIATION DR To: A/C BORAL GAS ANDREWS: From: OCEAN ST To: END CIRCULAR: From: NITH BELLGROVE ST TO: BELLGROVE ST INT PARK BEACH: From: BURKE ST To: PHILLIP ST WERAMBIE: From: LALAGULI DVE To: TURBILL ST NEWCASTLE: From: 410M To: END CIRCULAR: From: BELLGROVE ST (STH) To: BELLGROVE ST (HUBBARD: From: PULLEN ST To: SARE ST WILLIAM: From: START OF KERB To: CALTOWIE PL TOLHURST: From: THOMPSONS RD To: END WERAMBIE: From: TURBILL ST To: MINORIE DVE BRUNSWICK: From: RICHMOND DRIVE To: KARUAH AVE LAKE RUSSELL: From: 580 To: 900	COFFS HARBOUR COFFS HARBOUR COFFS HARBOUR CORINDI SAWTELL COFFS HARBOUR TOORMINA TOORMINA SAWTELL WOOLGOOLGA COFFS HARBOUR COFFS HARBOUR TOORMINA COFFS HARBOUR EMERALD BEACH	63,990 29,329 2,913,767 542,642 57,097 140,604 229,975 98,797 38,830 195,568 44,908 30,546 112,371 87,655 223,864 154,870	2017-18 2017-18 2018-19 2018-19 2018-19 2018-19 2018-19 2018-19 2018-19 2018-19 2018-19 2018-19 2018-19 2018-19
RICHMOND: From: MACAULEYS HDL DR To: MANNING AVE RICHMOND: From: MANNING AVE To: MACLEAY PL TOTAL FOR 2017-18 CHRISTMAS BELLS: From: AVIATION DR To: A/C BORAL GAS ANDREWS: From: OCEAN ST To: END CIRCULAR: From: NITH BELLGROVE ST TO: BELLGROVE ST INT PARK BEACH: From: BURKE ST To: PHILLIP ST WERAMBIE: From: LALAGULI DVE To: TURBILL ST NEWCASTLE: From: 410M To: END CIRCULAR: From: BELLGROVE ST (STH) To: BELLGROVE ST (HUBBARD: From: PULLEN ST To: SARE ST WILLIAM: From: START OF KERB To: CALTOWIE PL TOLHURST: From: TURBILL ST To: MINORIE DVE BRUNSWICK: From: RICHMOND DRIVE To: KARUAH AVE LAKE RUSSELL: From: 580 To: 900 TINDARA: From: LYONS RD To: DIRRIGEREE CR (STH)	COFFS HARBOUR COFFS HARBOUR COFFS HARBOUR CORINDI SAWTELL COFFS HARBOUR TOORMINA TOORMINA SAWTELL WOOLGOOLGA COFFS HARBOUR TOORMINA COFFS HARBOUR TOORMINA COFFS HARBOUR TOORMINA COFFS HARBOUR EMERALD BEACH TOORMINA	63,990 29,329 2,913,767 542,642 57,097 140,604 229,975 98,797 38,830 195,568 44,908 30,546 112,371 87,655 223,864 154,870 57,739	2017-18 2017-18 2018-19 2018-19 2018-19 2018-19 2018-19 2018-19 2018-19 2018-19 2018-19 2018-19 2018-19 2018-19 2018-19
RICHMOND: From: MACAULEYS HDL DR To: MANNING AVE RICHMOND: From: MANNING AVE To: MACLEAY PL TOTAL FOR 2017-18 CHRISTMAS BELLS: From: AVIATION DR To: A/C BORAL GAS ANDREWS: From: OCEAN ST To: END CIRCULAR: From: NITH BELLGROVE ST TO: BELLGROVE ST INT PARK BEACH: From: BURKE ST To: PHILLIP ST WERAMBIE: From: LALAGULI DVE To: TURBILL ST NEWCASTLE: From: 410M To: END CIRCULAR: From: BELLGROVE ST (STH) To: BELLGROVE ST (HUBBARD: From: PULLEN ST To: SARE ST WILLIAM: From: START OF KERB To: CALTOWIE PL TOLHURST: From: TURBILL ST To: MINORIE DVE BRUNSWICK: From: RICHMOND DRIVE To: KARUAH AVE LAKE RUSSELL: From: 580 To: 900 TINDARA: From: LYONS RD To: DIRRIGEREE CR (STH) HOGBIN DRIVE BOATRAMP: From: HI TECH DR To: END	COFFS HARBOUR COFFS HARBOUR COFFS HARBOUR CORINDI SAWTELL COFFS HARBOUR TOORMINA TOORMINA SAWTELL WOOLGOOLGA COFFS HARBOUR TOORMINA COFFS HARBOUR TOORMINA COFFS HARBOUR TOORMINA COFFS HARBOUR EMERALD BEACH TOORMINA COFFS HARBOUR	63,990 29,329 2,913,767 542,642 57,097 140,604 229,975 98,797 38,830 195,568 44,908 30,546 112,371 87,655 223,864 154,870 57,739 171,055	2017-18 2017-18 2018-19 2018-19 2018-19 2018-19 2018-19 2018-19 2018-19 2018-19 2018-19 2018-19 2018-19 2018-19 2018-19 2018-19
RICHMOND: From: MACAULEYS HDL DR To: MANNING AVE RICHMOND: From: MANNING AVE To: MACLEAY PL TOTAL FOR 2017-18 CHRISTMAS BELLS: From: AVIATION DR To: A/C BORAL GAS ANDREWS: From: OCEAN ST To: END CIRCULAR: From: NITH BELLGROVE ST TO: BELLGROVE ST INT PARK BEACH: From: BURKE ST To: PHILLIP ST WERAMBIE: From: LALAGULI DVE To: TURBILL ST NEWCASTLE: From: 410M To: END CIRCULAR: From: BELLGROVE ST (STH) To: BELLGROVE ST (HUBBARD: From: PULLEN ST To: SARE ST WILLIAM: From: START OF KERB To: CALTOWIE PL TOLHURST: From: TURBILL ST To: MINORIE DVE BRUNSWICK: From: RICHMOND DRIVE To: KARUAH AVE LAKE RUSSELL: From: 580 To: 900 TINDARA: From: LYONS RD To: DIRRIGEREE CR (STH) HOGBIN DRIVE BOATRAMP: From: HI TECH DR To: END BRODIE: From: ANDERTON ST To: ORLANDO ST (EAST)	COFFS HARBOUR COFFS HARBOUR COFFS HARBOUR CORINDI SAWTELL COFFS HARBOUR TOORMINA TOORMINA SAWTELL WOOLGOOLGA COFFS HARBOUR TOORMINA COFFS HARBOUR TOORMINA COFFS HARBOUR EMERALD BEACH TOORMINA COFFS HARBOUR COFFS HARBOUR COFFS HARBOUR	63,990 29,329 2,913,767 542,642 57,097 140,604 229,975 98,797 38,830 195,568 44,908 30,546 112,371 87,655 223,864 154,870 57,739 171,055 76,450	2017-18 2017-18 2018-19 2018-19 2018-19 2018-19 2018-19 2018-19 2018-19 2018-19 2018-19 2018-19 2018-19 2018-19 2018-19 2018-19 2018-19
RICHMOND: From: MACAULEYS HDL DR To: MANNING AVE RICHMOND: From: MANNING AVE To: MACLEAY PL TOTAL FOR 2017-18 CHRISTMAS BELLS: From: AVIATION DR To: A/C BORAL GAS ANDREWS: From: OCEAN ST To: END CIRCULAR: From: NITH BELLGROVE ST TO: BELLGROVE ST INT PARK BEACH: From: BURKE ST To: PHILLIP ST WERAMBIE: From: LALAGULI DVE To: TURBILL ST NEWCASTLE: From: 410M To: END CIRCULAR: From: BELLGROVE ST (STH) To: BELLGROVE ST (HUBBARD: From: PULLEN ST To: SARE ST WILLIAM: From: START OF KERB To: CALTOWIE PL TOLHURST: From: TURBILL ST To: MINORIE DVE BRUNSWICK: From: RICHMOND DRIVE To: KARUAH AVE LAKE RUSSELL: From: 580 To: 900 TINDARA: From: LYONS RD To: DIRRIGEREE CR (STH) HOGBIN DRIVE BOATRAMP: From: HI TECH DR To: END BRODIE: From: ANDERTON ST To: ORLANDO ST (EAST) RICHMOND: From: DIGGERS BEACH RD To: CLARENCE CR	COFFS HARBOUR COFFS HARBOUR COFFS HARBOUR CORINDI SAWTELL COFFS HARBOUR TOORMINA TOORMINA SAWTELL WOOLGOOLGA COFFS HARBOUR TOORMINA COFFS HARBOUR TOORMINA COFFS HARBOUR EMERALD BEACH TOORMINA COFFS HARBOUR COFFS HARBOUR COFFS HARBOUR COFFS HARBOUR COFFS HARBOUR COFFS HARBOUR	63,990 29,329 2,913,767 542,642 57,097 140,604 229,975 98,797 38,830 195,568 44,908 30,546 112,371 87,655 223,864 154,870 57,739 171,055 76,450 49,162	2017-18 2017-18 2018-19 2018-19 2018-19 2018-19 2018-19 2018-19 2018-19 2018-19 2018-19 2018-19 2018-19 2018-19 2018-19 2018-19 2018-19 2018-19
RICHMOND: From: MACAULEYS HDL DR To: MANNING AVE RICHMOND: From: MANNING AVE To: MACLEAY PL TOTAL FOR 2017-18 CHRISTMAS BELLS: From: AVIATION DR To: A/C BORAL GAS ANDREWS: From: OCEAN ST To: END CIRCULAR: From: NITH BELLGROVE ST TO: BELLGROVE ST INT PARK BEACH: From: BURKE ST To: PHILLIP ST WERAMBIE: From: LALAGULI DVE To: TURBILL ST NEWCASTLE: From: 410M To: END CIRCULAR: From: BELLGROVE ST (STH) To: BELLGROVE ST (HUBBARD: From: PULLEN ST To: SARE ST WILLIAM: From: START OF KERB To: CALTOWIE PL TOLHURST: From: TURBILL ST To: MINORIE DVE BRUNSWICK: From: RICHMOND DRIVE To: KARUAH AVE LAKE RUSSELL: From: 580 To: 900 TINDARA: From: LYONS RD To: DIRRIGEREE CR (STH) HOGBIN DRIVE BOATRAMP: From: HI TECH DR To: END BRODIE: From: ANDERTON ST To: ORLANDO ST (EAST) RICHMOND: From: DIGGERS BEACH RD To: CLARENCE CR MARTIN: From: GALE ST To: END	COFFS HARBOUR COFFS HARBOUR COFFS HARBOUR CORINDI SAWTELL COFFS HARBOUR TOORMINA TOORMINA SAWTELL WOOLGOOLGA COFFS HARBOUR TOORMINA COFFS HARBOUR TOORMINA COFFS HARBOUR EMERALD BEACH TOORMINA COFFS HARBOUR	63,990 29,329 2,913,767 542,642 57,097 140,604 229,975 98,797 38,830 195,568 44,908 30,546 112,371 87,655 223,864 154,870 57,739 171,055 76,450 49,162 39,258	2017-18 2017-18 2018-19 2018-19 2018-19 2018-19 2018-19 2018-19 2018-19 2018-19 2018-19 2018-19 2018-19 2018-19 2018-19 2018-19 2018-19 2018-19 2018-19
RICHMOND: From: MACAULEYS HDL DR To: MANNING AVE RICHMOND: From: MANNING AVE To: MACLEAY PL TOTAL FOR 2017-18 CHRISTMAS BELLS: From: AVIATION DR To: A/C BORAL GAS ANDREWS: From: OCEAN ST To: END CIRCULAR: From: NITH BELLGROVE ST TO: BELLGROVE ST INT PARK BEACH: From: BURKE ST To: PHILLIP ST WERAMBIE: From: LALAGULI DVE To: TURBILL ST NEWCASTLE: From: 410M To: END CIRCULAR: From: BELLGROVE ST (STH) To: BELLGROVE ST (HUBBARD: From: PULLEN ST To: SARE ST WILLIAM: From: START OF KERB To: CALTOWIE PL TOLHURST: From: TURBILL ST To: MINORIE DVE BRUNSWICK: From: RICHMOND DRIVE To: KARUAH AVE LAKE RUSSELL: From: 580 To: 900 TINDARA: From: LYONS RD To: DIRRIGEREE CR (STH) HOGBIN DRIVE BOATRAMP: From: HI TECH DR To: END BRODIE: From: ANDERTON ST To: ORLANDO ST (EAST) RICHMOND: From: DIGGERS BEACH RD To: CLARENCE CR MARTIN: From: GALE ST To: END ELIZABETH: From: COMBINE ST To: 94.3	COFFS HARBOUR COFFS HARBOUR COFFS HARBOUR CORINDI SAWTELL COFFS HARBOUR TOORMINA TOORMINA SAWTELL WOOLGOOLGA COFFS HARBOUR TOORMINA COFFS HARBOUR TOORMINA COFFS HARBOUR EMERALD BEACH TOORMINA COFFS HARBOUR	63,990 29,329 2,913,767 542,642 57,097 140,604 229,975 98,797 38,830 195,568 44,908 30,546 112,371 87,655 223,864 154,870 57,739 171,055 76,450 49,162 39,258 39,145	2017-18 2017-18 2018-19 2018-19 2018-19 2018-19 2018-19 2018-19 2018-19 2018-19 2018-19 2018-19 2018-19 2018-19 2018-19 2018-19 2018-19 2018-19 2018-19 2018-19
RICHMOND: From: MACAULEYS HDL DR To: MANNING AVE RICHMOND: From: MANNING AVE To: MACLEAY PL TOTAL FOR 2017-18 CHRISTMAS BELLS: From: AVIATION DR To: A/C BORAL GAS ANDREWS: From: OCEAN ST To: END CIRCULAR: From: NITH BELLGROVE ST TO: BELLGROVE ST ANT PARK BEACH: From: BURKE ST To: PHILLIP ST WERAMBIE: From: LALAGULI DVE To: TURBILL ST NEWCASTLE: From: 410M To: END CIRCULAR: From: BELLGROVE ST (STH) To: BELLGROVE ST (HUBBARD: From: PULLEN ST To: SARE ST WILLIAM: From: START OF KERB To: CALTOWIE PL TOLHURST: From: TURBILL ST To: MINORIE DVE BRUNSWICK: From: RICHMOND DRIVE To: KARUAH AVE LAKE RUSSELL: From: 580 To: 900 TINDARA: From: LYONS RD To: DIRRIGEREE CR (STH) HOGBIN DRIVE BOATRAMP: From: HI TECH DR To: END BRODIE: From: ANDERTON ST To: ORLANDO ST (EAST) RICHMOND: From: DIGGERS BEACH RD To: CLARENCE CR MARTIN: From: GALE ST To: END ELIZABETH: From: COMBINE ST To: 94.3 PARK BEACH: From: PHILLIP ST To: HOGBIN DR NTH	COFFS HARBOUR COFFS HARBOUR COFFS HARBOUR CORINDI SAWTELL COFFS HARBOUR TOORMINA TOORMINA SAWTELL WOOLGOOLGA COFFS HARBOUR TOORMINA COFFS HARBOUR TOORMINA COFFS HARBOUR EMERALD BEACH TOORMINA COFFS HARBOUR	63,990 29,329 2,913,767 542,642 57,097 140,604 229,975 98,797 38,830 195,568 44,908 30,546 112,371 87,655 223,864 154,870 57,739 171,055 76,450 49,162 39,258 39,145 232,457	2017-18 2017-18 2018-19 2018-19 2018-19 2018-19 2018-19 2018-19 2018-19 2018-19 2018-19 2018-19 2018-19 2018-19 2018-19 2018-19 2018-19 2018-19 2018-19 2018-19 2018-19
RICHMOND: From: MACAULEYS HDL DR To: MANNING AVE RICHMOND: From: MANNING AVE To: MACLEAY PL TOTAL FOR 2017-18 CHRISTMAS BELLS: From: AVIATION DR To: A/C BORAL GAS ANDREWS: From: OCEAN ST To: END CIRCULAR: From: NITH BELLGROVE ST TO: BELLGROVE ST ANT PARK BEACH: From: BURKE ST To: PHILLIP ST WERAMBIE: From: LALAGULI DVE To: TURBILL ST NEWCASTLE: From: 410M To: END CIRCULAR: From: BELLGROVE ST (STH) To: BELLGROVE ST (HUBBARD: From: PULLEN ST To: SARE ST WILLIAM: From: START OF KERB To: CALTOWIE PL TOLHURST: From: TURBILL ST To: MINORIE DVE BRUNSWICK: From: RICHMOND DRIVE To: KARUAH AVE LAKE RUSSELL: From: 580 To: 900 TINDARA: From: LYONS RD To: DIRRIGEREE CR (STH) HOGBIN DRIVE BOATRAMP: From: HI TECH DR To: END BRODIE: From: ANDERTON ST To: ORLANDO ST (EAST) RICHMOND: From: DIGGERS BEACH RD To: CLARENCE CR MARTIN: From: GALE ST To: END ELIZABETH: From: COMBINE ST To: 94.3 PARK BEACH: From: EIGHTH AVE To: SEVENTH AVE	COFFS HARBOUR COFFS HARBOUR COFFS HARBOUR CORINDI SAWTELL COFFS HARBOUR TOORMINA TOORMINA SAWTELL WOOLGOOLGA COFFS HARBOUR TOORMINA COFFS HARBOUR TOORMINA COFFS HARBOUR EMERALD BEACH TOORMINA COFFS HARBOUR	63,990 29,329 2,913,767 542,642 57,097 140,604 229,975 98,797 38,830 195,568 44,908 30,546 112,371 87,655 223,864 154,870 57,739 171,055 76,450 49,162 39,258 39,145	2017-18 2017-18 2018-19 2018-19 2018-19 2018-19 2018-19 2018-19 2018-19 2018-19 2018-19 2018-19 2018-19 2018-19 2018-19 2018-19 2018-19 2018-19 2018-19 2018-19
RICHMOND: From: MACAULEYS HDL DR To: MANNING AVE RICHMOND: From: MANNING AVE To: MACLEAY PL TOTAL FOR 2017-18 CHRISTMAS BELLS: From: AVIATION DR To: A/C BORAL GAS ANDREWS: From: OCEAN ST To: END CIRCULAR: From: NTH BELLGROVE ST TO: BELLGROVE ST ANT PARK BEACH: From: BURKE ST To: PHILLIP ST WERAMBIE: From: LALAGULI DVE To: TURBILL ST NEWCASTLE: From: 8ELLGROVE ST (STH) To: BELLGROVE ST (HUBBARD: From: PULLEN ST To: SARE ST WILLIAM: From: START OF KERB To: CALTOWIE PL TOLHURST: From: THOMPSONS RD To: END WERAMBIE: From: TURBILL ST To: MINORIE DVE BRUNSWICK: From: RICHMOND DRIVE To: KARUAH AVE LAKE RUSSELL: From: 580 To: 900 TINDARA: From: LYONS RD To: DIRRIGEREE CR (STH) HOGBIN DRIVE BOATRAMP: From: HI TECH DR To: END BRODIE: From: ANDERTON ST To: ORLANDO ST (EAST) RICHMOND: From: DIGGERS BEACH RD To: CLARENCE CR MARTIN: From: GALE ST To: END ELIZABETH: From: COMBINE ST To: 94.3 PARK BEACH: From: ELIZABETH ST To: CONCRETE FOOT PAVE BORONIA: From: ELIZABETH ST TO: SEVENTH AVE	COFFS HARBOUR COFFS HARBOUR COFFS HARBOUR CORINDI SAWTELL COFFS HARBOUR TOORMINA TOORMINA SAWTELL WOOLGOOLGA COFFS HARBOUR COFFS HARBOUR TOORMINA COFFS HARBOUR EMERALD BEACH TOORMINA COFFS HARBOUR SAWTELL SAWTELL	63,990 29,329 2,913,767 542,642 57,097 140,604 229,975 98,797 38,830 195,568 44,908 30,546 112,371 87,655 223,864 154,870 57,739 171,055 76,450 49,162 39,258 39,145 232,457	2017-18 2017-18 2017-18 2018-19
RICHMOND: From: MACAULEYS HDL DR To: MANNING AVE RICHMOND: From: MANNING AVE To: MACLEAY PL TOTAL FOR 2017-18 CHRISTMAS BELLS: From: AVIATION DR To: A/C BORAL GAS ANDREWS: From: OCEAN ST To: END CIRCULAR: From: NTH BELLGROVE ST TO: BELLGROVE ST ANT PARK BEACH: From: BURKE ST To: PHILLIP ST WERAMBIE: From: LALAGULI DVE To: TURBILL ST NEWCASTLE: From: 8ELLGROVE ST (STH) To: BELLGROVE ST (HUBBARD: From: PULLEN ST To: SARE ST WILLIAM: From: START OF KERB To: CALTOWIE PL TOLHURST: From: THOMPSONS RD To: END WERAMBIE: From: TURBILL ST To: MINORIE DVE BRUNSWICK: From: RICHMOND DRIVE To: KARUAH AVE LAKE RUSSELL: From: 580 To: 900 TINDARA: From: LYONS RD To: DIRRIGEREE CR (STH) HOGBIN DRIVE BOATRAMP: From: HI TECH DR To: END BRODIE: From: ANDERTON ST To: ORLANDO ST (EAST) RICHMOND: From: DIGGERS BEACH RD To: CLARENCE CR MARTIN: From: GALE ST To: END ELIZABETH: From: COMBINE ST To: 94.3 PARK BEACH: From: ELIZABETH ST To: CONCRETE FOOT PAVE BORONIA: From: ELIZABETH ST TO: CONCRETE FOOT PAVE BORONIA: From: ELIZABETH ST TO: CONCRETE FOOT PAVE BORONIA: From: SEVENTH AVE To: ELIZABETH ST	COFFS HARBOUR COFFS HARBOUR COFFS HARBOUR CORINDI SAWTELL COFFS HARBOUR TOORMINA TOORMINA SAWTELL WOOLGOOLGA COFFS HARBOUR COFFS HARBOUR TOORMINA COFFS HARBOUR TOORMINA COFFS HARBOUR SAWTELL SAWTELL SAWTELL	63,990 29,329 2,913,767 542,642 57,097 140,604 229,975 98,797 38,830 195,568 44,908 30,546 112,371 87,655 223,864 154,870 57,739 171,055 76,450 49,162 39,258 39,145 232,457 99,540 51,999 126,282	2017-18 2017-18 2017-18 2018-19
RICHMOND: From: MACAULEYS HDL DR To: MANNING AVE RICHMOND: From: MANNING AVE To: MACLEAY PL TOTAL FOR 2017-18 CHRISTMAS BELLS: From: AVIATION DR To: A/C BORAL GAS ANDREWS: From: OCEAN ST To: END CIRCULAR: From: NITH BELLGROVE ST TO: BELLGROVE ST ANT PARK BEACH: From: BURKE ST To: PHILLIP ST WERAMBIE: From: LALAGULI DVE To: TURBILL ST NEWCASTLE: From: 410M To: END CIRCULAR: From: BELLGROVE ST (STH) To: BELLGROVE ST (HUBBARD: From: PULLEN ST To: SARE ST WILLIAM: From: START OF KERB To: CALTOWIE PL TOLHURST: From: TURBILL ST To: MINORIE DVE BRUNSWICK: From: RICHMOND DRIVE To: KARUAH AVE LAKE RUSSELL: From: S80 To: 900 TINDARA: From: LYONS RD To: DIRRIGEREE CR (STH) HOGBIN DRIVE BOATRAMP: From: HI TECH DR To: END BRODIE: From: ANDERTON ST To: ORLANDO ST (EAST) RICHMOND: From: DIGGERS BEACH RD To: CLARENCE CR MARTIN: From: GALE ST To: END ELIZABETH: From: COMBINE ST To: 94.3 PARK BEACH: From: ELIZABETH ST To: CONCRETE FOOT PAVE BORONIA: From: ELIZABETH ST TO: CONCRETE FOOT PAVE BORONIA: From: SEVENTH AVE To: SELIZABETH ST COLUMBUS: From: SAN FRANCISCO AVE TO: PACIFIC AVE	COFFS HARBOUR COFFS HARBOUR COFFS HARBOUR CORINDI SAWTELL COFFS HARBOUR TOORMINA TOORMINA SAWTELL WOOLGOOLGA COFFS HARBOUR TOORMINA COFFS HARBOUR TOORMINA COFFS HARBOUR SAWTELL SAWTELL SAWTELL COFFS HARBOUR	63,990 29,329 2,913,767 542,642 57,097 140,604 229,975 98,797 38,830 195,568 44,908 30,546 112,371 87,655 223,864 154,870 57,739 171,055 76,450 49,162 39,258 39,145 232,457 99,540 51,999	2017-18 2017-18 2017-18 2018-19
RICHMOND: From: MACAULEYS HDL DR To: MANNING AVE RICHMOND: From: MANNING AVE To: MACLEAY PL TOTAL FOR 2017-18 CHRISTMAS BELLS: From: AVIATION DR To: A/C BORAL GAS ANDREWS: From: OCEAN ST To: END CIRCULAR: From: NITH BELLGROVE ST TO: BELLGROVE ST ANT PARK BEACH: From: BURKE ST To: PHILLIP ST WERAMBIE: From: LALAGULI DVE To: TURBILL ST NEWCASTLE: From: 410M To: END CIRCULAR: From: BELLGROVE ST (STH) To: BELLGROVE ST (HUBBARD: From: PULLEN ST To: SARE ST WILLIAM: From: START OF KERB To: CALTOWIE PL TOLHURST: From: TURBILL ST To: MINORIE DVE BRUNSWICK: From: RICHMOND DRIVE To: KARUAH AVE LAKE RUSSELL: From: 580 To: 900 TINDARA: From: LYONS RD To: DIRRIGEREE CR (STH) HOGBIN DRIVE BOATRAMP: From: HI TECH DR To: END BRODIE: From: ANDERTON ST To: ORLANDO ST (EAST) RICHMOND: From: DIGGERS BEACH RD To: CLARENCE CR MARTIN: From: GALE ST To: END ELIZABETH: From: COMBINE ST To: 94.3 PARK BEACH: From: ELIZABETH ST To: CONCRETE FOOT PAVE BORONIA: From: ELIZABETH ST TO: CONCRETE FOOT PAVE BORONIA: From: ELIZABETH ST TO: CONCRETE FOOT PAVE BORONIA: From: SEVENTH AVE To: ELIZABETH ST	COFFS HARBOUR COFFS HARBOUR COFFS HARBOUR CORINDI SAWTELL COFFS HARBOUR TOORMINA TOORMINA SAWTELL WOOLGOOLGA COFFS HARBOUR COFFS HARBOUR TOORMINA COFFS HARBOUR TOORMINA COFFS HARBOUR SAWTELL SAWTELL SAWTELL	63,990 29,329 2,913,767 542,642 57,097 140,604 229,975 98,797 38,830 195,568 44,908 30,546 112,371 87,655 223,864 154,870 57,739 171,055 76,450 49,162 39,258 39,145 232,457 99,540 51,999 126,282	2017-18 2017-18 2017-18 2018-19

Year 4 \$54.64

Year 5 \$56.28

MARIAN E. MANEYOO WET TO THE TOTAL TOTAL TO THE TOTAL TOT	00550		0010 :-	1	
KARUAH : From : NAMBUCCA AVE To : BRUNSWICK AVE	COFFS HARBOUR	49,939	2018-19		
TOTAL FOR 2018-19 PICHMOND : From : CLAPENCE CR To : MACALILEYS HOLDR	COEES HADROUR	3,114,322	2010 20	Voor 6	Φ 5- 0-
RICHMOND: From: CLARENCE CR To: MACAULEYS HDL DR TURBILL: From: WERAMBIE ST To: END	COFFS HARBOUR TOORMINA	74,252 27,915	2019-20	Year 6	\$57.96
FRASER: From: WINGARA DR(STH) To: WINGARA DR(NTH)	COFFS HARBOUR	437,881	2019-20		
PETERSON : From : PITT SQUARE To : PRIVATE RD	COFFS HARBOUR	26,663	2019-20		
VALLEY: From: PALM ST To: 54.2	COFFS HARBOUR	31,926	2019-20		
REID : From : START A/C To : 80M	COFFS HARBOUR	57,500	2019-20		
ENGLANDS : From : HIGHWAY To : 1520	BOAMBEE	757,702	2019-20		
REID : From : CARTEN CL To : 119.0	COFFS HARBOUR	85,531	2019-20		
REID : From : FERAN CRES To : CARTEN CL	COFFS HARBOUR	104,937	2019-20		
REID : From : ROBERT GARRETT ST To : FERAN CRES	COFFS HARBOUR	76,906	2019-20		
MACCUES : From : ROAD NARROWS To : STATE FOREST	MOONEE	202,873	2019-20		
HUGHES: From: KANE CRES To: END	COFFS HARBOUR	105,819	2019-20		
MCGREGOR : From : LINDEN AVE To : END	TOORMINA	139,855	2019-20		
ORLANDO: From: LAWSON CRES (EAST) TO: LAWSON CRES	COFFS HARBOUR	88,453	2019-20		
ORLANDO : From : GDT SECCOMBE CL To : HIGHWAY	COFFS HARBOUR	254,577	2019-20		
DIBBS LANE : From : DIBBS ST To : BARRIE ST (NTH VICTORIA	COFFS HARBOUR	57,500	2019-20		
SAWTELL : From : PACIFIC HWY To : HAMILTON DR	SAWTELL	355,781	2019-20		
TOORMINA : From : ELIZABETH ST To : END	COFFS HARBOUR	80,825	2019-20		
RIDING : From : VERNON ST. To : COFF ST.	COFFS HARBOUR	69,255	2019-20	1	
LINDEN: From: MCGREGOR CL To: BRYANT CL	TOORMINA	60,317	2019-20	1	
TOTAL FOR 2019-20		3,096,467			
BAILEY : From : ZARA PL To : CORAL AVE	COFFS HARBOUR	369,285	2020-21	Year 7	\$59.70
BOUNDARY : From : BEACH ST To : END OF BOUNDARY ST	WOOLGOOLGA	180,003	2020-21	1	+-00
BRYANT : From : LINDEN AVE To : END	TOORMINA	49,434	2020-21	1	
SAN FRANCISCO : From : COLUMBUS CIRC To : PACIFIC AVE	COFFS HARBOUR	85,673	2020-21	1	
BEACH: From: QUEEN ST To: CARRINGTON ST	WOOLGOOLGA	168,505	2020-21	1	
HIGH ST : From : START KERB & GUTTER To : FAWCETT ST	WOOLGOOLGA	421,262	2020-21	1	
LOWER BUCCA : From : 3988 To : 5070	MOONEE	555,545	2020-21	1	
KRATZ : From : NARROW RD To : 245M	COFFS HARBOUR	122,868	2020-21		
LINDEN : From : END CONCRETE To : MOSELEY DR	TOORMINA	30,090	2020-21		
OCEAN : From : 55M To : END	CORINDI	90,402	2020-21		
SECOND: From: ARRAWARRA RD To: THIRD AVE	NTH BEACHES	110,330	2020-21		
THIRD : From : ARRAWARRA RD To : SECOND AVE	NTH BEACHES	146,271	2020-21		
FAIRVIEW: From: WAKELANDS ROAD To: 436	MOONEE	218,655	2020-21	1	
OKEEFE: From: COOK DR To: 186.0	COFFS HARBOUR	157,687	2020-21		
PALMER : From : 1038.5 To : 1118	WOOLGOOLGA	41,505	2020-21	1	
MELITTAS : From : START OF KERB To : HIGHWAY	COFFS HARBOUR	34,974	2020-21		
VALLEY: From: GORDON ST To: PALM ST	COFFS HARBOUR	38,210	2020-21		
FRANCES: From: ALEXANDER ST To: GUNDAGAI ST	COFFS HARBOUR	172,588	2020-21		
MACKAYS: From: VERA DR To: END SEAL	COFFS HARBOUR	42,413	2020-21	<u> </u>	
MANNING : From : RICHMOND DR To : NAMBUCCA AVE	COFFS HARBOUR	177,818	2020-21		
THEO : From : MELITTAS AVE To : END	COFFS HARBOUR	50,258	2020-21		
KIDD : From : BORONIA ST To : SECOND AVE	SAWTELL	68,849	2020-21		
LINKS : From : BELLEVUE DR To : KOTARA PL	KORORA	51,046	2020-21		
TOTAL FOR 2020-21		3,383,670			
MCIVER : From : END DUSTSEAL To : ARTHUR ST	WOOLGOOLGA	18,983	2021-22	Year 8	\$61.49
KURRAJONG : From : BRADLEY ST To : RAYMOND ST	COFFS HARBOUR	146,945	2021-22		
OCEAN: From: CARRINGTON ST To: ARTHUR ST	WOOLGOOLGA	133,527	2021-22		
HOWARD : From : BARRIE ST To : SERVICE RD	COFFS HARBOUR	200,236	2021-22		
MINORIE : From : DAY CARE CENTRE To : TOORMINA RD	TOORMINA	62,502	2021-22		
EMERALD HEIGHTS: From: STEFAN CL To: 470 (END KERB)	EMERALD BEACH	88,649	2021-22		
HULBERTS: From: NEWCASTLE DR TO: END OF KERB & GUTTER	TOORMINA	50,806	2021-22		
BLACKER : From : SHEPHERDS LNE To : END	COFFS HARBOUR	45,382	2021-22	1	
HULBERTS : From : END OF K & G To : BUCKMAN CL	TOORMINA	99,202	2021-22		
NORTH BOAMBEE : From : 3170 To : END	COFFS HARBOUR	390,141	2021-22		
NORTH BOAMBEE : From : 245 To : 1090	COFFS HARBOUR	659,920	2021-22	1	
NORTH BOAMBEE : From : 2250 To : 3170	COFFS HARBOUR	554,427	2021-22	1	
MURRAY : From : EUGOURIE CL To : HILLVIEW CRES (EAST)	COFFS HARBOUR	38,261	2021-22	1	
OCEAN : From : NO23 OCEAN PARADE To : VINCENT ST	COFFS HARBOUR	41,299	2021-22	1	
ORCHID: From: MULLAWAY DR WEST To: SUN ST	NTH BEACHES	185,059	2021-22	1	
OCEAN : From : PARK BEACH RD To : END KERB	COFFS HARBOUR	336,985	2021-22	1	
LOWER BUCCA : From : MCCRAES BRIDGE WEST To : 6224	MOONEE	231,216	2021-22	1	
TWEED : From : KARUAH AVE To : END	COFFS HARBOUR	39,258	2021-22	1	
TOTAL FOR 2021-22		3,322,799		1	
	CORINDI	988,081	2022-23	Year 9	\$63.34
SHERWOOD CREEK: From: SH10 To: 2000M	COKINDI			4	+-0.01
SHERWOOD CREEK : From : SH10 To : 2000M SHERWOOD CREEK : From : 2000M To : 4000M	CORINDI	988,081	2022-23		
		988,081 1,064,366	2022-23 2022-23		
SHERWOOD CREEK: From: 2000M To: 4000M	CORINDI				

LINDSAYS : From : CABA CL To : MIDDLE BOAMBEE RD	BOAMBEE	311,245	2022-23		
WHARF: From: BEACH ST To: END OF KERB & GUTTER	WOOLGOOLGA	92,804	2022-23		
MERINO : From : RIPPON CL To : START AC	COFFS HARBOUR	120,597	2022-23		
ORLANDO: From: END BRIDGE To: VOST ST	COFFS HARBOUR	17,975	2022-23		
TOTAL FOR 2022-23		3,622,481			
SHERWOOD CREEK: From: 4000M To: 5898M	CORINDI	965,819	2023-24	Year 10	\$65.24
COMBINE : From : GARDINER AVE To : HILL ST	COFFS HARBOUR	59,445	2023-24		
SOLITARY: From: VICTORIA ST To: JARRETT ST	COFFS HARBOUR	72,754	2023-24		
LOWANNA: From: 560 To: CAVANAGHS RD	LOWANNA	1,265,760	2023-24		
SAWTELL: From: END OF KERB To: START OF KERB	SAWTELL	575,405	2023-24		
SECOND : From : FIRST AVE To : FOURTH AVE	SAWTELL	82,436	2023-24		
	-	· · · · · · · · · · · · · · · · · · ·			
DALLEY: From: ALBANY ST To: LITTLE ST	COFFS HARBOUR	83,532	2023-24		
CENTRAL BUCCA: From: 5881 To: END	BUCCA	151,484	2023-24		
CROSSMAGLEN: From: VALERY RD To: BRIDGE	BONVILLE	244,280	2023-24		
BIG BANANA ACCESS : From : ISLANDVIEW CL To : END A\C	COFFS HARBOUR	135,201	2023-24		
FIRST : From : ARRAWARRA RD To : END	NTH BEACHES	70,823	2023-24		
HASTINGS: From: RIVER ST To: END OF KERB	WOOLGOOLGA	28,477	2023-24		
HOOD : From : MILDURA ST To : END	COFFS HARBOUR	30,499	2023-24		
TOTAL FOR 2023-24		3,765,915			
JAMES SMALL : From : END KERB To : NORMAN HILL DR	KORORA	44,349	2024-25	Year 11	\$67.20
LAKESIDE : From : BEACH RD To : HIBISCUS AVE	SAPPHIRE	38,785	2024-25	1	Ţ3 <u>E</u> 0
LOADERS : From : CORAMBA RD To : START KERB	COFFS HARBOUR	172,156	2024-25	1	
MCCANN : From : GOODENOUGH TCE To : END	COFFS HARBOUR		2024-25	•	
		26,247		1	
NASH LANE (NO 1): From: NASH ST To: 142M (NTH KNOX)	WOOLGOOLGA	44,846	2024-25	1	
PUNNET: From: STRAWBERRY PL To: END	WOOLGOOLGA	17,558	2024-25		
RED ROCK RD : From : CHANGE SEAL To : 50KM SIGN	CORINDI	367,534	2024-25		
RED ROCK RD : From : CORAL ST To : CHANGE SEAL	CORINDI	2,404,737	2024-25		
BRAY : From : JOYCE ST To : DIANNE CL	COFFS HARBOUR	310,109	2024-25		
HOFMEIER : From : PACIFIC ST To : END	WOOLGOOLGA	67,418	2024-25		
BONVILLE: From: EARL ST To: GORDON ST	COFFS HARBOUR	154,282	2024-25		
OCEAN : From : VINCENT ST To : PRINCE ST	COFFS HARBOUR	126,342	2024-25		
TOTAL FOR 2024-25		3,774,362			
BAYLDON: From: GOLF CLUB ENT To: LYONS RD (NTH)	SAWTELL	175,742	2025-26	Year 12	CO 04
MCIVER: From: ARTHUR ST To: CARRINGTON ST		· · · · · · · · · · · · · · · · · · ·		1 cai 12	\$69.21
	WOOLGOOLGA	90,653	2025-26		
CORNISH: From: THOMPSONS RD To: ROBERT GARRETT ST	COFFS HARBOUR	84,383	2025-26		
LOWANNA : From : ULONG RD To : 560	LOWANNA	325,572	2025-26		
CRAMPTON: From: ST. ANDREWS DRIVE To: END					
OTO MINI TOTAL TIONIL OT LANDING THE TOTAL TO	WOOLGOOLGA	91,027	2025-26		
ROBIN : From : HIGH ST To : BRIDGE	COFFS HARBOUR	285,955	2025-26		
ROBIN: From: HIGH ST To: BRIDGE BRAY: From: NORFOLK CR (EAST) To: JOYCE ST					
ROBIN: From: HIGH ST To: BRIDGE BRAY: From: NORFOLK CR (EAST) To: JOYCE ST HERMANN RIECK: From: CAVENDISH PL TO: NORMAN HILL	COFFS HARBOUR	285,955	2025-26		
ROBIN: From: HIGH ST To: BRIDGE BRAY: From: NORFOLK CR (EAST) To: JOYCE ST	COFFS HARBOUR COFFS HARBOUR	285,955 90,114	2025-26 2025-26		
ROBIN: From: HIGH ST To: BRIDGE BRAY: From: NORFOLK CR (EAST) To: JOYCE ST HERMANN RIECK: From: CAVENDISH PL TO: NORMAN HILL DR HERMANN RIECK: From: PLANTAIN RD To: CAVENDISH PL	COFFS HARBOUR COFFS HARBOUR KORORA	285,955 90,114 56,850	2025-26 2025-26 2025-26		
ROBIN: From: HIGH ST To: BRIDGE BRAY: From: NORFOLK CR (EAST) To: JOYCE ST HERMANN RIECK: From: CAVENDISH PL TO: NORMAN HILL DR HERMANN RIECK: From: PLANTAIN RD To: CAVENDISH PL LAWSON: From: ORLANDO ST (EAST) To: 300.0 M	COFFS HARBOUR COFFS HARBOUR KORORA KORORA COFFS HARBOUR	285,955 90,114 56,850 36,876 290,689	2025-26 2025-26 2025-26 2025-26 2025-26		
ROBIN: From: HIGH ST To: BRIDGE BRAY: From: NORFOLK CR (EAST) To: JOYCE ST HERMANN RIECK: From: CAVENDISH PL TO: NORMAN HILL DR HERMANN RIECK: From: PLANTAIN RD To: CAVENDISH PL LAWSON: From: ORLANDO ST (EAST) To: 300.0 M NIOKA: From: TALOUMBI RD To: END	COFFS HARBOUR COFFS HARBOUR KORORA KORORA COFFS HARBOUR COFFS HARBOUR	285,955 90,114 56,850 36,876 290,689 87,705	2025-26 2025-26 2025-26 2025-26 2025-26 2025-26		
ROBIN: From: HIGH ST To: BRIDGE BRAY: From: NORFOLK CR (EAST) To: JOYCE ST HERMANN RIECK: From: CAVENDISH PL TO: NORMAN HILL DR HERMANN RIECK: From: PLANTAIN RD To: CAVENDISH PL LAWSON: From: ORLANDO ST (EAST) To: 300.0 M NIOKA: From: TALOUMBI RD To: END TOORMINA: From: MIRROOLA CR To: KINTORIE CR	COFFS HARBOUR COFFS HARBOUR KORORA KORORA COFFS HARBOUR COFFS HARBOUR TOORMINA	285,955 90,114 56,850 36,876 290,689 87,705 183,134	2025-26 2025-26 2025-26 2025-26 2025-26 2025-26 2025-26		
ROBIN: From: HIGH ST To: BRIDGE BRAY: From: NORFOLK CR (EAST) To: JOYCE ST HERMANN RIECK: From: CAVENDISH PL TO: NORMAN HILL DR HERMANN RIECK: From: PLANTAIN RD To: CAVENDISH PL LAWSON: From: ORLANDO ST (EAST) To: 300.0 M NIOKA: From: TALOUMBI RD To: END TOORMINA: From: MIRROOLA CR To: KINTORIE CR KATHERINE: From: BRAY ST To: END	COFFS HARBOUR COFFS HARBOUR KORORA KORORA COFFS HARBOUR COFFS HARBOUR TOORMINA COFFS HARBOUR	285,955 90,114 56,850 36,876 290,689 87,705 183,134 109,188	2025-26 2025-26 2025-26 2025-26 2025-26 2025-26 2025-26 2025-26		
ROBIN: From: HIGH ST To: BRIDGE BRAY: From: NORFOLK CR (EAST) To: JOYCE ST HERMANN RIECK: From: CAVENDISH PL TO: NORMAN HILL DR HERMANN RIECK: From: PLANTAIN RD To: CAVENDISH PL LAWSON: From: ORLANDO ST (EAST) To: 300.0 M NIOKA: From: TALOUMBI RD To: END TOORMINA: From: MIRROOLA CR To: KINTORIE CR KATHERINE: From: BRAY ST To: END DOUG KNIGHT: From: HOGBIN DR To: 48M	COFFS HARBOUR COFFS HARBOUR KORORA KORORA COFFS HARBOUR TOORMINA COFFS HARBOUR COFFS HARBOUR	285,955 90,114 56,850 36,876 290,689 87,705 183,134 109,188 54,483	2025-26 2025-26 2025-26 2025-26 2025-26 2025-26 2025-26 2025-26 2025-26		
ROBIN: From: HIGH ST To: BRIDGE BRAY: From: NORFOLK CR (EAST) To: JOYCE ST HERMANN RIECK: From: CAVENDISH PL TO: NORMAN HILL DR HERMANN RIECK: From: PLANTAIN RD To: CAVENDISH PL LAWSON: From: ORLANDO ST (EAST) To: 300.0 M NIOKA: From: TALOUMBI RD To: END TOORMINA: From: MIRROOLA CR To: KINTORIE CR KATHERINE: From: BRAY ST To: END DOUG KNIGHT: From: HOGBIN DR To: 48M CORNISH: From: ROBERT GARRETT ST To: START PAVERS	COFFS HARBOUR COFFS HARBOUR KORORA KORORA COFFS HARBOUR TOORMINA COFFS HARBOUR COFFS HARBOUR COFFS HARBOUR COFFS HARBOUR COFFS HARBOUR	285,955 90,114 56,850 36,876 290,689 87,705 183,134 109,188 54,483 12,306	2025-26 2025-26 2025-26 2025-26 2025-26 2025-26 2025-26 2025-26 2025-26 2025-26		
ROBIN: From: HIGH ST To: BRIDGE BRAY: From: NORFOLK CR (EAST) To: JOYCE ST HERMANN RIECK: From: CAVENDISH PL TO: NORMAN HILL DR HERMANN RIECK: From: PLANTAIN RD To: CAVENDISH PL LAWSON: From: ORLANDO ST (EAST) To: 300.0 M NIOKA: From: TALOUMBI RD To: END TOORMINA: From: MIRROOLA CR To: KINTORIE CR KATHERINE: From: BRAY ST To: END DOUG KNIGHT: From: HOGBIN DR To: 48M CORNISH: From: ROBERT GARRETT ST To: START PAVERS HARBOUR DR: FROM: R-A-B to GORDON ST	COFFS HARBOUR COFFS HARBOUR KORORA KORORA COFFS HARBOUR TOORMINA COFFS HARBOUR COFFS HARBOUR	285,955 90,114 56,850 36,876 290,689 87,705 183,134 109,188 54,483	2025-26 2025-26 2025-26 2025-26 2025-26 2025-26 2025-26 2025-26 2025-26		
ROBIN: From: HIGH ST To: BRIDGE BRAY: From: NORFOLK CR (EAST) To: JOYCE ST HERMANN RIECK: From: CAVENDISH PL TO: NORMAN HILL DR HERMANN RIECK: From: PLANTAIN RD To: CAVENDISH PL LAWSON: From: ORLANDO ST (EAST) To: 300.0 M NIOKA: From: TALOUMBI RD To: END TOORMINA: From: MIRROOLA CR To: KINTORIE CR KATHERINE: From: BRAY ST To: END DOUG KNIGHT: From: HOGBIN DR To: 48M CORNISH: From: ROBERT GARRETT ST To: START PAVERS	COFFS HARBOUR COFFS HARBOUR KORORA KORORA COFFS HARBOUR TOORMINA COFFS HARBOUR COFFS HARBOUR COFFS HARBOUR COFFS HARBOUR COFFS HARBOUR	285,955 90,114 56,850 36,876 290,689 87,705 183,134 109,188 54,483 12,306	2025-26 2025-26 2025-26 2025-26 2025-26 2025-26 2025-26 2025-26 2025-26 2025-26		
ROBIN: From: HIGH ST To: BRIDGE BRAY: From: NORFOLK CR (EAST) To: JOYCE ST HERMANN RIECK: From: CAVENDISH PL TO: NORMAN HILL DR HERMANN RIECK: From: PLANTAIN RD To: CAVENDISH PL LAWSON: From: ORLANDO ST (EAST) To: 300.0 M NIOKA: From: TALOUMBI RD To: END TOORMINA: From: MIRROOLA CR To: KINTORIE CR KATHERINE: From: BRAY ST To: END DOUG KNIGHT: From: HOGBIN DR To: 48M CORNISH: From: ROBERT GARRETT ST To: START PAVERS HARBOUR DR: FROM: R-A-B to GORDON ST BOAMBEE: FROM: START OF KERB & GUIT TO: TWENTY EIETH MEADOW: From: AZALEA AVE To: LEA CL	COFFS HARBOUR COFFS HARBOUR KORORA KORORA COFFS HARBOUR TOORMINA COFFS HARBOUR COFFS HARBOUR COFFS HARBOUR COFFS HARBOUR COFFS HARBOUR COFFS HARBOUR	285,955 90,114 56,850 36,876 290,689 87,705 183,134 109,188 54,483 12,306 133,371	2025-26 2025-26 2025-26 2025-26 2025-26 2025-26 2025-26 2025-26 2025-26 2025-26 2025-26		
ROBIN: From: HIGH ST To: BRIDGE BRAY: From: NORFOLK CR (EAST) To: JOYCE ST HERMANN RIECK: From: CAVENDISH PL TO: NORMAN HILL DB HERMANN RIECK: From: PLANTAIN RD To: CAVENDISH PL LAWSON: From: ORLANDO ST (EAST) To: 300.0 M NIOKA: From: TALOUMBI RD To: END TOORMINA: From: MIRROOLA CR To: KINTORIE CR KATHERINE: From: BRAY ST To: END DOUG KNIGHT: From: HOGBIN DR To: 48M CORNISH: From: ROBERT GARRETT ST To: START PAVERS HARBOUR DR: FROM: R-A-B to GORDON ST BUAMBEE: From: START OF KERB & GUTT TO: TWENTY EIETH MEADOW: From: AZALEA AVE To: LEA CL PARK BEACH PLAZA ENT STH: FIGHT: PARK BEACH RD TO:	COFFS HARBOUR COFFS HARBOUR KORORA KORORA COFFS HARBOUR COFFS HARBOUR TOORMINA COFFS HARBOUR COFFS HARBOUR COFFS HARBOUR COFFS HARBOUR COFFS HARBOUR SAWTELL	285,955 90,114 56,850 36,876 290,689 87,705 183,134 109,188 54,483 12,306 133,371	2025-26 2025-26 2025-26 2025-26 2025-26 2025-26 2025-26 2025-26 2025-26 2025-26 2025-26 2025-26		
ROBIN: From: HIGH ST To: BRIDGE BRAY: From: NORFOLK CR (EAST) To: JOYCE ST HERMANN RIECK: From: CAVENDISH PL TO: NORMAN HILL DR HERMANN RIECK: From: PLANTAIN RD To: CAVENDISH PL LAWSON: From: ORLANDO ST (EAST) To: 300.0 M NIOKA: From: TALOUMBI RD To: END TOORMINA: From: MIRROOLA CR To: KINTORIE CR KATHERINE: From: BRAY ST To: END DOUG KNIGHT: From: HOGBIN DR To: 48M CORNISH: From: ROBERT GARRETT ST To: START PAVERS HARBOUR DR: FROM: R-A-B to GORDON ST BOAMBEE: FROM: START OF KERB & GUIT TO: TWENTY EIETH MEADOW: From: AZALEA AVE To: LEA CL	COFFS HARBOUR COFFS HARBOUR KORORA KORORA COFFS HARBOUR COFFS HARBOUR TOORMINA COFFS HARBOUR	285,955 90,114 56,850 36,876 290,689 87,705 183,134 109,188 54,483 12,306 133,371 19,490 95,415	2025-26 2025-26 2025-26 2025-26 2025-26 2025-26 2025-26 2025-26 2025-26 2025-26 2025-26 2025-26 2025-26		
ROBIN: From: HIGH ST To: BRIDGE BRAY: From: NORFOLK CR (EAST) To: JOYCE ST HERMANN RIECK: From: CAVENDISH PL 10: NORMAN HILL DB HERMANN RIECK: From: PLANTAIN RD To: CAVENDISH PL LAWSON: From: ORLANDO ST (EAST) To: 300.0 M NIOKA: From: TALOUMBI RD To: END TOORMINA: From: MIRROOLA CR To: KINTORIE CR KATHERINE: From: BRAY ST To: END DOUG KNIGHT: From: HOGBIN DR To: 48M CORNISH: From: ROBERT GARRETT ST To: START PAVERS HARBOUR DR: FROM: R-A-B to GORDON ST BOAMBEE: FROM: START OF KERB & GUIT TO: TWENTY EIETH MEADOW: From: AZALEA AVE To: LEA CL PARK BEACH PLAZA ENT STH: FROM: PARK BEACH RD TO: END	COFFS HARBOUR COFFS HARBOUR KORORA KORORA COFFS HARBOUR COFFS HARBOUR TOORMINA COFFS HARBOUR SAWTELL COFFS HARBOUR	285,955 90,114 56,850 36,876 290,689 87,705 183,134 109,188 54,483 12,306 133,371 19,490 95,415 41,714	2025-26 2025-26 2025-26 2025-26 2025-26 2025-26 2025-26 2025-26 2025-26 2025-26 2025-26 2025-26 2025-26 2025-26		
ROBIN: From: HIGH ST To: BRIDGE BRAY: From: NORFOLK CR (EAST) To: JOYCE ST HERMANN RIECK: From: CAVENDISH PL 10: NORMAN HILL DB HERMANN RIECK: From: PLANTAIN RD To: CAVENDISH PL LAWSON: From: ORLANDO ST (EAST) To: 300.0 M NIOKA: From: TALOUMBI RD To: END TOORMINA: From: MIRROOLA CR To: KINTORIE CR KATHERINE: From: BRAY ST To: END DOUG KNIGHT: From: HOGBIN DR To: 48M CORNISH: From: ROBERT GARRETT ST To: START PAVERS HARBOUR DR: FROM: R-A-B to GORDON ST BOAMBEE: FROM: START OF KERB & GUIT TO: TWENTY EIETH MEADOW: From: AZALEA AVE To: LEA CL PARK BEACH PLAZA ENT STH: FROM: FIRST AVE	COFFS HARBOUR COFFS HARBOUR KORORA KORORA COFFS HARBOUR COFFS HARBOUR TOORMINA COFFS HARBOUR SAWTELL COFFS HARBOUR SAWTELL	285,955 90,114 56,850 36,876 290,689 87,705 183,134 109,188 54,483 12,306 133,371 19,490 95,415 41,714	2025-26 2025-26 2025-26 2025-26 2025-26 2025-26 2025-26 2025-26 2025-26 2025-26 2025-26 2025-26 2025-26 2025-26 2025-26		
ROBIN: From: HIGH ST To: BRIDGE BRAY: From: NORFOLK CR (EAST) To: JOYCE ST HERMANN RIECK: From: CAVENDISH PL TO: NORMAN HILL DB HERMANN RIECK: From: PLANTAIN RD To: CAVENDISH PL LAWSON: From: ORLANDO ST (EAST) To: 300.0 M NIOKA: From: TALOUMBI RD To: END TOORMINA: From: MIRROOLA CR To: KINTORIE CR KATHERINE: From: BRAY ST To: END DOUG KNIGHT: From: HOGBIN DR To: 48M CORNISH: From: ROBERT GARRETT ST To: START PAVERS HARBOUR DR: FROM: R-A-B to GORDON ST BOAMBEE: FROM: START OF KERB & GUIT TO: TWENTY EIETH MEADOW: From: AZALEA AVE To: LEA CL PARK BEACH PLAZA ENT STH: FROM: PARK BEACH RD TO: END SECOND: From: ELIZABETH ST To: FIRST AVE NIGHTINGALE: From: TRAFALGAR ST To: NELSON ST ONEILS: From: START DUSTSEAL TO: END DUSTSEAL	COFFS HARBOUR COFFS HARBOUR KORORA KORORA COFFS HARBOUR COFFS HARBOUR TOORMINA COFFS HARBOUR COFFS HARBOUR COFFS HARBOUR COFFS HARBOUR COFFS HARBOUR COFFS HARBOUR SAWTELL COFFS HARBOUR SAWTELL WOOLGOOLGA CORAMBA	285,955 90,114 56,850 36,876 290,689 87,705 183,134 109,188 54,483 12,306 133,371 19,490 95,415 41,714 99,416 100,994 79,732	2025-26 2025-26 2025-26 2025-26 2025-26 2025-26 2025-26 2025-26 2025-26 2025-26 2025-26 2025-26 2025-26 2025-26 2025-26 2025-26		
ROBIN: From: HIGH ST To: BRIDGE BRAY: From: NORFOLK CR (EAST) To: JOYCE ST HERMANN RIECK: From: CAVENDISH PL 10: NORMAN HILL DB HERMANN RIECK: From: PLANTAIN RD To: CAVENDISH PL LAWSON: From: ORLANDO ST (EAST) To: 300.0 M NIOKA: From: TALOUMBI RD To: END TOORMINA: From: MIRROOLA CR To: KINTORIE CR KATHERINE: From: BRAY ST To: END DOUG KNIGHT: From: HOGBIN DR To: 48M CORNISH: From: ROBERT GARRETT ST To: START PAVERS HARBOUR DR: FROM: R-A-B to GORDON ST BUAMBEE: From: START OF KERB & GUITTO: TWENTY EIETH MEADOW: From: AZALEA AVE To: LEA CL PARK BEACH PLAZA ENT STH: FROM: PARK BEACH RD TO: ENID. SECOND: From: ELIZABETH ST TO: FIRST AVE NIGHTINGALE: From: TRAFALGAR ST To: NELSON ST ONEILS: From: START DUSTSEAL JOYCE: From: JACK LADD ST To: GREEN LEA CRES (STH) LAWSUN: From: LAWSUN CRES (WEST) TO: TO: NELADD ST	COFFS HARBOUR COFFS HARBOUR KORORA KORORA COFFS HARBOUR COFFS HARBOUR TOORMINA COFFS HARBOUR COFFS HARBOUR COFFS HARBOUR COFFS HARBOUR COFFS HARBOUR SAWTELL COFFS HARBOUR SAWTELL WOOLGOOLGA CORAMBA COFFS HARBOUR	285,955 90,114 56,850 36,876 290,689 87,705 183,134 109,188 54,483 12,306 133,371 19,490 95,415 41,714 99,416 100,994 79,732 206,472	2025-26 2025-26 2025-26 2025-26 2025-26 2025-26 2025-26 2025-26 2025-26 2025-26 2025-26 2025-26 2025-26 2025-26 2025-26 2025-26 2025-26 2025-26 2025-26		
ROBIN: From: HIGH ST To: BRIDGE BRAY: From: NORFOLK CR (EAST) To: JOYCE ST HERMANN RIECK: From: CAVENDISH PL TO: NORMAN HILL DR HERMANN RIECK: From: PLANTAIN RD To: CAVENDISH PL LAWSON: From: ORLANDO ST (EAST) To: 300.0 M NIOKA: From: TALOUMBI RD To: END TOORMINA: From: MIRROOLA CR To: KINTORIE CR KATHERINE: From: BRAY ST To: END DOUG KNIGHT: From: HOGBIN DR To: 48M CORNISH: From: ROBERT GARRETT ST To: START PAVERS HARBOUR DR: FROM: R-A-B to GORDON ST BUAMBEE: From: START OF KERB & GUIT TO: TWENTY EIETH MEADOW: From: AZALEA AVE To: LEA CL PARK BEACH PLAZA ENT STH: FTOIT: PARK BEACH RD TO: END SECOND: From: ELIZABETH ST To: FIRST AVE NIGHTINGALE: From: TRAFALGAR ST To: NELSON ST ONEILS: From: START DUSTSEAL To: END DUSTSEAL JOYCE: From: JACK LADD ST To: GREEN LEA CRES (STH)	COFFS HARBOUR COFFS HARBOUR KORORA KORORA COFFS HARBOUR COFFS HARBOUR TOORMINA COFFS HARBOUR COFFS HARBOUR COFFS HARBOUR COFFS HARBOUR COFFS HARBOUR SAWTELL COFFS HARBOUR SAWTELL WOOLGOOLGA CORAMBA COFFS HARBOUR COFFS HARBOUR	285,955 90,114 56,850 36,876 290,689 87,705 183,134 109,188 54,483 12,306 133,371 19,490 95,415 41,714 99,416 100,994 79,732 206,472 280,031	2025-26 2025-26 2025-26 2025-26 2025-26 2025-26 2025-26 2025-26 2025-26 2025-26 2025-26 2025-26 2025-26 2025-26 2025-26 2025-26 2025-26 2025-26 2025-26 2025-26		
ROBIN: From: HIGH ST To: BRIDGE BRAY: From: NORFOLK CR (EAST) To: JOYCE ST HERMANN RIECK: From: CAVENDISH PL 10: NORMAN HILL DB HERMANN RIECK: From: PLANTAIN RD To: CAVENDISH PL LAWSON: From: ORLANDO ST (EAST) To: 300.0 M NIOKA: From: TALOUMBI RD To: END TOORMINA: From: MIRROOLA CR To: KINTORIE CR KATHERINE: From: BRAY ST To: END DOUG KNIGHT: From: HOGBIN DR To: 48M CORNISH: From: ROBERT GARRETT ST To: START PAVERS HARBOUR DR: FROM: R-A-B to GORDON ST BOAMBEE: FROM: START OF KERB & GUIT TO: TWENTY EIETH MEADOW: From: AZALEA AVE To: LEA CL PARK BEACH PLAZA ENT STH: FROIT: PARK BEACH RD TO: END SECOND: From: ELIZABETH ST To: FIRST AVE NIGHTINGALE: From: TRAFALGAR ST To: NELSON ST ONEILS: From: START DUSTSEAL To: END DUSTSEAL JOYCE: From: JACK LADD ST To: GREEN LEA CRES (STH) LAWSON: FROM: LAWSON CRES (WEST) TO: START OF KERB & GUITER TO: START OF	COFFS HARBOUR COFFS HARBOUR KORORA KORORA COFFS HARBOUR COFFS HARBOUR TOORMINA COFFS HARBOUR COFFS HARBOUR COFFS HARBOUR COFFS HARBOUR COFFS HARBOUR COFFS HARBOUR SAWTELL COFFS HARBOUR SAWTELL WOOLGOOLGA CORAMBA COFFS HARBOUR COFFS HARBOUR SAWTELL	285,955 90,114 56,850 36,876 290,689 87,705 183,134 109,188 54,483 12,306 133,371 19,490 95,415 41,714 99,416 100,994 79,732 206,472 280,031 26,411	2025-26 2025-26		
ROBIN: From: HIGH ST To: BRIDGE BRAY: From: NORFOLK CR (EAST) To: JOYCE ST HERMANN RIECK: From: CAVENDISH PL 10: NORMAN HILL DB HERMANN RIECK: From: PLANTAIN RD To: CAVENDISH PL LAWSON: From: ORLANDO ST (EAST) To: 300.0 M NIOKA: From: TALOUMBI RD To: END TOORMINA: From: MIRROOLA CR To: KINTORIE CR KATHERINE: From: BRAY ST To: END DOUG KNIGHT: From: HOGBIN DR To: 48M CORNISH: From: ROBERT GARRETT ST To: START PAVERS HARBOUR DR: FROM: R-A-B to GORDON ST BOAMBEE: FROM: START OF KERB & GUIT TO: TWENTY EIETH MEADOW: From: AZALEA AVE To: LEA CL PARK BEACH PLAZA ENT STH: FROIT: PARK BEACH RD TO: END SECOND: From: ELIZABETH ST To: FIRST AVE NIGHTINGALE: From: TRAFALGAR ST To: NELSON ST ONEILS: From: START DUSTSEAL To: END DUSTSEAL JOYCE: From: JACK LADD ST To: GREEN LEA CRES (STH) LAWSON: FROM: LAWSON CRES (WEST) TO: START OF KEP DIRRIGEREE: From: BANOOL ST To: GILLIBRI CR (NTH)	COFFS HARBOUR COFFS HARBOUR KORORA KORORA KORORA COFFS HARBOUR TOORMINA COFFS HARBOUR COFFS HARBOUR COFFS HARBOUR COFFS HARBOUR COFFS HARBOUR COFFS HARBOUR SAWTELL COFFS HARBOUR SAWTELL WOOLGOOLGA CORAMBA COFFS HARBOUR COFFS HARBOUR SAWTELL WOOLGOOLGA CORAMBA COFFS HARBOUR SAWTELL TOORMINA	285,955 90,114 56,850 36,876 290,689 87,705 183,134 109,188 54,483 12,306 133,371 19,490 95,415 41,714 99,416 100,994 79,732 206,472 280,031 26,411 127,350	2025-26 2025-26		
ROBIN: From: HIGH ST To: BRIDGE BRAY: From: NORFOLK CR (EAST) To: JOYCE ST HERMANN RIECK: From: CAVENDISH PL 10: NORMAN HILL DB HERMANN RIECK: From: PLANTAIN RD To: CAVENDISH PL LAWSON: From: ORLANDO ST (EAST) To: 300.0 M NIOKA: From: TALOUMBI RD To: END TOORMINA: From: MIRROOLA CR To: KINTORIE CR KATHERINE: From: BRAY ST To: END DOUG KNIGHT: From: HOGBIN DR To: 48M CORNISH: From: ROBERT GARRETT ST To: START PAVERS HARBOUR DR: FROM: R-A-B to GORDON ST BOAMBEE: FROM: START OF KERB & GUIT TO: TWENTY EIETH MEADOW: From: AZALEA AVE To: LEA CL PARK BEACH PLAZA ENT STH: FROM: PARK BEACH RD TO: ENID SECOND: From: ELIZABETH ST To: FIRST AVE NIGHTINGALE: From: TRAFALGAR ST To: NELSON ST ONEILS: From: START DUSTSEAL To: END DUSTSEAL JOYCE: From: JACK LADD ST To: GREEN LEA CRES (STH) LAWSON: From: LAWSON CRES (WEST) TO: START OF KER DIRRIGEREE: From: BANOOL ST To: GILLIBRI CR (NTH) DIRRIGEREE: From: GILLIBRI CR To: BANOOL ST	COFFS HARBOUR COFFS HARBOUR KORORA KORORA KORORA COFFS HARBOUR TOORMINA COFFS HARBOUR COFFS HARBOUR COFFS HARBOUR COFFS HARBOUR COFFS HARBOUR COFFS HARBOUR SAWTELL COFFS HARBOUR SAWTELL WOOLGOOLGA CORAMBA COFFS HARBOUR COFFS HARBOUR SAWTELL WOOLGOOLGA CORAMBA COFFS HARBOUR SAWTELL TOORMINA TOORMINA	285,955 90,114 56,850 36,876 290,689 87,705 183,134 109,188 54,483 12,306 133,371 19,490 95,415 41,714 99,416 100,994 79,732 206,472 280,031 26,411 127,350 273,801	2025-26 2025-26		
ROBIN: From: HIGH ST To: BRIDGE BRAY: From: NORFOLK CR (EAST) To: JOYCE ST HERMANN RIECK: From: CAVENDISH PL 10: NORMAN HILL DB HERMANN RIECK: From: PLANTAIN RD To: CAVENDISH PL LAWSON: From: ORLANDO ST (EAST) To: 300.0 M NIOKA: From: TALOUMBI RD To: END TOORMINA: From: MIRROOLA CR To: KINTORIE CR KATHERINE: From: BRAY ST To: END DOUG KNIGHT: From: HOGBIN DR To: 48M CORNISH: From: ROBERT GARRETT ST To: START PAVERS HARBOUR DR: FROM: R-A-B to GORDON ST BOAMBEE: FROM: START OF KERB & GUIT TO: TWENTY EIETH MEADOW: From: AZALEA AVE To: LEA CL PARK BEACH PLAZA ENT STH: FROM: PARK BEACH RD TO: ENID SECOND: From: ELIZABETH ST To: FIRST AVE NIGHTINGALE: From: TRAFALGAR ST To: NELSON ST ONEILS: From: START DUSTSEAL To: END DUSTSEAL JOYCE: From: JACK LADD ST To: GREEN LEA CRES (STH) LAWSON: From: LAWSON CRES (WEST) TO: START OF KER DIRRIGEREE: From: BANOOL ST To: GILLIBRI CR (NTH) DIRRIGEREE: From: DIRRIGEREE CR (EAST) To: END	COFFS HARBOUR COFFS HARBOUR KORORA KORORA KORORA COFFS HARBOUR TOORMINA COFFS HARBOUR COFFS HARBOUR COFFS HARBOUR COFFS HARBOUR COFFS HARBOUR COFFS HARBOUR SAWTELL COFFS HARBOUR COFFS HARBOUR COFFS HARBOUR COFFS HARBOUR SAWTELL WOOLGOOLGA CORAMBA COFFS HARBOUR COFFS HARBOUR SAWTELL TOORMINA TOORMINA	285,955 90,114 56,850 36,876 290,689 87,705 183,134 109,188 54,483 12,306 133,371 19,490 95,415 41,714 99,416 100,994 79,732 206,472 280,031 26,411 127,350 273,801 44,572	2025-26 2025-26		
ROBIN: From: HIGH ST To: BRIDGE BRAY: From: NORFOLK CR (EAST) To: JOYCE ST HERMANN RIECK: From: CAVENDISH PL 10: NORMAN HILL DB HERMANN RIECK: From: PLANTAIN RD To: CAVENDISH PL LAWSON: From: ORLANDO ST (EAST) To: 300.0 M NIOKA: From: TALOUMBI RD To: END TOORMINA: From: MIRROOLA CR To: KINTORIE CR KATHERINE: From: BRAY ST To: END DOUG KNIGHT: From: HOGBIN DR To: 48M CORNISH: From: ROBERT GARRETT ST To: START PAVERS HARBOUR DR: FROM: R-A-B to GORDON ST BOAMBEE: FROM: START OF KERB & GUIT TO: TWENTY EIETH MEADOW: From: AZALEA AVE To: LEA CL PARK BEACH PLAZA ENT STH: FROM: PARK BEACH RD TO: END SECOND: From: ELIZABETH ST To: FIRST AVE NIGHTINGALE: From: TRAFALGAR ST To: NELSON ST ONEILS: From: START DUSTSEAL To: END DUSTSEAL JOYCE: From: JACK LADD ST To: GREEN LEA CRES (STH) LAWSON: From: LAWSON CRES (WEST) TO: START OF KER DIRRIGEREE: From: BANOOL ST To: GILLIBRI CR (NTH) DIRRIGEREE: From: GILLIBRI CR To: BANOOL ST	COFFS HARBOUR COFFS HARBOUR KORORA KORORA KORORA COFFS HARBOUR TOORMINA COFFS HARBOUR COFFS HARBOUR COFFS HARBOUR COFFS HARBOUR COFFS HARBOUR COFFS HARBOUR SAWTELL COFFS HARBOUR SAWTELL WOOLGOOLGA CORAMBA COFFS HARBOUR COFFS HARBOUR SAWTELL WOOLGOOLGA CORAMBA COFFS HARBOUR SAWTELL TOORMINA TOORMINA	285,955 90,114 56,850 36,876 290,689 87,705 183,134 109,188 54,483 12,306 133,371 19,490 95,415 41,714 99,416 100,994 79,732 206,472 280,031 26,411 127,350 273,801	2025-26 2025-26		
ROBIN: From: HIGH ST To: BRIDGE BRAY: From: NORFOLK CR (EAST) To: JOYCE ST HERMANN RIECK: From: CAVENDISH PL 10: NORMAN HILL DB HERMANN RIECK: From: PLANTAIN RD To: CAVENDISH PL LAWSON: From: ORLANDO ST (EAST) To: 300.0 M NIOKA: From: TALOUMBI RD To: END TOORMINA: From: MIRROOLA CR To: KINTORIE CR KATHERINE: From: BRAY ST To: END DOUG KNIGHT: From: HOGBIN DR To: 48M CORNISH: From: ROBERT GARRETT ST To: START PAVERS HARBOUR DR: FROM: R-A-B to GORDON ST BOAMBEE: FROM: START OF KERB & GUIT TO: TWENTY EIETH MEADOW: From: AZALEA AVE To: LEA CL PARK BEACH PLAZA ENT STH: FROM: PARK BEACH RD TO: ENID SECOND: From: ELIZABETH ST To: FIRST AVE NIGHTINGALE: From: TRAFALGAR ST To: NELSON ST ONEILS: From: START DUSTSEAL To: END DUSTSEAL JOYCE: From: JACK LADD ST To: GREEN LEA CRES (STH) LAWSON: From: LAWSON CRES (WEST) TO: START OF KER DIRRIGEREE: From: BANOOL ST To: GILLIBRI CR (NTH) DIRRIGEREE: From: DIRRIGEREE CR (EAST) To: END	COFFS HARBOUR COFFS HARBOUR KORORA KORORA KORORA COFFS HARBOUR TOORMINA COFFS HARBOUR COFFS HARBOUR COFFS HARBOUR COFFS HARBOUR COFFS HARBOUR COFFS HARBOUR SAWTELL COFFS HARBOUR COFFS HARBOUR COFFS HARBOUR COFFS HARBOUR SAWTELL WOOLGOOLGA CORAMBA COFFS HARBOUR COFFS HARBOUR SAWTELL TOORMINA TOORMINA	285,955 90,114 56,850 36,876 290,689 87,705 183,134 109,188 54,483 12,306 133,371 19,490 95,415 41,714 99,416 100,994 79,732 206,472 280,031 26,411 127,350 273,801 44,572	2025-26 2025-26		
ROBIN: From: HIGH ST To: BRIDGE BRAY: From: NORFOLK CR (EAST) To: JOYCE ST HERMANN RIECK: From: CAVENDISH PL 10: NORMAN HILL DB HERMANN RIECK: From: PLANTAIN RD To: CAVENDISH PL LAWSON: From: ORLANDO ST (EAST) To: 300.0 M NIOKA: From: TALOUMBI RD To: END TOORMINA: From: MIRROOLA CR To: KINTORIE CR KATHERINE: From: BRAY ST To: END DOUG KNIGHT: From: HOGBIN DR To: 48M CORNISH: From: ROBERT GARRETT ST To: START PAVERS HARBOUR DR: FROM: R-A-B to GORDON ST BOAMBEE: From: START OF KERB & GUIT TO: TWENTY EIETH MEADOW: From: AZALEA AVE To: LEA CL PARK BEACH PLAZA ENT STH: FROM: PARK BEACH RD TO: END SECOND: From: ELIZABETH ST To: FIRST AVE NIGHTINGALE: From: TRAFALGAR ST To: NELSON ST ONEILS: From: START DUSTSEAL TO: END DUSTSEAL JOYCE: From: JACK LADD ST To: GREEN LEA CRES (STH) LAWSON: FROM: LAWSON CRES (WEST) TO: START OF KED DIRRIGEREE: From: BANOOL ST To: GILLIBRI CR (NTH) DIRRIGEREE: From: DIRRIGEREE CR (EAST) To: END	COFFS HARBOUR COFFS HARBOUR KORORA KORORA COFFS HARBOUR COFFS HARBOUR TOORMINA COFFS HARBOUR COFFS HARBOUR COFFS HARBOUR COFFS HARBOUR COFFS HARBOUR SAWTELL WOOLGOOLGA CORAMBA COFFS HARBOUR COFFS HARBOUR SAWTELL WOOLGOOLGA TOORMINA TOORMINA TOORMINA TOORMINA	285,955 90,114 56,850 36,876 290,689 87,705 183,134 109,188 54,483 12,306 133,371 19,490 95,415 41,714 99,416 100,994 79,732 206,472 280,031 26,411 127,350 273,801 44,572 119,183	2025-26 2025-26		
ROBIN: From: HIGH ST To: BRIDGE BRAY: From: NORFOLK CR (EAST) To: JOYCE ST HERMANN RIECK: From: CAVENDISH PL 10: NORMAN HILL DB HERMANN RIECK: From: PLANTAIN RD To: CAVENDISH PL LAWSON: From: ORLANDO ST (EAST) To: 300.0 M NIOKA: From: TALOUMBI RD To: END TOORMINA: From: MIRROOLA CR To: KINTORIE CR KATHERINE: From: BRAY ST To: END DOUG KNIGHT: From: HOGBIN DR To: 48M CORNISH: From: ROBERT GARRETT ST To: START PAVERS HARBOUR DR: FROM: R-A-B to GORDON ST BOAMBEE: From: START OF KERB & GUIT TO: TWENTY EIETH MEADOW: From: AZALEA AVE To: LEA CL PARK BEACH PLAZA ENT STH: FROM: PARK BEACH RD TO: END SECOND: From: ELIZABETH ST To: FIRST AVE NIGHTINGALE: From: TRAFALGAR ST To: NELSON ST ONEILS: From: START DUSTSEAL TO: END DUSTSEAL JOYCE: From: JACK LADD ST To: GREEN LEA CRES (STH) LAWSON: From: LAWSON CRES (WEST) TO: START OF KER DIRRIGEREE: From: BANOOL ST To: GILLIBRI CR (NTH) DIRRIGEREE: From: BIREWIS CL To: END HEADLAND: From: BREWIS CL To: END HEADLAND: From: BREWIS CL To: END	COFFS HARBOUR COFFS HARBOUR KORORA KORORA COFFS HARBOUR COFFS HARBOUR TOORMINA COFFS HARBOUR COFFS HARBOUR COFFS HARBOUR COFFS HARBOUR COFFS HARBOUR SAWTELL WOOLGOOLGA CORAMBA COFFS HARBOUR COFFS HARBOUR SAWTELL WOOLGOOLGA TOORMINA TOORMINA TOORMINA TOORMINA SAPPHIRE	285,955 90,114 56,850 36,876 290,689 87,705 183,134 109,188 54,483 12,306 133,371 19,490 95,415 41,714 99,416 100,994 79,732 206,472 280,031 26,411 127,350 273,801 44,572 119,183 143,960	2025-26 2025-26		
ROBIN: From: HIGH ST To: BRIDGE BRAY: From: NORFOLK CR (EAST) To: JOYCE ST HERMANN RIECK: From: CAVENDISH PL TO: NORMAN HILL DB HERMANN RIECK: From: PLANTAIN RD To: CAVENDISH PL LAWSON: From: ORLANDO ST (EAST) To: 300.0 M NIOKA: From: TALOUMBI RD To: END TOORMINA: From: MIRROOLA CR To: KINTORIE CR KATHERINE: From: BRAY ST To: END DOUG KNIGHT: From: HOGBIN DR To: 48M CORNISH: From: ROBERT GARRETT ST To: START PAVERS HARBOUR DR: FROM: R-A-B to GORDON ST BOAMBEE: From: START OF KERB & GUIT TO: TWENTY EIETH MEADOW: From: AZALEA AVE To: LEA CL PARK BEACH PLAZA ENT STH: FROMI: PARK BEACH RD TO: ENID. SECOND: From: ELIZABETH ST To: FIRST AVE NIGHTINGALE: From: TRAFALGAR ST To: NELSON ST ONEILS: From: START DUSTSEAL To: END DUSTSEAL JOYCE: From: JACK LADD ST To: GREEN LEA CRES (STH) LAWSON: FROM: LAWSON CRES (WEST) TO: ORLANDO ST BOAMBEE: FROM: BANOOL ST To: GILLIBRI CR (NTH) DIRRIGEREE: From: BANOOL ST To: BANOOL ST GILLIBRI: From: DIRRIGEREE CR (EAST) To: END GRAFF: From: BREWIS CL To: END HEADLAND: From: ELOUERA DR To: TWEED CL KARUAH: From: TWEED CL To: NAMBUCCA AVE	COFFS HARBOUR COFFS HARBOUR KORORA KORORA COFFS HARBOUR COFFS HARBOUR TOORMINA COFFS HARBOUR COFFS HARBOUR COFFS HARBOUR COFFS HARBOUR COFFS HARBOUR COFFS HARBOUR SAWTELL COFFS HARBOUR COFFS HARBOUR COFFS HARBOUR SAWTELL WOOLGOOLGA CORAMBA COFFS HARBOUR SAWTELL TOORMINA TOORMINA TOORMINA TOORMINA SAPPHIRE COFFS HARBOUR	285,955 90,114 56,850 36,876 290,689 87,705 183,134 109,188 54,483 12,306 133,371 19,490 95,415 41,714 99,416 100,994 79,732 206,472 280,031 26,411 127,350 273,801 44,572 119,183 143,960 98,613	2025-26 2025-26		
ROBIN: From: HIGH ST To: BRIDGE BRAY: From: NORFOLK CR (EAST) To: JOYCE ST HERMANN RIECK: From: CAVENDISH PL 10: NORMAN HILL DB LAWSON: From: ORLANDO ST (EAST) To: 300.0 M NIOKA: From: TALOUMBI RD To: END TOORMINA: From: MIRROOLA CR To: KINTORIE CR KATHERINE: From: BRAY ST To: END DOUG KNIGHT: From: HOGBIN DR To: 48M CORNISH: From: ROBERT GARRETT ST To: START PAVERS HARBOUR DR: FROM: R-A-B to GORDON ST BUAMBEE: From: START OF KERB & GUITTO: TWENTY EIETH MEADOW: From: AZALEA AVE To: LEA CL PARK BEACH PLAZA ENT STH: FROIT: PARK BEACH RD TO: END JOYCE: From: START DUSTSEAL TO: END DUSTSEAL JOYCE: From: JACK LADD ST TO: GREEN LEA CRES (STH) LAWSON: FROM: ASALEA AVE TO: GREEN LEA CRES (STH) LAWSON: FROM: ASALEA CRES (WEST) TO: OKLANDO ST ONEILS: From: GILLIBRI CR TO: BANOOL ST GILLIBRI: From: BANOOL ST TO: GILLIBRI CR (NTH) DIRRIGEREE: From: GILLIBRI CR TO: BANOOL ST GILLIBRI: From: DIRRIGEREE CR (EAST) TO: END KARUAH: From: BREWIS CL TO: END KARUAH: From: MANNING AVE TO: TWEED CL KARUAH: From: TWEED CL TO: NAMBUCCA AVE TOTAL FOR 2025-26 NOCKMANN HILL: FROIT: GROSS MICHEL RD TO: RESERVE	COFFS HARBOUR COFFS HARBOUR KORORA KORORA COFFS HARBOUR COFFS HARBOUR TOORMINA COFFS HARBOUR COFFS HARBOUR COFFS HARBOUR COFFS HARBOUR COFFS HARBOUR COFFS HARBOUR SAWTELL COFFS HARBOUR COFFS HARBOUR COFFS HARBOUR SAWTELL WOOLGOOLGA CORAMBA COFFS HARBOUR SAWTELL TOORMINA TOORMINA TOORMINA TOORMINA SAPPHIRE COFFS HARBOUR	285,955 90,114 56,850 36,876 290,689 87,705 183,134 109,188 54,483 12,306 133,371 19,490 95,415 41,714 99,416 100,994 79,732 206,472 280,031 26,411 127,350 273,801 44,572 119,183 143,960 98,613 62,623	2025-26 2025-26	Year 13	\$71.29
ROBIN: From: HIGH ST To: BRIDGE BRAY: From: NORFOLK CR (EAST) To: JOYCE ST HERMANN RIECK: From: CAVENDISH PL TO: NORMAN HILL DB HERMANN RIECK: From: PLANTAIN RD To: CAVENDISH PL LAWSON: From: ORLANDO ST (EAST) To: 300.0 M NIOKA: From: TALOUMBI RD To: END TOORMINA: From: MIRROOLA CR To: KINTORIE CR KATHERINE: From: BRAY ST To: END DOUG KNIGHT: From: HOGBIN DR To: 48M CORNISH: From: ROBERT GARRETT ST To: START PAVERS HARBOUR DR: FROM: R-A-B to GORDON ST BOAMBEE: From: START OF KERB & GUIT TO: TWENTY EIETH MEADOW: From: AZALEA AVE To: LEA CL PARK BEACH PLAZA ENT STH: FROMI: PARK BEACH RD TO: ENID. SECOND: From: ELIZABETH ST To: FIRST AVE NIGHTINGALE: From: TRAFALGAR ST To: NELSON ST ONEILS: From: START DUSTSEAL To: END DUSTSEAL JOYCE: From: JACK LADD ST To: GREEN LEA CRES (STH) LAWSON: FROM: LAWSON CRES (WEST) TO: ORLANDO ST BOAMBEE: FROM: BANOOL ST To: GILLIBRI CR (NTH) DIRRIGEREE: From: BANOOL ST To: BANOOL ST GILLIBRI: From: DIRRIGEREE CR (EAST) To: END GRAFF: From: BREWIS CL To: END HEADLAND: From: ELOUERA DR To: TWEED CL KARUAH: From: TWEED CL To: NAMBUCCA AVE	COFFS HARBOUR COFFS HARBOUR KORORA KORORA COFFS HARBOUR COFFS HARBOUR TOORMINA COFFS HARBOUR COFFS HARBOUR COFFS HARBOUR COFFS HARBOUR COFFS HARBOUR SAWTELL COFFS HARBOUR COFFS HARBOUR SAWTELL WOOLGOOLGA CORAMBA COFFS HARBOUR SAWTELL TOORMINA TOORMINA TOORMINA TOORMINA SAPPHIRE COFFS HARBOUR	285,955 90,114 56,850 36,876 290,689 87,705 183,134 109,188 54,483 12,306 133,371 19,490 95,415 41,714 99,416 100,994 79,732 206,472 280,031 26,411 127,350 273,801 44,572 119,183 143,960 98,613 62,623 3,927,826	2025-26 2025-26	Year 13	\$71.29
ROBIN: From: HIGH ST To: BRIDGE BRAY: From: NORFOLK CR (EAST) To: JOYCE ST HERMANN RIECK: From: CAVENDISH PL 10: NORMAN HILL DB HERMANN RIECK: From: PLANTAIN RD To: CAVENDISH PL LAWSON: From: ORLANDO ST (EAST) To: 300.0 M NIOKA: From: TALOUMBI RD To: END TOORMINA: From: MIRROOLA CR To: KINTORIE CR KATHERINE: From: BRAY ST To: END DOUG KNIGHT: From: HOGBIN DR To: 48M CORNISH: From: ROBERT GARRETT ST To: START PAVERS HARBOUR DR: FROM: R-A-B to GORDON ST BOAMBEE: From: START OF KERB & GUIT TO: TWENTY EIETH MEADOW: From: AZALEA AVE To: LEA CL PARK BEACH PLAZA ENT STH: FROM: PARK BEACH RD TO: END. SECOND: From: ELIZABETH ST To: FIRST AVE NIGHTINGALE: From: TRAFALGAR ST To: NELSON ST ONEILS: From: START DUSTSEAL JOYCE: From: JACK LADD ST To: GREEN LEA CRES (STH) LAWSUN: From: LAWSUN CRES (WEST) TO: CRLANDO ST MIRIGEREE: From: BANOOL ST To: GILLIBRI CR (NTH) DIRRIGEREE: From: BIRRIGEREE CR (EAST) To: END GRAFF: From: BREWIS CL To: END HEADLAND: From: ELOUERA DR To: TWEED CL KARUAH: From: TWEED CL To: NAMBUCCA AVE TOTAL FOR 2025-26 NORMAN HILL: FROM: GROSS MICHEL RD TO: END WALLIS: From: HULBERTS RD To: END	COFFS HARBOUR COFFS HARBOUR KORORA KORORA COFFS HARBOUR COFFS HARBOUR TOORMINA COFFS HARBOUR COFFS HARBOUR COFFS HARBOUR COFFS HARBOUR COFFS HARBOUR SAWTELL COFFS HARBOUR SAWTELL WOOLGOOLGA CORAMBA COFFS HARBOUR SAWTELL TOORMINA TOORMINA TOORMINA TOORMINA SAPPHIRE COFFS HARBOUR	285,955 90,114 56,850 36,876 290,689 87,705 183,134 109,188 54,483 12,306 133,371 19,490 95,415 41,714 99,416 100,994 79,732 206,472 280,031 26,411 127,350 273,801 44,572 119,183 143,960 98,613 62,623 3,927,826 40,549 145,855	2025-26 2025-26	Year 13	\$71.29
ROBIN: From: HIGH ST To: BRIDGE BRAY: From: NORFOLK CR (EAST) To: JOYCE ST HERMANN RIECK: From: CAVENDISH PL 10: NORMAN HILL DB HERMANN RIECK: From: PLANTAIN RD To: CAVENDISH PL LAWSON: From: ORLANDO ST (EAST) To: 300.0 M NIOKA: From: TALOUMBI RD To: END TOORMINA: From: MIRROOLA CR To: KINTORIE CR KATHERINE: From: BRAY ST To: END DOUG KNIGHT: From: HOGBIN DR To: 48M CORNISH: From: ROBERT GARRETT ST To: START PAVERS HARBOUR DR: FROM: R-A-B to GORDON ST BOAMBEE: From: START OF KERB & GUIT TO: TWENTY EIETH MEADOW: From: AZALEA AVE To: LEA CL PARK BEACH PLAZA ENTISTH: FROM: PARK BEACH RD TO: END SECOND: From: ELIZABETH ST To: FIRST AVE NIGHTINGALE: From: TRAFALGAR ST To: NELSON ST ONEILS: From: START DUSTSEAL TO: END DUSTSEAL JOYCE: From: JACK LADD ST To: GREEN LEA CRES (STH) LAWSON: From: LAWSON CRES (WEST) TO: CRLANDO ST GILLIBRI: From: BANOOL ST To: GILLIBRI CR (NTH) DIRRIGEREE: From: BIRRIGEREE CR (EAST) To: END GRAFF: From: BREWIS CL To: END HEADLAND: From: ELOUERA DR To: TWEED CL KARUAH: From: TWEED CL To: NAMBUCCA AVE TOTAL FOR 2025-26 NORILIS: From: HULBERTS RD To: END ALLEENA: From: HULBERTS RD To: END	COFFS HARBOUR COFFS HARBOUR KORORA KORORA COFFS HARBOUR COFFS HARBOUR TOORMINA COFFS HARBOUR COFFS HARBOUR COFFS HARBOUR COFFS HARBOUR COFFS HARBOUR SAWTELL COFFS HARBOUR COFFS HARBOUR SAWTELL WOOLGOOLGA CORAMBA COFFS HARBOUR SAWTELL TOORMINA TOORMINA TOORMINA COFFS HARBOUR	285,955 90,114 56,850 36,876 290,689 87,705 183,134 109,188 54,483 12,306 133,371 19,490 95,415 41,714 99,416 100,994 79,732 206,472 280,031 26,411 127,350 273,801 44,572 119,183 143,960 98,613 62,623 3,927,826 40,549 145,855 53,751	2025-26 2025-26	Year 13	\$71.29
ROBIN: From: HIGH ST To: BRIDGE BRAY: From: NORFOLK CR (EAST) To: JOYCE ST HERMANN RIECK: From: CAVENDISH PL 10: NORMAN HILL DB HERMANN RIECK: From: PLANTAIN RD To: CAVENDISH PL LAWSON: From: ORLANDO ST (EAST) To: 300.0 M NIOKA: From: TALOUMBI RD To: END TOORMINA: From: MIRROOLA CR To: KINTORIE CR KATHERINE: From: BRAY ST To: END DOUG KNIGHT: From: HOGBIN DR To: 48M CORNISH: From: ROBERT GARRETT ST To: START PAVERS HARBOUR DR: FROM: R-A-B to GORDON ST BOAMBEE: From: START OF KERB & GUIT TO: TWENTY EIETH MEADOW: From: AZALEA AVE To: LEA CL PARK BEACH PLAZA ENT STH: FROM: PARK BEACH RD TO: END. SECOND: From: ELIZABETH ST To: FIRST AVE NIGHTINGALE: From: TRAFALGAR ST To: NELSON ST ONEILS: From: START DUSTSEAL JOYCE: From: JACK LADD ST To: GREEN LEA CRES (STH) LAWSUN: From: LAWSUN CRES (WEST) TO: CRLANDO ST MIRIGEREE: From: BANOOL ST To: GILLIBRI CR (NTH) DIRRIGEREE: From: BIRRIGEREE CR (EAST) To: END GRAFF: From: BREWIS CL To: END HEADLAND: From: ELOUERA DR To: TWEED CL KARUAH: From: TWEED CL To: NAMBUCCA AVE TOTAL FOR 2025-26 NORMAN HILL: FROM: GROSS MICHEL RD TO: END WALLIS: From: HULBERTS RD To: END	COFFS HARBOUR COFFS HARBOUR KORORA KORORA COFFS HARBOUR COFFS HARBOUR TOORMINA COFFS HARBOUR COFFS HARBOUR COFFS HARBOUR COFFS HARBOUR COFFS HARBOUR SAWTELL COFFS HARBOUR SAWTELL WOOLGOOLGA CORAMBA COFFS HARBOUR SAWTELL TOORMINA TOORMINA TOORMINA TOORMINA COFFS HARBOUR	285,955 90,114 56,850 36,876 290,689 87,705 183,134 109,188 54,483 12,306 133,371 19,490 95,415 41,714 99,416 100,994 79,732 206,472 280,031 26,411 127,350 273,801 44,572 119,183 143,960 98,613 62,623 3,927,826 40,549 145,855	2025-26 2025-26	Year 13	\$71.29

POLARIS: From: APOLLO DR TO: END POLARIS: From: SPETERSON RD TO: PITT SOUARE (NORTH) COFFS HARB COLLISON: From: SLED DR TO: END COFFS HARB COLLISON: From: SLED DR TO: END COFFS HARB COFFS HARB RODIE: From: SLD OF KERB & GUTTER TO: GLYNN ST COFFS HARB PALM: From: VALLEY ST TO: END OF RD VALLEY: From: 54.2 TO: RIDGE ST BENNETTS: From: CORAMBA RD TO: 100 COFFS HARB	ACH 74,120 27,435 74,580 182,400 66,670 GA 65,520 30UR 74,000 CH 414,000 CH 36,935 EACH 122,320 149,910 BOUR 198,320 BOUR 92,130 GA 69,600 BOUR 131,250 35,260 BOUR 344,350 BOUR 344,350 BOUR 344,350 BOUR 344,800
POLARIS: From: APOLLO DR To: END PITT: From: PETERSON RD To: PITT SQUARE (NORTH) COFFS HARB BRODIE: From: SED OF KERB & GUTTER TO: GLYNN ST COFFS HARB BRODIE: From: SUALLEY ST TO: END OF RD VALLEY: From: 54.2 To: END OF RD VALLEY: From: 54.2 To: RIDGE ST BENNETTS: From: CORAMBA RD To: 100 GRAHAM: From: GRAHAM DR To: 100 GRAHAM: From: GRAHAM DR To: TOOM MORGANS: From: GRAHAM DR To: TOOM MORGANS: From: GRAHAM DR To: TOOM HASKINS LANE: From: SAFETY BEACH AVE To: PANORAMA PDE TOTAL FOR 2026-27 MOONEE: From: HIGHS TT O: SCARBA ST NILE: From: MOORE ST To: SCARBA ST NILE: From: MOORE ST To: JARRETT ST COFFS HARB PANDAMS: From: BRUHADRY ST TO: RONDOM SANDY BEAC MOONEE: From: TURPENTINE AVE TO: END SANDY BEAC BEACH: From: BEUNDARY ST TO: FANOCHAMA PDE TOTAL FOR 2026-27 MOONEE: From: HIGHS TT O: SCARBA ST NILE: From: MOORE ST TO: JARRETT ST COFFS HARB NILE: From: TURPENTINE AVE TO: END SANDY BEAC BEACH: From: BEUNDARY ST TO: FANOCHAMA PDE LIZABETH: From: BEUNDARY ST TO: FANOCHAMA MOONEE BEACH: From: BEUNDARY ST TO: FANOCHAMA MOONEE LIZABETH: From: BEUNDARY ST TO: FANOCHAMA MOONEE LIZABETH: From: SHOON AVE TO: ELEVENTH AVE MOONEE SAPPHIRE KIDD: From: SECOND AVE TO: ELEVENTH AVE MOOLGOOLG SCHAFER: From: LAWSON ST TO: CUL DE SAC RED ROCK MOUNT BROWNE: From: LAWSON ST TO: CUL DE SAC RED ROCK MOUNT BROWNE: From: LAWSON ST TO: CUL DE SAC RED ROCK MOUNT BROWNE: From: CURBON DE SAC MOUNT BROWNE: From: CURBON DE SAC MOUNT BROWNE: From: SHOON DE SAC MOUNT BROWNE: From: CURBON DE SAC MOUNT BROWNE: From: SHOON DE SAC MOUNT BROWNE: From: CURBON DE SAC MOONEE MARKETT SAC MOONEE MOORGE MOONEE MOORGE MOON	ACH 74,120 27,435 74,580 182,400 66,670 GA 65,520 30UR 74,000 CH 414,000 CH 36,935 EACH 122,320 149,910 BOUR 198,320 BOUR 92,130 GOUR 92,130 GOUR 131,250 GOUR 344,350 BOUR 344,350 BOUR 344,350
POLARIS: From: APOLLO DR TO: END PITT: From: PETERSON RD TO: PITT SQUARE (NORTH) COFFS HARB BRODIE: From: SLES DR TO: END BRODIE: From: SLOP KERB & GUTTER TO: GLYNN ST COFFS HARB BRODIE: From: SUALLEY ST TO: END OF RD VALLEY: From: 54.2 TO: END OF RD VALLEY: From: 54.2 TO: RIDGE ST BENNETTS: From: CORAMBA RD TO: 100 COFFS HARB ROGRAHAM: From: SLH. 10 NTH TO: JUMOND HEAD DR MORGANS: From: GRAHAM DR TO: 700M MARGANS: From: SHESON ST TO: GORDON ST WOOLGOOLG LAKE VIEW: From: SAFETY BEACH AVE TO: PANORAMA PDE NTH BEACHE TOTAL FOR 2026-27 MOONEE: From: HIGH ST TO: SCARBA ST NILE: From: MOORE ST TO: JARRETT ST COFFS HARB NILE: From: BOUNDARY ST TO: FRUETT ST LOWER BUCCA: From: 3470 TO: 3988 MOONEE DIAMOND HEAD: From: MAPLE RD TO: IRONBARK AVE ELIZABETH: From: BELLGROVE ST TO: ELEVENTH AVE BEACH: From: SHOUNDARY ST TO: ELEVENTH AVE BEACH: From: SELLGROVE ST TO: ELEVENTH AVE FADALWAND: FROM: SAFETHUR ST TO: SEACH RD KIDD: From: SECOND AVE TO: ELEVENTH AVE SAMPELLE FORD: SAPPHIRE KIDD: From: LAWSON ST TO: GORDON ST KARANGI PARK BEACH: From: BALLGROVE ST TO: ELEVENTH AVE SAPPHIRE KIDD: From: CARTHUR ST TO: SALEXANDER ST WOOLGOOLG MOONEE: From: SHOON ST TO: GORDON ST KARANGI PARK BEACH: From: BALLGROVE ST TO: ELEVENTH AVE SAPPHIRE KIDD: From: CARLA ST TO: GORDON ST KARANGI PARK BEACH: From: ARTHUR ST TO: ALEXANDER ST WOOLGOOLG MOUNT BROWNE: From: LAWSON ST TO: CUL DE SAC MOUNT BROWNE: From: LAWSON ST TO: CUL DE SAC MOUNT BROWNE: From: CARLA ST TO: GORDON ST COFFS HARB ROGRAMA: From: EARL ST TO: GORDON ST COFFS HARB BALLEY: From: CORTE ST TO: MARTIN ST ROGRAMA: From: BALL ST TO: SORDON ST COFFS HARB COFFS	ACH 74,120 27,435 74,580 182,400 66,670 GA 65,520 30UR 74,000 CH 414,000 CH 36,935 CACH 122,320 149,910 BOUR 198,320 80UR 92,130 GOUR 92,130 GOUR 131,250 GOUR 35,260 GOUR 344,350
POLARIS: From: APOLLO DR TO: END PITT: From: PETERSON RD TO: PITT SQUARE (NORTH) COFFS HARB BRODIE: From: SLEO RD TO: END BRODIE: From: SLEO RD TO: END COFFS HARB BRODIE: From: SLO OF KERB & GUTTER TO: GLYNN ST COFFS HARB ROLLEY: From: 54.2 To: END OF RD VALLEY: From: 54.2 To: RIDGE ST BENNETTS: From: CORAMBA RD TO: 100 GRAHAM: From: CORAMBA RD TO: 100 GRAHAM: From: SH.10 NTH TO: DIAMOND HEAD DR MORGANS: From: GRAHAM DR TO: 700M MASKINS LANE: From: NELSON ST TO: GORDON ST WOOLGOOLG LAKE VIEW: From: SAFETY BEACH AVE TO: PANORAMA PDE TOTAL FOR 2026-27 MOONNEE: From: HIGHS ST TO: SCARBA ST NILE: From: MOORE ST TO: JARRETT ST COFFS HARB NILE: From: MOORE ST TO: JARRETT ST COFFS HARB NILE: From: BOUNDARY ST TO: FAWCETT ST LOWER BUCCA: From: 3470 TO: 3988 MOONEE DIAMOND HEAD: From: BHAPLE RD TO: RICKNESS AWTELL HEADLAND: From: SELIGROVE ST TO: ELEVENTH AVE BEADLAND: From: SELIGROVE ST TO: ELEVENTH AVE HEADLAND: From: SELORD AVE TO: ELEVENTH AVE HEADLAND: From: SELOND AVE TO: BEACH RD SAPPHIRE KIDD: From: SECOND AVE TO: BEACH RD SAPPHIRE KIDD: From: SECOND AVE TO: GORDON ST COFFS HARB MOONEE: From: LAWSON ST TO: GUENONS RD NITE ROWNE SECOND AVE TO: LOS SAC MOUNT BROWNE: From: (JABOH CL) 1240 TO: 1780 RAHAM: From: DIAMOND HEAD RT O: JOHNSONS RD NITE LANE: From: LAWSON ST TO: GORDON ST COFFS HARB AND SEACH PARK BEACH: From: BARK BEACH PLAZA ENT TO: BURKE ST GRAHAM: From: DIAMOND HEAD RD TO: JOHNSONS RD NITE LANE: From: GRAHAM END SAPPHIRE BALLEY: From: CORFE ST TO: MACRES AVE COFFS HARB NOONEE: From: CORFE ST TO: MACRES AVE COFFS HARB ROONEE: From: HORDON ST COFFS HARB MOONEE BARKS: FROM: LAWSON ST TO: CILLEDES AC RED ROCK MOUNT BROWNE: From: SCOOD SAMP RED ROCK	ACH 74,120 27,435 74,580 182,400 66,670 GA 65,520 30UR 354,460 CH 414,000 CH 36,935 EACH 122,320 149,910 30UR 198,320 80UR 92,130 30UR 92,130 30UR 92,130 30UR 93,5260
POLARIS: From: APOLLO DR TO: END PITT: From: PETERSON RD TO: PITT SQUARE (NORTH) COFFS HARB BRODIE: From: END OF KERB & GUTTER TO: GLYNN ST COFFS HARB BRODIE: From: SNL OF KERB & GUTTER TO: GLYNN ST COFFS HARB BRODIE: From: SNL OF KERB & GUTTER TO: GLYNN ST COFFS HARB BRODIE: From: SNL OF KERB & GUTTER TO: GLYNN ST COFFS HARB BRODIE: From: SALE YST TO: END OF RD VALLEY: From: 54.2 TO: RIDGE ST ENNETTS: From: CORAMBA RD TO: 100 COFFS HARB BRONETTS: From: CORAMBA RD TO: 100 GRAHAM: From: S.H. 10 NTH TO: DIAMOND HEAD DR SANDY BEAG MORGANS: From: SGRAHAM DR TO: 700M MORGANS: From: SAFETY BEACH AVE TO: PANORAMA PDE TOTAL FOR 2028-27 MOONEE: From: HIGH ST TO: SCARBA ST COFFS HARB BRAKSIA: From: TURPENTINE AVE TO: END BEACH: From: BOUNDARY ST TO: FAWCETT ST GOFFS HARB BANKSIA: From: TURPENTINE AVE TO: END BEACH: From: BOUNDARY ST TO: FAWCETT ST GOFFS HARB DIAMOND HEAD: From: MAPLE RD TO: IRONBARK AVE ELIZABETH: From: SELLGROVE ST TO: ELEVENTH AVE KIDD: From: SECOND AVE TO: ELEVENTH AVE SAMTELL FORD: SAMOY BEAG KIDD: From: SECOND AVE TO: ELEVENTH AVE SAMTELL POLLACK: From: ARTHUR ST TO: ALEXANDER ST WOOLGOOLG SCHAFER: From: DARK BEACH PLAZA ENT TO: BURKE ST GRAHAM: From: CARAL ST TO: GORDON ST BALKSIA: From: CARAL ST TO: GORDON ST BALKSIA: From: BALKSON ST TO: CUL DE SAC MOUNT BROWNE: From: (JABOH CL) 1240 TO: JOHNSONS RD NINE LAND:: From: CARAL ST TO: GORDON ST BALLEY: From: BOUNDAND HEAD DR TO: JOHNSONS RD NINE LANE: From: CARAL ST TO: GORDON ST BALLEY: From: CORAL AVE TO: LUCAS AVE COFFS HARB BALLEY: From: CORAL AVE TO: LUCAS AVE COFFS HARB COFFS HARB BALLEY: From: CORAL AVE TO: LUCAS AVE COFFS HARB	ACH 74,120 27,435 74,580 182,400 66,670 GA 65,520 30UR 74,000 CH 414,000 CH 36,935 EACH 122,320 149,910 30UR 198,320 80UR 92,130 30UR 92,130 30UR 92,130 30UR 93,000 30UR 131,250
POLARIS: From: APOLLO DR TO: END POLARIS: From: PETERSON RD TO: PITT SQUARE (NORTH) COFFS HARB BRODIE: From: END OF KERB & GUTTER TO: GLYNN ST COFFS HARB BRODIE: From: SAL TO: RIDGE ST PALM: From: VALLEY ST TO: END OF RD VALLEY: From: SAL TO: RIDGE ST ENNETTS: From: CORAMBA RD TO: 100 GOFFS HARB BRONETS: From: SAL TO: RIDGE ST GRAHAM: From: SAL TO: RAL TO: TO: RANDRAMA PDE TOTAL FOR 2026-27 MOONEE: From: HIGH ST TO: SCARBA ST GOFFS HARB BANKSIA: From: TURPENTINE AVE TO: END BEACH: From: BOUNDARY ST TO: FAWCETT ST BANKSIA: From: BOUNDARY ST TO: FAWCETT ST BANKSIA: From: BOUNDARY ST TO: BACKETT ST BANKSIA: From: BOUNDARY ST TO: BEACH RD LOWER BUCCA: From: SATO TO: 3988 DIAMOND HEAD: From: SHIO TO: BEACH RD KIDD: From: SECOND AVE TO: ELEVENTH AVE BALDLAND: From: SHIO TO: BEACH RD KIDD: From: SATON AVE TO: ELEVENTH AVE POLLACK: From: ARTHUR ST TO: ALEXANDER ST WOOLGOOLG SCHAFER: From: LAWSON ST TO: GUL DE SAC MOUNT BROWNE: From: CARL ST TO: GORDON ST COFFS HARB GRAHAM: From: DIAMOND HEAD DR TO: JOHNSONS RD SANDY BEAC MOUNT BROWNE: From: CARL ST TO: GORDON ST COFFS HARB GRAHAM: From: DIAMOND HEAD DR TO: JOHNSONS RD SANDY BEAC MOUNT BROWNE: From: CARL ST TO: GORDON ST COFFS HARB GRAHAM: From: CORAL AVE TO: LUCAS AVE FORD: From: SCARL ST TO: MARTIN ST RED ROCK MOUNT BROWNE: From: STAL ST TO: GORDON ST COFFS HARB GRAHAM: From: CORRE ST TO: MARTIN ST RED ROCK MOUNT BROWNE: From: STAL ST TO: GORDON ST COFFS HARB GRAHAM: From: LINDEN AVE TO: END HULBERTS: From: CARL SY ST TO: BLUCAS AVE FORD: From: SHORD TO: STAL SELECT SAL SY COFFS HARB GRAHAM: From: CORRE ST TO:	ACH 74,120 27,435 74,580 182,400 66,670 GA 65,520 354,460 BOUR 74,000 CH 414,000 CH 36,935 EACH 122,320 149,910 BOUR 198,320 83,820 BOUR 92,130 GA 69,600
POLARIS: From: APOLLO DR TO: END PITT: From: PETERSON RD TO: PITT SQUARE (NORTH) COFFS HARB BRODIE: From: END OF KERB & GUTTER TO: GLYNN ST COFFS HARB BRODIE: From: SALLEY ST TO: END OF RD VALLEY: From: 54.2 TO: RIDGE ST PALM: From: VALLEY ST TO: END OF RD VALLEY: From: 55.4.2 TO: RIDGE ST BENNETTS: From: CORAMBA RD TO: 100 GOFFS HARB GRAHAM: From: S.H. 10 NTH TO: DIAMOND HEAD DR SANDY BEAG MORGANS: From: GRAHAM DR TO: 700M HASKINS LANE: From: NELSON ST TO: GORDON ST LAKE VIEW: From: SAFETY BEACH AVE TO: PANORAMA PDE TOTAL FOR 2026-27 MOONEE: From: HIGH ST TO: SCARBA ST COFFS HARB BRNKEITS: From: TURPENTINE AVE TO: END BEACH: From: BOUNDARY ST TO: SANDERT ST LOWER BUCCA: From: 3470 TO: 3988 DIAMOND HEAD: From: MAPLE RD TO: IRONBARK AVE ELIZABETH: From: BELLGROVE ST TO: ELEVENTH AVE BLAZEBETH: From: BELLGROVE ST TO: ELEVENTH AVE BLAZEBETH: From: SARTHUR ST TO: GLEX BANTELL HEADLAND: From: ARTHUR ST TO: GLEX BANTELL HEADLAND: From: SARR BEACH PLAZA ENT TO: BURKE ST GOFFS HARB ROUNT BROWNE: From: (JABOH CT). 1240 TO: 1780 SCHAFER: From: EARR BEACH PLAZA ENT TO: BURKE ST GRAHAM: From: CORFE ST TO: MARTIN ST ROUNT BROWNE: From: (JABOH CL). 1240 TO: 1780 PARK BEACH: From: CORFE ST TO: BURKE ST GRAHAM: From: CORFE ST TO: BURKE ST GRAHAM: From: CORFE ST TO: BURKE ST GRAHAM: From: CORFE ST TO: MARTIN ST ROUNT BROWNE: From: CORFE ST TO: BURKE ST GRAHAM: From: CORFE ST TO: MARTIN ST ROUNT BROWNE: From: STAR SEACH PLAZA ENT TO: BURKE ST GRAHAM: From: CORFE ST TO: MARTIN ST ROUNT BROWNE: From: STAR ST ST: DORNER ST FORD: From: CORFE ST TO: MARTIN ST ROUNT BROWNE: From: STAR ST ST: CORNER ST GRAHAM: From: HARDACRE ST TO: MARTIN ST ROUNT BROWNE: From: STAR ST ST: CORNER ST GRAHAM: From: HARDACRE ST TO: MARTIN ST MOOLGOOLG ELEVENTH: From: HARDACRE ST TO: SON SH BULGER SHARE BOULEVARDE: From: SHAM	ACH 74,120 27,435 74,580 182,400 66,670 GA 65,520 BOUR 354,460 CH 414,000 CH 36,935 EACH 122,320 149,910 BOUR 198,320 83,820 BOUR 92,130
POLARIS: From: APOLLO DR TO: END POLARIS: From: APOLLO DR TO: END PITT: From: PETERSON RD TO: PITT SQUARE (NORTH) COFFS HARB BRODIE: From: END OF KERB & GUTTER TO: GLYNN ST COFFS HARB BRODIE: From: SAL TO: RIDGE ST PALM: From: VALLEY ST TO: END OF RD VALLEY: From: SAL TO: RIDGE ST ENNEMERS From: CORAMBA RD TO: 100 GOFFS HARB BRONETS: From: SCRAHAM DR TO: 700M HASKINS LANE: From: SRAHAM DR TO: 700M HASKINS LANE: From: SRAHAM DR TO: 700M HASKINS LANE: From: SAFETY BEACH AVE TO: PANORAMA PDE TOTAL FOR 2026-27 MOONEE: From: HIGH ST TO: SCARBA ST COFFS HARB BRANCSIA: From: TURPENTINE AVE TO: END BEACH: From: BOUNDARY ST TO: FAWCETT ST LOWER BUCCA: From: 3470 TO: 3988 DIAMOND HEAD: From: SHOLD O: BEACH RD KIDD: From: SBHO TO: BEACH RD KIDD: From: SBHO TO: BEACH RD KIDD: From: SHOLD AVE TO: ELEVENTH AVE BEACH STOM: SHOWN ST TO: LEVENTH AVE BEACH: From: BUCND AVE TO: ELEVENTH AVE BEACH STOM: SHOWN ST TO: CUL DE SAC MOUNT BROWNE: From: CARBON ST TO: CUL DE SAC MOUNT BROWNE: From: CARBON ST TO: CUL DE SAC MOUNT BROWNE: From: DAWNO BEACH RD KIND: From: SCOND AVE TO: ELEVENTH AVE BARKSIA: From: CORAL AVE TO: LUCAS AVE COFFS HARB COFFS HARB COFFS HARB MOONEE BICANDAM SEAC BEACH: From: BEACH RD SAPPHIRE KIDD: From: SECOND AVE TO: ELEVENTH AVE SAMTELL BEACH: From: CORAL AVE TO: LUCAS AVE COFFS HARB COFFS HARB COFFS HARB COFFS HARB COFFS HARB ANDY BEAC SANDY BEAC SANDY BEAC SANDY BEAC SANDY BEAC COFFS HARB ANDY BEAC COFFS HARB COFFS HARB ANDY BEAC COFFS HARB ANDY BEAC COFFS HARB COFFS HARB COFFS HARB ANDY BEAC COFFS HARB COFFS HARB ANDY BEAC COFFS HARB COF	ACH 74,120 27,435 74,580 182,400 66,670 GA 65,520 BOUR 74,000 CH 414,000 CH 36,935 EACH 122,320 149,910 BOUR 198,320 83,820
POLARIS: From: APOLLO DR TO: END POLARIS: From: SPETERSON RD TO: BITT SQUARE (NORTH) COFFS HARB COLLISON: From: ISLES DR TO: END COFFS HARB RODIE: From: END OF KERB & GUTTER TO: GLYNN ST COFFS HARB RALM: From: VALLEY ST TO: END OF RD COFFS HARB PALM: From: SALZ TO: RIDGE ST COFFS HARB ENNETTS: From: SALZ TO: RIDGE ST COFFS HARB GRAHAM: From: S.H. 10 NTH TO: DIAMOND HEAD DR SANDY BEAC MORGANS: From: GRAHAM DR TO: 700M HASKINS LANE: From: NELSON ST TO: GORDON ST LAKE VIEW: From: SAFETY BEACH AVE TO: PANORAMA PDE TOTAL FOR 2026-27 MOONEE: From: HIGH ST TO: SCARBA ST NILE: From: MOORE ST TO: SCARBA ST NILE: From: BOUNDARY ST TO: FAWCETT ST BANKSIA: From: TURPENTINE AVE TO: END BEACH: From: BOUNDARY ST TO: FAWCETT ST LOWER BUCCA: From: SATO TO: 3988 DIAMOND HEAD: From: SHOUD SEACH RD KIDD: From: SECOND AVE TO: ELEVENTH AVE BELZABETH: From: SELIGROVE ST TO: ELEVENTH AVE HEADLAND: From: SCOND AVE TO: ELEVENTH AVE SAMTELL HEADLAND: From: CELLOROVE ST TO: LEVENTH AVE SAMTELL HEADLAND: From: CHAPLER TO: SALDE ST SCHAFER: From: LAWSON ST TO: GUNDON ST SANDY BEAC MOUNT BROWNE: From: JABOH CL) 1240 TO: 1780 KARANGI PARK BEACH: From: DALANCON ST SANDY BEAC MOUNT BROWNE: From: CARB BEACH PLAZA BNT TO: BURKE ST OCHER BUCCA: From: SATO TO: 3998 MOONEE SCHAFER: From: BEACH PLAZA BNT TO: BURKE ST WOOLGOOLG SCHAFER: From: CORAL AVE TO: SULOS AVE COFFS HARB AND SAMPELL HEADLAND: From: SCOND AVE TO: ELEVENTH AVE SAMTELL HEADLAND: From: SCOND AVE TO: ELEVENTH AVE SAMTELL HEADLAND: From: SCOND AVE TO: ELEVENTH AVE SAMTELL HEADLAND: From: CORFE ST TO: MARTIN ST WOOLGOOLG SCHAFER: From: LIMBON ST TO: CUL DE SAC RED ROCK MOUNT BROWNE: From: CARB BEACH PLAZA BNT TO: BURKE ST WOOLGOOLG SCHAFER: From: HARD SAD SAD SAD SANDY BEAC SANDY BEAC NINE LANE: From: CORAL AVE TO: LUCAS AVE COFFS HARB BALLEY: From: CORFE ST TO: MARTIN ST WOOLGOOLG SCHAFER: From: HARD SAD SAD SAD SAD SAD SAD SAD SAD SAD SA	ACH 74,120 27,435 74,580 182,400 66,670 GA 65,520 354,460 CH 414,000 CH 36,935 EACH 122,320 149,910
POLARIS: From: APOLLO DR TO: END POLARIS: From: APOLLO DR TO: END POLARIS: From: EPETERSON RD TO: PITT SQUARE (NORTH) COLLISON: From: END OF KERB & GUTTER TO: GLYNN ST COFFS HARB RODIE: From: END OF KERB & GUTTER TO: GLYNN ST COFFS HARB PALM: From: VALLEY ST TO: END OF RD COFFS HARB PALM: From: SAL 2 TO: RIDGE ST BENNETTS: From: CORAMBA RD TO: 100 GRAHAM: From: S.H. 10 NTH TO: DIAMOND HEAD DR MORGANS: From: GRAHAM DR TO: 700M HASKINS LANE: From: NELSON ST TO: GORDON ST LAKE VIEW: From: SAFETY BEACH AVE TO: PANORAMA PDE TOTAL FOR 2026-27 MOONEE: From: HIGH ST TO: SCARBA ST NILE: From: MOORE ST TO: JARRETT ST COFFS HARB BANKSIA: From: TURPENTINE AVE TO: END BEACH: From: BOUNDARY ST TO: TRONBARK AVE ELIZABETH: From: BELLIGROVE ST TO: ICRONBARK AVE ELIZABETH: From: SHILGH OR TO: SEACH RD KIDD: From: SECOND AVE TO: ELEVENTH AVE POLLACK: From: SHTHUR ST TO: ALEXANDER ST WOOLGOOLG MOUNT BROWNE: From: (JABOH CL) 1240 TO: 1780 KARANGI PARK BEACH: From: PARK BEACH PLAZA ENT TO: BURKE ST GRAHAM: From: CORFE ST TO: BEACH RD KIDD: From: SECOND AVE TO: ELEVENTH SOR MOUNT BROWNE: From: (JABOH CL) 1240 TO: JOHNSONS RD NINE LANE: From: CRAL ST TO: BEACH ST MOUNT BROWNE: From: (JABOH CL) 1240 TO: JOHNSONS RD NINE LANE: From: CRAL AVE TO: END SHARP SHARP FORD: From: CORFE ST TO: BLYZARDER ST SANDY BEAC GRAHAM: From: CORFE ST TO: BLYZARDER ST SANDY BEAC MOUNT BROWNE: From: (JABOH CL) 1240 TO: JOHNSONS RD NINE LANE: From: CRAL AVE TO: LUCAS AVE FORD: From: CORFE ST TO: MARTIN ST RED ROCK MOUNT BROWNE: From: STAR ST TO: DOLAR MARANGI PARK BEACH: From: PARK BEACH PLAZA ENT TO: BURKE ST GRAHAM: From: CORAL AVE TO: LUCAS AVE FORD: From: CORFE ST TO: MARTIN ST RED ROCK MOUNT BROWNE: From: STAR ST TO: DOLAR MARANGI PARK BEACH: From: SHAND ST TO: COLD DE SAC MOUNT BROWNE: From: STAR ST TO: DORKIMARD THE BOULEVARDE: From: STAR ST TO: DORKIMARD FORD: From: CORAL AVE TO: END HULBERTS: From: SHAND ST TO: ELIZABETH ST SANDY BEAC BEALEY: From: HIGHWAY TO: SASH ST LINDBERTS: From: SHAND ST	74,120 27,435 74,580 182,400 66,670 GA 65,520 80UR 354,460 80UR 74,000 CH 414,000 CH 36,935 EACH 122,320
POLARIS: From: APOLLO DR To: END PITT: From: PETERSON RD To: PITT SQUARE (NORTH) COLLISON: From: ESLES DR To: END BRODIE: From: END OF KERB & GUTTER To: GLYNN ST PALM: From: SALO F KERB & GUTTER To: GLYNN ST PALM: From: SALO F KERB & GUTTER To: GLYNN ST PALM: From: SALO F KERB & GUTTER TO: GLYNN ST COFFS HARB PALM: From: SALO TO: ENDO F RD COFFS HARB BENNETTS: From: CORAMBA RD To: 100 GRAHAM: From: S.H. 10 NTH To: DIAMOND HEAD DR MORGANS: From: GRAHAM DR TO: 700M SANDY BEAC MORGANS: From: SAFETY BEACH AVE TO: PANORAMA PDE TOTAL FOR 2026-27 MOONEE: From: HIGH ST TO: SCARBA ST COFFS HARB SALO SALO SALO SALO SALO SALO SALO SALO	74,120 27,435 74,580 182,400 66,670 GA 65,520 80UR 354,460 80UR 74,000 CH 414,000 CH 36,935
POLARIS: From: APOLLO DR To: END POLARIS: From: PETERSON RD To: ENT SQUARE (NORTH) COFFS HARB COLLISON: From: ENELGS DR To: END BRODIE: From: END OF KERB & GUTTER To: GLYNN ST PALM: From: SAL2 To: END OF RD COFFS HARB PALM: From: SAL2 To: END OF RD COFFS HARB PALM: From: SAL2 To: END OF RD COFFS HARB PALM: From: SAL2 To: RIDGE ST COFFS HARB BENNETTS: From: CORAMBA RD To: 100 GRAHAM: From: S.H. 10 NTH To: DIAMOND HEAD DR MORGANS: From: GRAHAM DR To: 700M HASKINS LANE: From: NELSON ST To: GORDON ST LAKE VIEW: From: SAFETY BEACH AVE To: PANORAMA PDE NTH BEACHE TOTAL FOR 2026-27 MOONEE: From: HIGH ST To: SCARBA ST COFFS HARB BANKSIA: From: TURPENTINE AVE To: END BEACH: From: BOUNDARY ST To: FAWCETT ST BANKSIA: From: SHOUNDARY ST To: FAWCETT ST LOWER BUCCA: From: 3470 To: 3988 DIAMOND HEAD: From: SELLGROVE ST To: ELEVENTH AVE HEADLAND: From: SHIO TO: BEACH RD KIDD: From: SECOND AVE To: ELEVENTH AVE HEADLAND: From: SARTHUR ST To: ALEXANDER ST WOOLGOOLG KIDD: From: CAWSON ST TO: GORDON ST WOOLGOOLG KIDD: From: SECOND AVE TO: ELEVENTH AVE SAWTELL POLLACK: From: ARTHUR ST TO: CLUE SAC MOUNT BROWNE: From: JABOH CL) 1240 To: 1780 KARANGI BAHAM: From: DIAMOND HEAD DR TO: JOHNSONS RD SANDY BEAC BAHAM: From: DIAMOND HEAD DR TO: JOHNSONS RD SANDY BEAC GRAHAM: From: DIAMOND HEAD DR TO: JOHNSONS RD SANDY BEAC GRAHAM: From: DIAMOND HEAD DR TO: JOHNSONS RD SANDY BEAC GRAHAM: From: DARK BEACH PLAZA ENT TO: BURKE ST GRAHAM: From: DARK BEACH PLAZA ENT TO: BURKE ST GRAHAM: From: DARK BEACH PLAZA ENT TO: BURKE ST GRAHAM: From: DARK BEACH PLAZA ENT TO: BURKE ST GRAHAM: From: DARK BEACH PLAZA ENT TO: BURKE ST GRAHAM: From: DARK BEACH TO: SAVE GRED ROCK MOUNT BROWNE: From: JARSH ST TO: SEND HULBERTS: From: HANDEN AVE TO: SHARE BO	74,120 27,435 74,580 182,400 66,670 GA 65,520 80UR 354,460 80UR 74,000 CH 414,000
POLARIS: From: APOLLO DR To: END PITT: From: PETERSON RD To: PITT SQUARE (NORTH) COLLISON: From: SISLES DR To: END BRODIE: From: END OF KERB & GUTTER To: GLYNN ST PALM: From: VALLEY ST To: END OF RD COFFS HARB VALLEY: From: SHJ OF KERB & GUTTER To: GLYNN ST PALM: From: CORAMBA RD To: 100 COFFS HARB VALLEY: From: SJ-2 To: RIDGE ST COFFS HARB BENNETTS: From: CORAMBA RD To: 100 COFFS HARB GRAHAM: From: SH, 10 NTH To: DIAMOND HEAD DR MORGANS: From: GRAHAM DR To: 700M HASKINS LANE: From: NELSON ST To: GORDON ST HASKINS LANE: From: NELSON ST To: GORDON ST WOOLGOOL LAKE VIEW: From: SAFETY BEACH AVE To: PANORAMA PDE TOTAL FOR 2026-27 MOONEE: From: HIGH ST To: SCARBA ST NILE: From: MOORE ST To: JARRETT ST COFFS HARB BANKSIA: From: TURPENTINE AVE To: END BEACH: From: BOUNDARY ST To: FAWCETT ST LOWER BUCCA: From: MAPLE RD To: IRONBARK AVE BIAMOND HEAD: From: MAPLE RD To: IRONBARK AVE SANDY BEAC BIAMOND HEAD: From: SH10 To: BEACH RD KIDD: From: SECOND AVE To: ELEVENTH AVE BOLLACK: From: ARTHUR ST To: CLEVENTH AVE BOLLACK: From: ARTHUR ST TO: CLEVENTH AVE BOLLACK: From: ARTHUR ST TO: GORDON ST WOOLGOOL SCHAFER: From: LAWSON ST To: CUL DE SAC MOUNT BROWNE: From: (JABOH CL) 1240 To: 1780 RARHAM: From: DIAMOND HEAD DR To: JOHNSONS RD SANDY BEAC SCHAFER: From: DIAMOND HEAD DR TO: JOHNSONS RD SANDY BEAC SCHAFER: From: CORAL AVE To: LUCAS AVE COFFS HARB BAILEY: From: CORAL AVE To: LUCAS AVE COFFS HARB BAILEY: From: CORAL AVE To: LUCAS AVE COFFS HARB BAILEY: From: CORAL AVE To: LUCAS AVE COFFS HARB BAILEY: From: HIGHWAY TO: NASH ST WOOLGOOLC LUWER BUCCA: From: 1990 To: 3195 CENTRAL BUCCA MOUNT BROWNE: From: STAR ST TO: DARKUM RD THE BAILEY: From: HIGHWAY TO: NASH ST COFFS HARB BAILEY: From: HIGHWAY TO: NASH ST THE BOULEVARDE: From: HIGHWAY TO: SASP ST LINDSAYS: From: HIGHWAY TO: SASP ST COFFS HARB BAILEY: From: HIGHWAY TO: SASP ST LINDSAYS: From: HIGHWAY TO: SASP ST LINDSAYS: From: HIGHWAY TO: MARTIN ST WOOLGOOLG BEACH: From: HIGHWAY TO: SASP ST LINDSAYS: From: HIGHWAY	74,120 27,435 74,580 182,400 66,670 GA 65,520 80UR 354,460 80UR 74,000
POLARIS: From: APOLLO DR To: END PITT: From: PETERSON RD To: PITT SQUARE (NORTH) COLLISON: From: SISLES DR To: END BRODIE: From: SELES DR To: END RODIE: From: SELES DR To: END PALM: From: VALLEY ST To: END OF RD COFFS HARB VALLEY: From: S4.2 To: RIDGE ST COFFS HARB ENNETTS: From: CORAMBA RD To: 100 COFFS HARB BENNETTS: From: GORAMBA RD To: 100 COFFS HARB BENNETTS: From: GORAMBA RD To: 100 COFFS HARB BENNETTS: From: GORAMBA RD To: 700M HASKINS LANE: From: RELSON ST To: GORDON ST WOOLGOOLE LAKE VIEW: From: SAFETY BEACH AVE To: PANORAMA PDE TOTAL FOR 2026-27 MOONEE: From: HIGH ST To: SCARBA ST NILE: From: MOORE ST To: JARRETT ST BANKSIA: From: TURPENTINE AVE To: END BEACH: From: BOUNDARY ST To: FAWCETT ST LOWER BUCCA: From: 3470 To: 3988 DIAMOND HEAD: From: SHLOROVE ST To: SLEVENTH AVE BELIZABETH: From: BELLGROVE ST TO: ALEVATH AVE HEADLAND: From: SECOND AVE TO: ELEVENTH AVE SAWTELL HEADLAND: From: SHOUND TO: BEACH RD KIDD: From: SECOND AVE TO: ELEVENTH AVE POLLACK: From: LAWSON ST TO: CUL DE SAC MOUNTE BROWN: From: PARK BEACH PLAZA ENT To: BURKE ST GRAHAM: From: DIAMOND HEAD DR TO: JOHNSONS RD NINE LANE: From: PARK BEACH PLAZA ENT TO: BURKE ST GRAHAM: From: DIAMOND HEAD DR TO: JOHNSONS RD NINE LANE: From: CORAL AVE To: LUCAS AVE FORD: From: CORFE ST To: MARTIN ST RED ROCK MOUNT BROWNE: From: ART ST TO: SCOPEN SAR MOUNT BROWNE: From: CORAL AVE TO: LUCAS AVE FORD: From: CORFE ST TO: MARTIN ST RED ROCK MOUNT BROWNE: From: ST TO: SORDON ST OR SANDY BEAC BELLEY: From: CORFE ST TO: SUBJECT ST WOOLGOOLD SHARER: From: HABDEN ST TO: SEND NINE LANE: From: HABDEN ST SCOFFS HARB HABBEACH: From: BARCH ST TO: SORDON ST OR SANDY BEAC GRAHAM: From: DIAMOND HEAD DR TO: JOHNSONS RD NINE LANE: From: PARK BEACH PLAZA ENT TO: BURKE ST GOFFS HARB FORD: From: CORAL AVE TO: LUCAS AVE COFFS HARB HABBEACH: From: HABDEN ST COFFS	74,120 27,435 74,580 182,400 66,670 GA 65,520 80UR 354,460
POLARIS: From: APOLLO DR To: END PITT: From: PETERSON RD To: PITT SQUARE (NORTH) COLLISON: From: SISLES DR To: PITT SQUARE (NORTH) COFFS HARB RODIE: From: END OF KERB & GUTTER To: GLYNN ST PALM: From: VALLEY ST To: END OF RD VALLEY: From: 54.2 To: RIDGE ST COFFS HARB VALLEY: From: OCRAMBA RD To: 100 COFFS HARB VALLEY: From: SH.1 10 NTH To: DIAMOND HEAD DR RANDY BEAC GRAHAM: From: CORAMBA RD To: 100 GRAHAM: From: SH.1 10 NTH To: TOMOND HEAD DR MORGANS: From: GRAHAM DR To: 700M HASKINS LANE: From: NELSON ST To: GORDON ST LAKE VIEW: From: SAFETY BEACH AVE To: PANORAMA PDE MOONEE: From: HIGH ST To: SCARBA ST NICE: From: MOORE ST To: JARRETT ST COFFS HARB BANKSIA: From: TURPENTINE AVE To: END BEACH: From: BOUNDARY ST To: FAWCETT ST LOWER BUCCA: From: 3470 To: 3988 DIAMOND HEAD: From: SHIO TO: BEACH RD KIDD: From: SECOND AVE To: ELEVENTH AVE BELIZABETH: From: SELLGROVE ST To: CLEVENTH AVE BOLLACK: From: SHOWD ST To: CLEVENTH AVE POLLACK: From: CARTHUR ST To: ALEXANDER ST WOOLGOOLG MOUNT BROWNE: From: (JABOH CL) 1240 To: 1780 KARANGI PARK BEACH: From: PARK BEACH PLAZA ENT To: BURKE ST GRAHAM: From: DIAMOND HEAD DR TO: JOHNSONS RD NINE LANE: From: CORFE ST TO: MARTHIN ST REAR BEACH: From: CORFE ST TO: SUBJECT ST WOOLGOOLG MOUNT BROWNE: From: (JABOH CL) 1240 To: 1780 KARANGI PARK BEACH: From: PARK BEACH PLAZA ENT TO: BURKE ST GRAHAM: From: DIAMOND HEAD DR TO: JOHNSONS RD NINE LANE: From: CORFE ST TO: MARTHIN ST RED ROCK MOUNT BROWNE: From: STO: SUBJECT ST WOOLGOOLG SHEAR SEACH: From: STO: SUBJECT ST WOOLGOOLG SHEAR SEACH: From: STO: SUBJECT ST WOOLGOOLG SHEAR SEACH: From: STO: SUBJECT ST WOOLGOOLG MINE LANE: From: CORFE ST TO: MARTHIN ST RED ROCK MOUNT BROWNE: From: STO: SUBJECT ST WOOLGOOLG SHEAR SEACH: From: SHIDEN AVE TO: SUBJECT ST WOOLGOOLG SHEAR SEACH: From: SHIDEN AVE TO: SUBJECT ST WOOLGOOLG SHEAR SEACH: From: HARDER ST COFFS HARB WOOLGOOLG SHEAR SEACH: From: HARDER ST COFFS HARB WOOLGOOLG COFFS HARB WOOLGOOLG COFFS HARB COFFS HARB WOOLGOOLG CO	74,120 27,435 74,580 182,400 66,670 GA 65,520
POLARIS: From: APOLLO DR To: END PITT: From: PETERSON RD To: PITT SQUARE (NORTH) COLLISON: From: SILES DR To: END BRODIE: From: SLES DR To: END BRODIE: From: SLES DR To: END BRODIE: From: SLES DR To: END ROBIE: From: SUALLEY ST TO: END DF RD VALLEY: From: 54.2 To: RIDGE ST COFFS HARB VALLEY: From: 54.2 To: RIDGE ST COFFS HARB ENNETTS: From: CORAMBA RD To: 100 GRAHAM: From: S.H. 10 NTH To: DIAMOND HEAD DR ANADY BEAC MORGANS: From: RELSON ST To: GORDON ST LAKE VIEW: From: SAFETY BEACH AVE To: PANORAMA PDE NTH BEACHE TOTAL FOR 2026-27 MOONEE: From: HIGH ST To: SCARBA ST COFFS HARB BANKSIA: From: TURPENTINE AVE To: END BANKSIA: From: TURPENTINE AVE To: END BEACH: From: BOUNDARY ST To: GNDBARK AVE BIANKSIA: From: SUPPENTINE AVE TO: END BEACH: From: BOUNDARY ST To: BLEVENTH AVE LEIZABETH: From: SELLGROVE ST To: ELEVENTH AVE BEADLAND: From: SAFTHUR ST To: BLEVENTH AVE FEADLAND: From: SAFTHUR ST To: CULDE SAC MOUNT BROWNE: From: JARBON ST TO: CULDE SAC MOUNT BROWNE: From: JARBON ST TO: JOHNSONS RD SCHAFER: From: LAWSON ST TO: GULDE SAC MOUNT BROWNE: From: DAKE BEACH PLAZA ENT TO: BURKE ST GRAHAM: From: DIAMOND HEAD DR SANPPIRE GRAHAM: From: DIAMOND HEAD DR SAPPHIRE GRACH: From: CORFE ST TO: SAC MOUNT BROWNE: From: JARBON ST TO: SORDON ST COFFS HARB SAPHIRE GRACH: From: CORFE ST TO: MARDIES ST COFFS HARB SAMTELL POLLACK: From: CORFE ST TO: SAC MOUNT BROWNE: From: CARBON ST TO: CULDE SAC MOUNT BROWNE: From: CARBON ST TO: CULDE SAC MOUNT BROWNE: From: CARBON ST TO: CULDE SAC MOUNT BROWNE: From: CARBON ST TO: SAC MOUNT BROWNE: From: DARK BEACH PLAZA ENT TO: BURKE ST GRAHAM: From: DIAMOND HEAD DR TO: JOHNSONS RD NINE LANE: From: CORFE ST TO: MARTIN ST RED ROCK MOUNT BROWNE: From: CORFE ST TO: MARTIN ST RED ROCK MOUNT BROWNE: From: STAR ST TO: DARKUM RD THE BACLEY: From: HIGH TO: TO SAC MOUNTE BOUNCE: From: STAR ST TO: DARKUM RD THE BOLLEVENTH: From: HARDACRE ST TO: NORTH ST COFFS HARB BEACH: From: HARDACRE ST TO: NORTH ST LINDSAYS: From: HIDDLE BOAMBEE RD TO: BLIGH	74,120 27,435 74,580 182,400 66,670
POLARIS: From: APOLLO DR To: END PITT: From: PETERSON RD To: PITT SQUARE (NORTH) COLLISON: From: ISLES DR To: END RODIE: From: END OF KERB & GUTTER To: GLYNN ST COFFS HARB RODIE: From: SALE TO: END GROWN ST PALM: From: VALLEY ST To: END OF RD VALLEY: From: 54.2 To: RIDGE ST COFFS HARB BENNETTS: From: CORAMBA RD To: 100 GRAHAM: From: S.H. 10 NTH To: DIAMOND HEAD DR MORGANS: From: S.H. 10 NTH To: DIAMOND HEAD DR MORGANS: From: SRAHAM DR To: 700M ANDY BEAC MORGANS: From: SAFETY BEACH AVE To: PANORAMA PDE LAKE VIEW: From: SAFETY BEACH AVE To: PANORAMA PDE NTH BEACHE TOTAL FOR 2026-27 MOONEE: From: HIGH ST To: SCARBA ST NILE: From: MOORE ST To: JARRETT ST COFFS HARB BANKSIA: From: TURPENTINE AVE To: END SANDY BEAC LOWER BUCCA: From: 3470 To: 3988 MOONEE DIAMOND HEAD: From: MAPLE RD To: IRONBARK AVE ELIZABETH: From: BELLGROVE ST To: ELEVENTH AVE HEADLAND: From: BHIOT TO: BEACH RD SAPPHIRE HIGH ST TO: SLEVENTH AVE POLLACK: From: ARTHUR ST TO: ALEXANDER ST WOOLGOOLG SCHAFER: From: LAWSON ST To: CUL DE SAC MOUNT BROWNE: From: (JABOH CL) 1240 To: 1780 KARANGI PARK BEACH: From: CORRL ST TO: BARCH ST BANKSIA: From: CORRL ST TO: ALEXANDER ST BANKSIA: From: CORFE ST TO: ALEXANDER ST COFFS HARB SAPPHIRE GRAHAM: From: ARTHUR ST TO: ALEXANDER ST WOOLGOOLG SCHAFER: From: CORRL ST TO: SACH ST TO: BURKE ST GRAHAM: From: GRAHAM BEACH PLAZA ENT TO: BURKE ST GRAHAM: From: CORRL AVE TO: ELEVENTH AVE BALLEY: From: CORRL AVE TO: SACH ST BALLEY: Fr	ACH 74,120 27,435 74,580
POLARIS: From: APOLLO DR To: END PITT: From: PETERSON RD To: PITT SQUARE (NORTH) COLLISON: From: ISLES DR TO: END BRODIE: From: END OF KERB & GUTTER TO: GLYNN ST COFFS HARB BRODIE: From: VALLEY ST TO: END OF RD VALLEY: From: 54,2 To: RIDGE ST BENNETTS: From: CORAMBA RD To: 100 COFFS HARB BENNETTS: From: CORAMBA RD To: 100 GRAHAM: From: S.H. 10 NTH To: DIAMOND HEAD DR ANDY BEAC MORGANS: From: GRAHAM DR TO: 700M HASKINS LANE: From: NELSON ST To: GORDON ST LAKE VIEW: From: SAFETY BEACH AVE To: PANORAMA PDE TOTAL FOR 2026-27 MOONEE: From: HIGH ST TO: SCARBA ST COFFS HARB BANKSIA: From: TURPENTINE AVE To: END BEACH: From: BOUNDARY ST To: FAWCETT ST LOWER BUCCA: From: 3470 To: 3988 DIAMOND HEAD: From: MAPLE RD To: IRONBARK AVE ELIZABETH: From: BELLGROVE ST To: ELEVENTH AVE HEADLAND: From: SECOND AVE To: ELEVENTH AVE MIDLE: From: SECOND AVE To: ELEVENTH AVE POLLACK: From: SATHUR ST To: ALEXANDER ST WOOLGOOLG KIDD: From: SECOND AVE To: ELEVENTH AVE POLLACK: From: ARTHUR ST TO: ALEXANDER ST WOOLGOOLG MOUNT BROWNE: From: (JABOH CL.) 1240 To: 1780 KARANGI PARK BEACH: From: DARK BEACH PLAZA ENT TO: BURKE ST GRAHAM: From: DIAMOND HEAD DR TO: JOHNSONS RD NINE LANE: From: CORRAL ST TO: BURKE ST MOUNT BROWNE: From: CARL ST TO: GORDON ST BALLEY: From: CORFS HARB MOONEE GRAHAM: From: DIAMOND HEAD DR TO: JOHNSONS RD NINE LANE: From: CORAL AVE TO: END BALLEY: From: CORAL AVE TO: SEND HARD SAWFELL GRAHAM: From: DIAMOND HEAD DR TO: JOHNSONS RD NINE LANE: From: CORAL AVE TO: SEND HARD SAWFELL GREAVES: From: CORAL AVE TO: SEND HOLLACK: From: ARTHUR ST TO: ALEXANDER ST GOFFS HARB GRAHAM: From: DIAMOND HEAD DR TO: JOHNSONS RD NINE LANE: From: GRAHAM DR TO: SEVENTEENTH AVE MOUNT BROWNE: From: CORAL AVE TO: SEND HOLLAR: From: HARD ST TO: SEND HOLLEY FROM: CORAL AVE TO: SEND HOLLEY FROM: CORAL AVE TO: SEND HOLLEY FROM: CORAL AVE	ACH 74,120 27,435
POLARIS: From: APOLLO DR To: END PITT: From: PETERSON RD To: PITT SQUARE (NORTH) COLLISON: From: ISLES DR TO: END BRODIE: From: ENLO OF KERB & GUTTER TO: GLYNN ST COFFS HARB BRODIE: From: CALLEY ST TO: END OF RD VALLEY: From: 54.2 To: RIDGE ST COFFS HARB BENNETTS: From: CORAMBA RD TO: 100 COFFS HARB BENNETTS: From: CORAMBA RD TO: 100 GRAHAM: From: S.H. 10 NTH TO: DIAMOND HEAD DR ANDY BEAC HASKINS LANE: From: NELSON ST TO: GORDON ST LAKE VIEW: From: SAFETY BEACH AVE TO: PANORAMA PDE TOTAL FOR 2026-27 MOONEE: From: HIGH ST TO: SCARBA ST COFFS HARB BENKSIA: From: TURPENTINE AVE TO: END BEACH: From: BOUNDARY ST TO: FAWCETT ST LOWER BUCCA: From: 3470 To: 3988 DIAMOND HEAD: From: MAPLE RD TO: IRONBARK AVE ELIZABETH: From: SELLGROVE ST TO: ALEXANDER ST WOOLGOOLG ELIZABETH: From: SH10 To: BEACH RD KIDD: From: SECOND AVE TO: ELEVENTH AVE BEACH: From: SH0 To: BEACH RD KIDD: From: SH0 TO: BEACH RD SCHAFER: From: LAWSON ST TO: CUL DE SAC MOUNT BROWNE: From: (JABOH CL.) 1240 TO: 1780 KARANGI PARK BEACH: From: CARE BEACH PLAZA ENT TO: BURKE ST GRAHAM: From: DIAMOND HEAD DR TO: JOHNSONS RD NINE LANE: From: CORAL AVE TO: END SANDY BEAC BAILEY: From: CORAL AVE TO: ALEXANDER ST WOOLGOOLG SCHAFER: From: LAWSON ST TO: CUL DE SAC MOUNT BROWNE: From: OLAMOND HEAD DR TO: JOHNSONS RD NINE LANE: From: CARL ST TO: CUL DE SAC MOUNT BROWNE: From: CARL ST TO: CUL DE SAC MOUNT BROWNE: From: CARL ST TO: CUL DE SAC MOUNT BROWNE: From: CARL ST TO: CUL DE SAC MOUNT BROWNE: From: CARL ST TO: CUL DE SAC MOUNT BROWNE: From: CARL ST TO: CUL DE SAC MOUNT BROWNE: From: CARL ST TO: CUL DE SAC MOUNT BROWNE: From: CARL ST TO: CUL DE SAC MOUNT BROWNE: From: CARL ST TO: CUL DE SAC MOUNT BROWNE: From: CARL ST TO: CUL DE SAC MOUNT BROWNE: From: CARL ST TO: CORFE ST TO: MARTIN ST RED ROCK MOUNT BROWNE: From: CARL ST TO: CORFE ST TO: MORTIN SON SRD NINE LANE: From: CORFE ST TO: MARTIN ST RED ROCK MOUNT BROWNE: From: CARL ST TO: CORFE ST TO: MORTIN ST RED ROCK MOUNT BROWNE: From: MAY ST TO: ELIZABETH ST	ACH 74,120
POLARIS: From: APOLLO DR TO: END POLARIS: From: PETERSON RD To: PITT SQUARE (NORTH) COLLISON: From: ISLES DR TO: END BRODIE: From: END OF KERB & GUTTER TO: GLYNN ST COFFS HARB RALM: From: VALLEY ST TO: END OF RD COFFS HARB PALM: From: 54.2 TO: RIDGE ST BENNETTS: From: CORAMBA RD TO: 100 COFFS HARB BENNETTS: From: CORAMBA RD TO: 100 COFFS HARB BENNETTS: From: GRAHAM DR TO: 700M HASKINS LANE: From: SH- 10 NTH TO: DIAMOND HEAD DR ANDY BEAC MORGANS: From: SHELSON ST TO: GORDON ST LAKE VIEW: From: SAFETY BEACH AVE TO: PANORAMA PDE TOTAL FOR 2026-27 MOONEE: From: HIGH ST TO: SCARBA ST NILE: From: MOORE ST TO: JARRETT ST BANKSIA: From: TURPENTINE AVE TO: END BEACH: From: BOUNDARY ST TO: FAWCETT ST LOWER BUCCA: From: 3470 TO: 3988 MOONEE DIAMOND HEAD: From: MAPLE RD TO: IRONBARK AVE ELIZABETH: From: SECOND AVE TO: ELEVENTH AVE HEADLAND: From: SECOND AVE TO: ELEVENTH AVE HEADLAND: From: ARTHUR ST TO: ALEXANDER ST SCHABER: From: LAWSON ST TO: GUNDNSON SRD KIDD: From: PARK BEACH PLAZA ENT TO: BURGE ST BARK BEACH: From: PARK BEACH PLAZA ENT TO: BURGE ST NINE LARE: From: DAMOND HEAD DR TO: JOHNSONS RD NINE LANE: From: CORAL AVE TO: LUCAS AVE FORD: From: CORAL AVE TO: LUCAS AVE FORD: From: CORFE ST TO: MARTIN ST RED ROCK MOUNT BROWNE: From: CARAND DR TO: JOHNSONS RD NINE LANE: From: CARAL ST TO: GORDON ST BARK BEACH: From: CARAL ST TO: BURGE ST SANDY BEAC SCHABER: From: CORAL AVE TO: LUCAS AVE FORD: From: CORFE ST TO: MARTIN ST RED ROCK MOUNT BROWNE: From: CARAL ST TO: SUND SANDY BEAC SHARRE: From: CORFE ST TO: MARTIN ST RED ROCK MOUNT BROWNE: From: STAR ST TO: SUND SANDY BEAC SHEARER: From: CORFE ST TO: MARTIN ST RED ROCK MOUNT BROWNE: From: STAR ST TO: SUND SANDY BEAC SHARRE: From: CORFE ST TO: MARTIN ST RED ROCK MOUNT BROWNE: From: STAR ST TO: DARKUM RD NTH BEACHE THE BOULEVARDE: From: FAWCETT ST TO: NIGHTINGALE ST WOOLGOOLC SHEARER: From: HIGH ST TO: SUND SANDE SANDY BEAC BEACH: From: HARDACRE ST TO: MORTH ST COFFS HARB BEACH: From: HARDACRE ST TO: MORTH ST LIWE	
POLARIS: From: APOLLO DR TO: END POLARIS: From: PETERSON RD TO: PITT SQUARE (NORTH) COLISON: From: ISLES DR TO: END BRODIE: From: SDO OF KERB & GUTTER TO: GLYNN ST COFFS HARB PALM: From: VALLEY ST TO: END OF RD COFFS HARB PALM: From: VALLEY ST TO: END OF RD COFFS HARB BRONETS: From: CORAMBA RD TO: 100 COFFS HARB BENNETTS: From: CORAMBA RD TO: 100 GRAHAM: From: S.H. 10 NTH TO: DIAMOND HEAD DR MORGANS: From: GRAHAM DR TO: 700M HASKINS LANE: From: NELSON ST TO: GORDON ST LAKE VIEW: From: SAFETY BEACH AVE TO: PANORAMA PDE NTH BEACHE TOTAL FOR 2026-27 MOONEE: From: HIGH ST TO: SCARBA ST NILE: From: MOORE ST TO: JARRETT ST BANKSIA: From: TURPENTINE AVE TO: END BEACH: From: BOUNDARY ST TO: FAWCETT ST LOWER BUCCA: From: 3470 TO: 3988 DIAMOND HEAD: From: BELLGROVE ST TO: ELEVENTH AVE BLIZABETH: From: BELLGROVE ST TO: ELEVENTH AVE BLIZABETH: From: LAWSON ST TO: CULDE SAC MOULBOLLACK: From: ARTHUR ST TO: CULDE SAC MOULBOLLACK: From: CURADN HAR SEACH PLAZA ENT TO: BURKE ST GRAHAM: From: DIAMOND HEAD DR RANTELL POLLACK: From: PARK BEACH PLAZA ENT TO: BURKE ST GRAHAM: From: DIAMOND HEAD DR RANDY BEAC SAPPHIRE KIDD: From: CORAL AVE TO: LUCAS AVE GRAHAM: From: CORAL AVE TO: LUCAS AVE GRED ROCK MOUNT BROWNE: From: 160 TO: 708 BALLEY: From: CORAL AVE TO: LUCAS AVE GRED ROCK MOUNT BROWNE: From: 160 TO: 708 BALLEY: From: CORAL AVE TO: SUCHNERN RD THE BOULEVARDE: From: 1990 TO: 3195 CENTRAL BUCCA MOONEE DALGETY: From: HARDACRE ST TO: NORTH ST UNOLGOOLG	A 82.280
POLARIS: From: APOLLO DR TO: END POLARIS: From: PETERSON RD TO: PITT SQUARE (NORTH) COFFS HARB PITT: From: PETERSON RD TO: PITT SQUARE (NORTH) COFFS HARB RODIE: From: ISLES DR TO: END RODIE: From: ISLES DR TO: END COFFS HARB RODIE: From: SND OF KERB & GUTTER TO: GLYNN ST COFFS HARB PALM: From: VALLEY ST TO: END OF RD VALLEY: From: COFFS HARB PALM: From: CORAMBA RD TO: 100 COFFS HARB BENNETTS: From: CORAMBA RD TO: 100 GRAHAM: From: S.H. 10 NTH TO: DIAMOND HEAD DR SANDY BEAC MORGANS: From: GRAHAM DR TO: 700M SANDY BEAC MORGANS: From: NELSON ST TO: GORDON ST LAKE VIEW: From: SAFETY BEACH AVE TO: PANORAMA PDE TOTAL FOR 2026-27 MOONEE: From: HIGH ST TO: SCARBA ST COFFS HARB BANKSIA: From: TURPENTINE AVE TO: END BEACH: From: BOUNDARY ST TO: FAWCETT ST WOOLGOOLD LOWER BUCCA: From: 3470 TO: 3988 DIAMOND HEAD: From: BELLGROVE ST TO: ELEVENTH AVE BELLZABETH: From: BELLGROVE ST TO: ELEVENTH AVE HEADLAND: From: SECOND AVE TO: ELEVENTH AVE FOLLACK: From: ARTHUR ST TO: ALEXANDER ST WOOLGOOLD SCHAFER: From: LAWSON ST TO: ALEXANDER ST GRAHAM: From: DIAMOND HEAD DR TO: JOHNSONS RD SANDY BEAC BANKSIA: From: CORAL ST TO: ALEXANDER ST COFFS HARB SAWTELL POLLACK: From: ARTHUR ST TO: ALEXANDER ST COFFS HARB SAWTELL POLLACK: From: CORAL AVE TO: ELEVENTH AVE POLLACK: From: ARTHUR ST TO: ALEXANDER ST GRAHAM: From: DIAMOND HEAD DR TO: JOHNSONS RD SANDY BEAC SCHAFER: From: CORAL AVE TO: ELEVENTH SON SRD SANDY BEAC MOUNT BROWNE: From: CORAL AVE TO: BLOCAS AVE FORD: From: CORFE ST TO: MARTIN ST RED ROCK MOUNT BROWNE: From: CORAL AVE TO: LUCAS AVE FORD: From: CORFE ST TO: MARTIN ST RED ROCK MOUNT BROWNE: From: STAR ST TO: END HULBERTS: From: LINDEN AVE TO: END HULBERTS: From: LINDEN AVE TO: END HULBERTS: From: CORAL AVE TO: END HULBERTS: From: HIGH ST TO: SASH ST COFFS HARB ANDOLEOUGE BELVENTH: From: FAWCETT ST TO: NIGHTINGALE ST WOOLGOOLG LOWER BUCCA: From: 1990 TO: 3195 CENTRAL BUCCA MOONEE DALGETY: From: HARDACRE ST TO: NORTH ST COFFS HARB	
POLARIS: From: APOLLO DR TO: END POLARIS: From: PETERSON RD TO: PITT SQUARE (NORTH) COFFS HARB PITT: From: PETERSON RD TO: PITT SQUARE (NORTH) COFFS HARB RODIE: From: ISLES DR TO: END BRODIE: From: ISLES DR TO: END COFFS HARB PALM: From: VALLEY ST TO: END OF RD COFFS HARB PALM: From: VALLEY ST TO: END OF RD COFFS HARB PALM: From: CORAMBA RD TO: 100 COFFS HARB BENNETTS: From: CORAMBA RD TO: 100 GRAHAM: From: S.H. 10 NTH TO: DIAMOND HEAD DR SANDY BEAC MORGANS: From: GRAHAM DR TO: 700M HASKINS LANE: From: NELSON ST TO: GORDON ST LAKE VIEW: From: SAFETY BEACH AVE TO: PANORAMA PDE TOTAL FOR 2026-27 MOONEE: From: HIGH ST TO: SCARBA ST NILE: From: MOORE ST TO: JARRETT ST BANKSIA: From: TURPENTINE AVE TO: END BEACH: From: BOUNDARY ST TO: FAWCETT ST LOWER BUCCA: From: 3470 TO: 3988 DIAMOND HEAD: From: BELLGROVE ST TO: ELEVENTH AVE BLIZABETH: From: BELLGROVE ST TO: ELEVENTH AVE BEACHAND: From: SATHUR ST TO: ALEXANDER ST SOMOLACY SOM	115,710
POLARIS: From: APOLLO DR TO: END PITT: From: PETERSON RD TO: PITT SQUARE (NORTH) COFFS HARB PITT: From: PETERSON RD TO: PITT SQUARE (NORTH) COFFS HARB RODIE: From: ISLES DR TO: END RODIE: From: SND OF KERB & GUTTER TO: GLYNN ST COFFS HARB PALM: From: VALLEY ST TO: END OF RD VALLEY: From: COFFS HARB VALLEY: From: CORAMBA RD TO: 100 COFFS HARB PALM: From: CORAMBA RD TO: 100 COFFS HARB RODIE: From: SH. 10 NTH TO: DIAMOND HEAD DR SANDY BEAC MORGANS: From: GRAHAM DR TO: 700M HASKINS LANE: From: NELSON ST TO: GORDON ST LAKE VIEW: From: SAFETY BEACH AVE TO: PANORAMA PDE NTH BEACHE TOTAL FOR 2026-27 MOONEE: From: HIGH ST TO: SCARBA ST NILE: From: MOORE ST TO: JARRETT ST COFFS HARB BANKSIA: From: 5UNDARY ST TO: FAWCETT ST LOWER BUCCA: From: 3470 TO: 3988 MOONEE DIAMOND HEAD: From: MAPLE RD TO: IRONBARK AVE ELIZABETH: From: BELLGROVE ST TO: ELEVENTH AVE BELZABETH: From: SECOND AVE TO: ELEVENTH AVE KIDD: From: SCOND AVE TO: ELEVENTH AVE SCHAFER: From: LAWSON ST TO: GULDE SAC MOUNT BROWNE: From: JAMOND HEAD DR TO: JOHNSONS RD NINE LARE: From: DIAMOND HEAD DR TO: JOHNSONS RD SCHAFER: From: EARL ST TO: GORDON ST WOOLGOOLG SCHAFER: From: DIAMOND HEAD DR TO: JOHNSONS RD SANDY BEAC GRAHAM: From: CORAL AVE TO: LUCAS AVE COFFS HARB ANDY BEAC GRAHAM: From: CORFS HARB GRAHAM: From: DIAMOND HEAD DR TO: JOHNSONS RD SANDY BEAC SANDY BEAC GRAHAM: From: CORFS HARB GRAHAM: From: LAWSON ST TO: CUL DE SAC MOUNT BROWNE: From: CORFS HARB GRAHAM: From: DIAMOND HEAD DR TO: JOHNSONS RD SANDY BEAC NINE LANE: From: CORFS HARB GRAHAM: From: LAWSON ST TO: CUL OR SAC GRAHAM: From: CORFS HARB GRAHAM: From: CORFS HARB GRAHAM: From: CORFS HARB GRAHAM: From: GRAHAM:	,
POLARIS: From: APOLLO DR To: END PITT: From: PETERSON RD To: PITT SQUARE (NORTH) COFFS HARB PITT: From: PETERSON RD To: END COFFS HARB RODIE: From: END OF KERB & GUTTER To: GLYNN ST PALM: From: VALLEY ST To: END OF RD VALLEY: From: 54.2 To: RIDGE ST BENNETTS: From: CORAMBA RD To: 100 GRAHAM: From: SH.1 10 NTH To: DIAMOND HEAD DR MORGANS: From: GRAHAM DR To: 700M HASKINS LANE: From: NELSON ST To: GORDON ST LAKE VIEW: From: SAFETY BEACH AVE To: PANORAMA PDE TOTAL FOR 2026-27 MOONEE: From: HIGH ST To: SCARBA ST NILE: From: MOORE ST To: JARRETT ST BANKSIA: From: TURPENTINE AVE To: FAWCETT ST LOWER BUCCA: From: MAPLE RD To: IRONBARK AVE BIAMOND HEAD: From: BELLGROVE ST To: ELEVENTH AVE KIDD: From: SECOND AVE To: ELEVENTH AVE MOUNT BROWNE: From: CARBA BEACH PLAZA ENT To: BURKE ST GRAHAM: From: COFFS HARB KIDD: From: ARTHUR ST To: ALEXANDER ST WOOLGOOLG SCHAFER: From: LAWSON ST TO: GORDON ST WOOLGOOLG SCHAFER: From: COFFS HARB MOONEE MOONE	536,225 GA 9.875
POLARIS: From: APOLLO DR To: END PITT: From: PETERSON RD To: PITT SQUARE (NORTH) COFFS HARB PITT: From: PETERSON RD To: END COFFS HARB RODIE: From: END OF KERB & GUTTER To: GLYNN ST PALM: From: VALLEY ST To: END OF RD VALLEY: From: 54.2 To: RIDGE ST BENNETTS: From: CORAMBA RD To: 100 GRAHAM: From: SH.1 0 NTH To: DIAMOND HEAD DR MORGANS: From: GRAHAM DR To: 700M HASKINS LANE: From: NELSON ST To: GORDON ST LAKE VIEW: From: SAFETY BEACH AVE To: PANORAMA PDE TOTAL FOR 2026-27 MOONEE: From: HIGH ST To: SCARBA ST NILE: From: MOORE ST To: JARRETT ST BANKSIA: From: TURPENTINE AVE To: END BEACH: From: BOUNDARY ST To: FAWCETT ST LOWER BUCCA: From: MAPLE RD To: IRONBARK AVE BLIZABETH: From: BH1G NOVE ST To: ELEVENTH AVE HEADLAND: From: SH10 To: BEACH RD KIDD: From: SECOND AVE To: ELEVENTH AVE POLLACK: From: ARTHUR ST To: GULDE SAC MOUNT BROWNE: From: (JABOH CL) 1240 To: 1780 RARNGI BARK BEACH: From: ARTHUR ST To: GULDE SAC MOUNT BROWNE: From: CJABOH CL) 1240 To: 1780 RARNGI BARK BEACH: From: PARK BEACH PLAZA ENT To: BURKE ST GRAHAM: From: CORFS HARB BARK BEACH: From: CJABOH CL) 1240 To: 1780 RARNGI PARK BEACH: From: CJABOH CL) 1240 To: 1780 RARNGI PARK BEACH: From: CORFS HARB BAILEY: From: CORFS H	,
POLARIS: From: APOLLO DR TO: END PITT: From: PETERSON RD To: PITT SQUARE (NORTH) COFFS HARB RODIE: From: ISLES DR To: END COFFS HARB RODIE: From: END OF KERB & GUTTER TO: GLYNN ST PALM: From: VALLEY ST To: END OF RD VALLEY: From: 54.2 To: RIDGE ST BENNETTS: From: CORAMBA RD To: 100 GRAHAM: From: S.H. 10 NTH To: DIAMOND HEAD DR ANDY BEAC MORGANS: From: NELSON ST TO: GORDON ST MOSONE: From: NELSON ST TO: PANORAMA PD NTH BEACHE TOTAL FOR 2026-27 MOONEE: From: HIGH ST To: SCARBA ST NILE: From: BOUNDARY ST TO: END BEACH: From: BOUNDARY ST TO: FAWCETT ST LOWER BUCCA: From: 3470 To: 3988 MOONEE DIAMOND HEAD: From: BELLGROVE ST TO: ELEVENTH AVE HEADLAND: From: SHTON ST TO: ALEXANDER ST WOOLGOOLG SCHAFER: From: ARTHUR ST TO: ALEXANDER ST WOOLGOOLG SCHAFER: From: LAWSON ST TO: CUDE SAC MOUNT BROWNE: From: (JABOH CL) 1240 To: 1780 RARANGI SHARRANGI SHARRANGI SHARRANGI SHARRANGI SHARRANGI SHARRANGI SHARRANGI SHEARER: From: CORFS HARB BAILEY: From: CORFS HARB MOONEE SANDY BEAC SANDY BE	
POLARIS: From : APOLLO DR TO : END POLARIS: From : PETERSON RD TO : PITT SQUARE (NORTH) COFFS HARB PITT : From : PETERSON RD TO : PITT SQUARE (NORTH) COFFS HARB RODIE: From : ISLES DR TO : END COFFS HARB BRODIE: From : END OF KERB & GUTTER TO : GLYNN ST COFFS HARB PALM: From : VALLEY ST TO : END OF RD VALLEY: From : 54.2 TO : RIDGE ST COFFS HARB BENNETTS: From : CORAMBA RD TO : 100 COFFS HARB BENNETTS: From : GRAHAM DR TO : 700M GRAHAM: From : S.H. 10 NTH TO : DIAMOND HEAD DR MORGANS: From : RELSON ST TO : GORDON ST LAKE VIEW: From : SAFETY BEACH AVE TO : PANORAMA PDE TOTAL FOR 2026-27 MOONEE: From : HIGH ST TO : SCARBA ST NILE: From : MOORE ST TO : JARRETT ST COFFS HARB BANKSIA: From : TURPENTINE AVE TO : END BEACH: From : BOUNDARY ST TO : FAWCETT ST LOWER BUCCA: From : 3470 TO : 3988 MOONEE LIZABETH: From : BELLGROVE ST TO : ELEVENTH AVE BEALDAND: From : BELLGROVE ST TO : ELEVENTH AVE KIDD: From : SECOND AVE TO : ELEVENTH AVE KIDD: From : SECOND AVE TO : ELEVENTH AVE POLLACK: From : ARTHUR ST TO : CUL DE SAC MOUNT BROWNE: From : (JABOH CL) 1240 TO : 1780 KARANGI PARK BEACH: From : DARK BEACH PLAZA ENT TO : BURKE ST GRAHAM: From : DIAMOND HEAD DR TO : JOHNSONS RD SANDY BEAC SANDY BEAC GRAHAM: From : DARK BEACH PLAZA ENT TO : BURKE ST GRAHAM: From : DARK BEACH ST TO : CUL DE SAC MOUNT BROWNE: From : CORFE ST TO : MARTIN ST RED ROCK MOUNT BROWNE: From : CORFE ST TO : GORDON ST COFFS HARB GRAHAM: From : DARK BEACH PLAZA ENT TO : BURKE ST GRAHAM: From : DARK BEACH PLAZA ENT TO : BURKE ST GRAHAM: From : DARK BEACH PLAZA ENT TO : BURKE ST GRAHAM: From : DARK BEACH PLAZA ENT TO : SURKE ST GRAHAM: From : DARK BEACH PLAZA ENT TO : SURKE ST GRAHAM: From : DARK BEACH PLAZA ENT TO : SURKE ST GRAHAM: From : DARK BEACH PLAZA ENT TO : SURKE ST GRAHAM: From : DARK BEACH PLAZA ENT TO : SURKE ST GRAHAM: From : CORFE ST TO : MARTIN ST RED ROCK MOUNT BROWNE: From : 2790 TO : 2970 KARANGI SHEARER: From : LINDEN AVE TO : END GRAHER: FOORTING TO SAWELL GREAVES: From : LINDEN A	,
POLARIS: From: APOLLO DR TO: END POLARIS: From: PETERSON RD To: PITT SQUARE (NORTH) COFFS HARB PITT: From: PETERSON RD To: PITT SQUARE (NORTH) COFFS HARB BRODIE: From: END OF KERB & GUTTER To: GLYNN ST COFFS HARB BRODIE: From: VALLEY ST To: END OF RD COFFS HARB PALM: From: VALLEY ST To: END OF RD COFFS HARB PALM: From: VALLEY ST To: END OF RD COFFS HARB PALM: From: S4.2 To: RIDGE ST COFFS HARB BENNETTS: From: CORAMBA RD To: 100 COFFS HARB BENNETTS: From: CORAMBA RD To: 100 GRAHAM: From: S.H. 10 NTH To: DIAMOND HEAD DR ANDY BEAC MORGANS: From: GRAHAM DR To: 700M HASKINS LANE: From: NELSON ST To: GORDON ST LAKE VIEW: From: SAFETY BEACH AVE To: PANORAMA PDE TOTAL FOR 2026-27 MOONEE: From: HIGH ST To: SCARBA ST NILE: From: MOORE ST To: JARRETT ST COFFS HARB BANKSIA: From: TURPENTINE AVE To: END BEACH: From: BOUNDARY ST To: FAWCETT ST LOWER BUCCA: From: 3470 To: 3988 MOONEE DIAMOND HEAD: From: MAPLE RD TO: IRONBARK AVE SANDY BEAC BLIZABETH: From: BELLGROVE ST TO: ELEVENTH AVE MADDIANOND HEAD: From: SH10 To: BEACH RD KIDD: From: SECOND AVE To: ELEVENTH AVE POLLACK: From: ARTHUR ST To: CUL DE SAC MOUNT BROWNE: From: (JABOH CL) 1240 To: 1780 KARANGI PARK BEACH: From: PARK BEACH PLAZA ENT TO: BURKE ST GRAHAM: From: DIAMOND HEAD DR TO: JOHNSONS RD SANDY BEAC GRAHAM: From: CORFE ST TO: MARTIN ST RED ROCK MOUNT BROWNE: From: 2790 To: 2970 KARANGI SHEARER: From: 160 To: 708 ELEVENTH: From: 160 To: 708 ELEVENTH: From: MAY ST TO: ELIZABETH ST SAWTELL	126,825
POLARIS: From : APOLLO DR TO : END POLARIS: From : PETERSON RD To : PITT SQUARE (NORTH) COFFS HARB ROLLISON: From : ISLES DR To : END BRODIE: From : END OF KERB & GUTTER TO : GLYNN ST COFFS HARB PALM: From : VALLEY ST To : END OF RD VALLEY: From : 54.2 To : RIDGE ST BENNETTS: From : CORAMBA RD To : 100 COFFS HARB BENNETTS: From : CORAMBA RD To : 100 GRAHAM: From : S.H. 10 NTH To : DIAMOND HEAD DR ANDY BEAC MORGANS: From : RELSON ST To : GORDON ST WOOLGOOLG LAKE VIEW: From : SAFETY BEACH AVE To : PANORAMA PDE NTH BEACHE TOTAL FOR 2026-27 MOONEE: From : HIGH ST TO : SCARBA ST NILE: From : MOORE ST TO : JARRETT ST BANKSIA: From : TURPENTINE AVE TO : END BEACH: From : BOUNDARY ST TO : FAWCETT ST LOWER BUCCA: From : 3470 TO : 3988 MOONEE LIZABETH: From : BELLGROVE ST TO : ELEVENTH AVE BLIZABETH: From : SH10 TO : BEACH RD KIDD: From : SECOND AVE TO : ELEVENTH AVE SAWTELL HEADLAND: From : ARTHUR ST TO : ALEXANDER ST WOOLGOOLG SCHAFER: From : LAWSON ST TO : CUL DE SAC MOUNT BROWNE: From : DARK BEACH PLAZA ENT TO : BURKE ST GRAHAM: From : DIAMOND HEAD DR TO : JOHNSONS RD NINE LANE: From : DARK BEACH PLAZA ENT TO : BURKE ST GRAHAM: From : DIAMOND HEAD DR TO : JOHNSONS RD NINE LANE: From : COFFS HARB BAILEY: From : CORFE ST TO : MARTIN ST RED ROCK MOUNT BROWNE: From : CORFE ST TO : MARTIN ST RED ROCK MOUNT BROWNE: From : CORFE ST TO : MARTIN ST RED ROCK MOUNT BROWNE: From : 2790 TO : 2970 KARANGI SHEARER: From : 160 TO : 708	76,220
POLARIS: From: APOLLO DR To: END POLARIS: From: PETERSON RD To: PITT SQUARE (NORTH) COFFS HARB PITT: From: PETERSON RD To: PITT SQUARE (NORTH) COFFS HARB BRODIE: From: END OF KERB & GUTTER To: GLYNN ST PALM: From: VALLEY ST To: END OF RD VALLEY: From: 54.2 To: RIDGE ST BENNETTS: From: CORAMBA RD To: 100 GRAHAM: From: S.H. 10 NTH To: DIAMOND HEAD DR BANDY BEACH MORGANS: From: GRAHAM DR To: 700M HASKINS LANE: From: NELSON ST To: GORDON ST LAKE VIEW: From: SAFETY BEACH AVE To: PANORAMA PDE TOTAL FOR 2026-27 MOONEE: From: HIGH ST To: SCARBA ST NILE: From: MOORE ST To: JARRETT ST BANKSIA: From: TURPENTINE AVE To: END BEACH: From: BOUNDARY ST To: FAWCETT ST LOWER BUCCA: From: 3470 To: 3988 MOONEE DIAMOND HEAD: From: MAPLE RD To: IRONBARK AVE ELIZABETH: From: BELLGROVE ST To: ELEVENTH AVE MIDD: From: SECOND AVE To: ELEVENTH AVE POLLACK: From: ARTHUR ST To: ALEXANDER ST WOOLGOOLG KARANGI PARK BEACH: From: DIAMOND HEAD RS KARANGI PARK BEACH: From: DIAMOND HEAD RS COFFS HARB SAMPHIRE SAWTELL SAWTELL SAWTELL FOLLACK: From: ARTHUR ST To: ALEXANDER ST WOOLGOOLG KARANGI PARK BEACH: From: DIAMOND HEAD DR To: JOHNSONS RD SANDY BEAC MOUNT BROWNE: From: CORAL AVE To: LUCAS AVE FORD: From: COFFS HARB BAILEY: From: CORFE ST To: MARTIN ST RED ROCK MOUNT BROWNE: From: CORFE ST To: MARTIN ST RED ROCK MOUNT BROWNE: From: CORFE ST To: MARTIN ST RED ROCK MOUNT BROWNE: From: CORFE ST To: MARTIN ST RED ROCK MOUNT BROWNE: From: CORFE ST To: MARTIN ST RED ROCK MOUNT BROWNE: From: CORFE ST To: MARTIN ST RED ROCK MOUNT BROWNE: From: CORFE ST To: MARTIN ST RED ROCK MOUNT BROWNE: From: CORFE ST To: MARTIN ST RED ROCK MOUNT BROWNE: From: CORFE ST To: MARTIN ST RED ROCK MOUNT BROWNE: From: CORFE ST TO: MARTIN ST RED ROCK MOUNT BROWNE: From: CORFE ST TO: MARTIN ST RED ROCK MOUNT BROWNE: From: CORFE ST TO: MARTIN ST	150,640
POLARIS: From: APOLLO DR To: END POLARIS: From: PETERSON RD To: PITT SQUARE (NORTH) COFFS HARB PITT: From: PETERSON RD To: PITT SQUARE (NORTH) COFFS HARB BRODIE: From: END OF KERB & GUTTER To: GLYNN ST COFFS HARB PALM: From: VALLEY ST To: END OF RD VALLEY: From: 54.2 To: RIDGE ST BENNETTS: From: CORAMBA RD To: 100 COFFS HARB BENNETTS: From: GRAHAM DR To: 700M MORGANS: From: RELSON ST To: GORDON ST WOOLGOOLG HASKINS LANE: From: NELSON ST To: PANORAMA PDE NTH BEACHE TOTAL FOR 2026-27 MOONEE: From: HIGH ST To: SCARBA ST NILE: From: MOORE ST To: JARRETT ST BANKSIA: From: TURPENTINE AVE To: END BEACH: From: BOUNDARY ST To: FAWCETT ST LOWER BUCCA: From: 3470 To: 3988 MOONEE DIAMOND HEAD: From: MAPLE RD To: IRONBARK AVE ELIZABETH: From: BELLGROVE ST To: ELEVENTH AVE HEADLAND: From: SH10 To: BEACH RD KIDD: From: SECOND AVE To: ELEVENTH AVE POLLACK: From: ARTHUR ST To: CUL DE SAC MOUNT BROWNE: From: (JABOH CL) 1240 To: 1780 KARANGI PARK BEACH: From: DIAMOND HEAD DR To: JOHNSONS RD NANDY BEAC SANDY BEAC KARANGI PARK BEACH: From: DARK BEACH PLAZA ENT To: BURKE ST GOFFS HARB GRAHAM: From: CORFE ST To: MARTIN ST RED ROCK FORD: From: CORFE ST To: MARTIN ST RED ROCK	GA 235,640
POLARIS: From: APOLLO DR To: END POLARIS: From: PETERSON RD To: PITT SQUARE (NORTH) COFFS HARB PITT: From: PETERSON RD To: PITT SQUARE (NORTH) COFFS HARB COLLISON: From: ISLES DR To: END BRODIE: From: END OF KERB & GUTTER To: GLYNN ST COFFS HARB PALM: From: VALLEY ST To: END OF RD VALLEY: From: 54.2 To: RIDGE ST BENNETTS: From: CORAMBA RD To: 100 COFFS HARB GRAHAM: From: S.H. 10 NTH To: DIAMOND HEAD DR SANDY BEAC MORGANS: From: GRAHAM DR To: 700M HASKINS LANE: From: NELSON ST To: GORDON ST WOOLGOOLG LAKE VIEW: From: SAFETY BEACH AVE To: PANORAMA PDE NTH BEACHE TOTAL FOR 2026-27 MOONEE: From: HIGH ST To: SCARBA ST NILE: From: MOORE ST To: JARRETT ST BANKSIA: From: TURPENTINE AVE To: END BEACH: From: BOUNDARY ST To: FAWCETT ST LOWER BUCCA: From: 3470 To: 3988 MOONEE LIZABETH: From: BELLGROVE ST To: ELEVENTH AVE BLIZABETH: From: SH10 To: BEACH RD KIDD: From: SECOND AVE To: ELEVENTH AVE POLLACK: From: ARTHUR ST To: ALEXANDER ST WOOLGOOLG SCHAFER: From: LAWSON ST To: CUL DE SAC MOUNT BROWNE: From: JABOH CL) 1240 To: 1780 KARANGI PARK BEACH: From: DIAMOND HEAD DR To: JOHNSONS RD SANDY BEAC GRAHAM: From: CORAL AVE To: LUCAS AVE COFFS HARB BAILEY: From: CORAL AVE To: LUCAS AVE COFFS HARB BAILEY: From: CORAL AVE To: LUCAS AVE COFFS HARB BAILEY: From: CORAL AVE To: LUCAS AVE COFFS HARB BAILEY: From: CORAL AVE To: LUCAS AVE COFFS HARB BAILEY: From: CORAL AVE To: LUCAS AVE COFFS HARB BAILEY: From: CORAL AVE To: LUCAS AVE COFFS HARB BAILEY: From: CORAL AVE To: LUCAS AVE COFFS HARB BAILEY: From: CORAL AVE To: LUCAS AVE COFFS HARB BAILEY: From: CORAL AVE To: LUCAS AVE COFFS HARB BAILEY: From: CORAL AVE To: LUCAS AVE COFFS HARB	71,100
POLARIS: From: APOLLO DR To: END POLARIS: From: PETERSON RD To: PITT SQUARE (NORTH) COFFS HARB PITT: From: PETERSON RD To: PITT SQUARE (NORTH) COFFS HARB BRODIE: From: END OF KERB & GUTTER To: GLYNN ST COFFS HARB PALM: From: VALLEY ST To: END OF RD VALLEY: From: 54.2 To: RIDGE ST BENNETTS: From: CORAMBA RD To: 100 COFFS HARB GRAHAM: From: S.H. 10 NTH To: DIAMOND HEAD DR SANDY BEAC MORGANS: From: GRAHAM DR To: 700M HASKINS LANE: From: NELSON ST To: GORDON ST WOOLGOOLG LAKE VIEW: From: SAFETY BEACH AVE To: PANORAMA PDE NTH BEACHE TOTAL FOR 2026-27 MOONEE: From: HIGH ST To: SCARBA ST NILE: From: MOORE ST To: JARRETT ST BANKSIA: From: TURPENTINE AVE To: END BEACH: From: BOUNDARY ST To: FAWCETT ST LOWER BUCCA: From: 3470 To: 3988 MOONEE LIZABETH: From: BELLGROVE ST To: ELEVENTH AVE BEACH SAPPHIRE KIDD: From: SECOND AVE To: ELEVENTH AVE POLLACK: From: ARTHUR ST To: CUL DE SAC MOUNT BROWNE: From: (JABOH CL) 1240 To: 1780 KARANGI PARK BEACH: From: DIAMOND HEAD DR To: JOHNSONS RD NANDY BEAC SANDY BEAC KARANGI PARK BEACH: From: DIAMOND HEAD DR To: JOHNSONS RD NANDY BEAC SANDY BEAC SANDY BEAC SAPPHIRE KARANGI PARK BEACH: From: CARABA ST TO: BURKE ST COFFS HARB SANDY BEAC SAPPHIRE SAWTELL POLLACK: From: ARTHUR ST To: CUL DE SAC MOUNT BROWNE: From: (JABOH CL) 1240 To: 1780 KARANGI PARK BEACH: From: DIAMOND HEAD DR To: JOHNSONS RD NANDY BEAC SANDY BEAC SANDY BEAC SANDY BEAC SANDY BEAC RED ROCK MOUNT BROWNE: From: (JABOH CL) 1240 To: 1780 SANDY BEAC SANDY BEAC SANDY BEAC SANDY BEAC SANDY BEAC RED ROCK MOUNT BROWNE: From: DIAMOND HEAD DR To: JOHNSONS RD NANDY BEAC NINE LANE: From: EARL ST TO: GORDON ST COFFS HARB	171,100
POLARIS: From: APOLLO DR To: END POLARIS: From: PETERSON RD To: PITT SQUARE (NORTH) COFFS HARB PITT: From: PETERSON RD To: PITT SQUARE (NORTH) COFFS HARB BRODIE: From: END OF KERB & GUTTER To: GLYNN ST COFFS HARB PALM: From: VALLEY ST To: END OF RD VALLEY: From: 54.2 To: RIDGE ST BENNETTS: From: CORAMBA RD To: 100 COFFS HARB GRAHAM: From: S.H. 10 NTH To: DIAMOND HEAD DR SANDY BEAC MORGANS: From: GRAHAM DR To: 700M HASKINS LANE: From: NELSON ST To: GORDON ST WOOLGOOLG LAKE VIEW: From: SAFETY BEACH AVE To: PANORAMA PDE NTH BEACHE TOTAL FOR 2026-27 MOONEE: From: HIGH ST To: SCARBA ST NILE: From: MOORE ST To: JARRETT ST BANKSIA: From: TURPENTINE AVE To: END BEACH: From: BOUNDARY ST To: FAWCETT ST LOWER BUCCA: From: 3470 To: 3988 DIAMOND HEAD: From: MAPLE RD To: IRONBARK AVE ELIZABETH: From: BELLGROVE ST To: ELEVENTH AVE MIDD: From: SECOND AVE To: ELEVENTH AVE POLLACK: From: ARTHUR ST To: CUL DE SAC MOUNT BROWNE: From: DIAMOND HEAD DR To: JOHNSONS RD SANDY BEAC KARANGI PARK BEACH: From: DIAMOND HEAD DR To: JOHNSONS RD SANDY BEAC SANDY BEAC SANDY BEAC SANDY BEAC SAPPHIRE KARANGI PARK BEACH: From: LAWSON ST To: CUL DE SAC MOUNT BROWNE: From: DIAMOND HEAD DR To: JOHNSONS RD SANDY BEAC GRAHAM: From: DIAMOND HEAD DR To: JOHNSONS RD	,
POLARIS: From: APOLLO DR To: END POLARIS: From: PETERSON RD To: PITT SQUARE (NORTH) COFFS HARB PITT: From: PETERSON RD To: PITT SQUARE (NORTH) COFFS HARB COLLISON: From: ISLES DR To: END BRODIE: From: END OF KERB & GUTTER To: GLYNN ST COFFS HARB PALM: From: VALLEY ST To: END OF RD VALLEY: From: 54.2 To: RIDGE ST BENNETTS: From: CORAMBA RD To: 100 COFFS HARB GRAHAM: From: S.H. 10 NTH To: DIAMOND HEAD DR SANDY BEAC MORGANS: From: GRAHAM DR To: 700M HASKINS LANE: From: NELSON ST To: GORDON ST WOOLGOOLG LAKE VIEW: From: SAFETY BEACH AVE To: PANORAMA PDE NTH BEACHE TOTAL FOR 2026-27 MOONEE: From: HIGH ST To: SCARBA ST NILE: From: MOORE ST To: JARRETT ST BANKSIA: From: TURPENTINE AVE To: END BEACH: From: BOUNDARY ST To: FAWCETT ST LOWER BUCCA: From: 3470 To: 3988 MOONEE DIAMOND HEAD: From: MAPLE RD To: IRONBARK AVE ELIZABETH: From: BELLGROVE ST To: ELEVENTH AVE HEADLAND: From: SH10 To: BEACH RD KIDD: From: SECOND AVE To: ELEVENTH AVE POLLACK: From: ARTHUR ST To: CUL DE SAC MOUNT BROWNE: From: (JABOH CL) 1240 To: 1780 KARANGI PARK BEACH: From: PARK BEACH PLAZA ENT TO: BURKE ST COFFS HARB KARANGI PARK BEACH: From: PARK BEACH PLAZA ENT TO: BURKE ST COFFS HARB KOFFS HARB COFFS HARB SANDY BEAC SANDY BEAC SAPPHIRE KARANGI PARK BEACH: From: LAWSON ST TO: CUL DE SAC MOUNT BROWNE: From: (JABOH CL) 1240 To: 1780 KARANGI	
POLARIS: From: APOLLO DR To: END POLARIS: From: PETERSON RD To: PITT SQUARE (NORTH) COFFS HARB PITT: From: PETERSON RD To: PITT SQUARE (NORTH) COFFS HARB RODIE: From: END OF KERB & GUTTER To: GLYNN ST COFFS HARB PALM: From: VALLEY ST To: END OF RD VALLEY: From: 54.2 To: RIDGE ST BENNETTS: From: CORAMBA RD To: 100 COFFS HARB GRAHAM: From: S.H. 10 NTH To: DIAMOND HEAD DR MORGANS: From: GRAHAM DR To: 700M HASKINS LANE: From: NELSON ST To: GORDON ST WOOLGOOLG LAKE VIEW: From: SAFETY BEACH AVE To: PANORAMA PDE NTH BEACHE TOTAL FOR 2026-27 MOONEE: From: HIGH ST To: SCARBA ST NILE: From: MOORE ST To: JARRETT ST BANKSIA: From: TURPENTINE AVE To: END BEACH: From: BOUNDARY ST To: FAWCETT ST LOWER BUCCA: From: 3470 To: 3988 DIAMOND HEAD: From: MAPLE RD To: IRONBARK AVE ELIZABETH: From: BELLGROVE ST To: ELEVENTH AVE HEADLAND: From: SH10 To: BEACH RD KIDD: From: SECOND AVE To: ELEVENTH AVE POLLACK: From: ARTHUR ST To: CUL DE SAC MOUNT BROWNE: From: (JABOH CL) 1240 To: 1780 KARANGI	
POLARIS: From: APOLLO DR To: END POLARIS: From: PETERSON RD To: PITT SQUARE (NORTH) COFFS HARB PITT: From: PETERSON RD To: PITT SQUARE (NORTH) COFFS HARB RODIE: From: END OF KERB & GUTTER To: GLYNN ST COFFS HARB PALM: From: VALLEY ST To: END OF RD VALLEY: From: 54.2 To: RIDGE ST BENNETTS: From: CORAMBA RD To: 100 COFFS HARB GRAHAM: From: S.H. 10 NTH To: DIAMOND HEAD DR MORGANS: From: GRAHAM DR To: 700M HASKINS LANE: From: NELSON ST To: GORDON ST WOOLGOOLG LAKE VIEW: From: SAFETY BEACH AVE To: PANORAMA PDE NTH BEACHE TOTAL FOR 2026-27 MOONEE: From: HIGH ST To: SCARBA ST NILE: From: MOORE ST To: JARRETT ST BANKSIA: From: TURPENTINE AVE To: END BEACH: From: BOUNDARY ST To: FAWCETT ST LOWER BUCCA: From: 3470 To: 3988 DIAMOND HEAD: From: MAPLE RD To: IRONBARK AVE ELIZABETH: From: SH10 To: BEACH RD KIDD: From: SECOND AVE To: ELEVENTH AVE POLLACK: From: ARTHUR ST To: CLL DE SAC RED ROCK	226,800 BOUR 106,575
POLARIS: From: APOLLO DR To: END POLARIS: From: PETERSON RD To: PITT SQUARE (NORTH) COFFS HARB COLLISON: From: ISLES DR To: END BRODIE: From: END OF KERB & GUTTER To: GLYNN ST COFFS HARB PALM: From: VALLEY ST To: END OF RD VALLEY: From: 54.2 To: RIDGE ST BENNETTS: From: CORAMBA RD To: 100 COFFS HARB GRAHAM: From: S.H. 10 NTH To: DIAMOND HEAD DR SANDY BEAC MORGANS: From: GRAHAM DR To: 700M HASKINS LANE: From: NELSON ST To: GORDON ST LAKE VIEW: From: SAFETY BEACH AVE To: PANORAMA PDE TOTAL FOR 2026-27 MOONEE: From: HIGH ST To: SCARBA ST NILE: From: MOORE ST To: JARRETT ST BANKSIA: From: TURPENTINE AVE To: END BEACH: From: BOUNDARY ST To: GONBARK AVE BUSANDY BEAC LOWER BUCCA: From: MAPLE RD To: IRONBARK AVE ELIZABETH: From: BELLGROVE ST To: ELEVENTH AVE POLLACK: From: SECOND AVE To: ELEVENTH AVE POLLACK: From: SECOND AVE To: ELEVENTH AVE POLLACK: From: ARTHUR ST To: ALEXANDER ST WOOLGOOLG WOOLGOOLG SAPPHIRE KIDD: From: SECOND AVE To: ELEVENTH AVE SAWTELL POLLACK: From: ARTHUR ST TO: ALEXANDER ST WOOLGOOLG WOOLGOOLG SAPPHIRE WOOLGOOLG SAPPHIRE	45,760
POLARIS: From: APOLLO DR To: END POLARIS: From: PETERSON RD To: PITT SQUARE (NORTH) COFFS HARB COLLISON: From: ISLES DR To: END BRODIE: From: END OF KERB & GUTTER To: GLYNN ST COFFS HARB PALM: From: VALLEY ST To: END OF RD VALLEY: From: 54.2 To: RIDGE ST BENNETTS: From: CORAMBA RD To: 100 COFFS HARB GRAHAM: From: S.H. 10 NTH To: DIAMOND HEAD DR SANDY BEAC MORGANS: From: GRAHAM DR To: 700M HASKINS LANE: From: NELSON ST To: GORDON ST LAKE VIEW: From: SAFETY BEACH AVE To: PANORAMA PDE TOTAL FOR 2026-27 MOONEE: From: HIGH ST To: SCARBA ST NILE: From: MOORE ST To: JARRETT ST BANKSIA: From: TURPENTINE AVE To: END BEACH: From: BOUNDARY ST To: GONBARK AVE DIAMOND HEAD: From: MAPLE RD To: IRONBARK AVE ELIZABETH: From: BELLGROVE ST To: ELEVENTH AVE KIDD: From: SECOND AVE To: ELEVENTH AVE SAWTELL KIDD: From: SECOND AVE To: ELEVENTH AVE SAWTELL	, , , , , , , , , , , , , , , , , , , ,
POLARIS: From: APOLLO DR To: END POLARIS: From: PETERSON RD To: PITT SQUARE (NORTH) COFFS HARB PITT: From: PETERSON RD To: PITT SQUARE (NORTH) COFFS HARB BRODIE: From: ISLES DR To: END BRODIE: From: END OF KERB & GUTTER To: GLYNN ST COFFS HARB PALM: From: VALLEY ST To: END OF RD VALLEY: From: 54.2 To: RIDGE ST BENNETTS: From: CORAMBA RD To: 100 COFFS HARB BENNETTS: From: CORAMBA RD To: 100 GRAHAM: From: S.H. 10 NTH To: DIAMOND HEAD DR SANDY BEAC MORGANS: From: GRAHAM DR To: 700M HASKINS LANE: From: NELSON ST To: GORDON ST LAKE VIEW: From: SAFETY BEACH AVE To: PANORAMA PDE TOTAL FOR 2026-27 MOONEE: From: HIGH ST To: SCARBA ST NILE: From: MOORE ST To: JARRETT ST BANKSIA: From: TURPENTINE AVE To: END BEACH: From: BOUNDARY ST To: GONBARK AVE BIAMOND HEAD: From: MAPLE RD To: IRONBARK AVE BIAMOND HEAD: From: MAPLE RD To: ELEVENTH AVE SAPPHIRE	60,420
POLARIS: From: APOLLO DR To: END POLARIS: From: PETERSON RD To: PITT SQUARE (NORTH) COFFS HARB PITT: From: PETERSON RD To: PITT SQUARE (NORTH) COFFS HARB BRODIE: From: ISLES DR To: END BRODIE: From: END OF KERB & GUTTER To: GLYNN ST COFFS HARB PALM: From: VALLEY ST To: END OF RD VALLEY: From: 54.2 To: RIDGE ST BENNETTS: From: CORAMBA RD To: 100 COFFS HARB BENNETTS: From: CORAMBA RD To: 100 GRAHAM: From: S.H. 10 NTH To: DIAMOND HEAD DR SANDY BEAC MORGANS: From: GRAHAM DR To: 700M HASKINS LANE: From: NELSON ST To: GORDON ST LAKE VIEW: From: SAFETY BEACH AVE To: PANORAMA PDE TOTAL FOR 2026-27 MOONEE: From: HIGH ST To: SCARBA ST NILE: From: MOORE ST To: JARRETT ST BANKSIA: From: TURPENTINE AVE To: END BEACH: From: BOUNDARY ST To: GORDON COFFS HARB BUCCA: From: 3470 To: 3988 DIAMOND HEAD: From: MAPLE RD To: IRONBARK AVE ELIZABETH: From: BELLGROVE ST To: ELEVENTH AVE SAWTELL	71,250
POLARIS: From: APOLLO DR To: END POLARIS: From: PETERSON RD To: PITT SQUARE (NORTH) COFFS HARB COLLISON: From: ISLES DR To: END BRODIE: From: END OF KERB & GUTTER To: GLYNN ST COFFS HARB PALM: From: VALLEY ST To: END OF RD VALLEY: From: 54.2 To: RIDGE ST BENNETTS: From: CORAMBA RD To: 100 COFFS HARB GRAHAM: From: S.H. 10 NTH To: DIAMOND HEAD DR SANDY BEAC MORGANS: From: GRAHAM DR To: 700M HASKINS LANE: From: NELSON ST To: GORDON ST LAKE VIEW: From: SAFETY BEACH AVE To: PANORAMA PDE TOTAL FOR 2026-27 MOONEE: From: HIGH ST To: SCARBA ST NILE: From: MOORE ST To: JARRETT ST BANKSIA: From: TURPENTINE AVE To: END BEACH: From: BOUNDARY ST To: 3988 MOONEE DIAMOND HEAD: From: MAPLE RD To: IRONBARK AVE SANDY BEAC	113,520
POLARIS: From: APOLLO DR To: END POLARIS: From: PETERSON RD To: PITT SQUARE (NORTH) COFFS HARB COLLISON: From: ISLES DR To: END BRODIE: From: END OF KERB & GUTTER To: GLYNN ST COFFS HARB PALM: From: VALLEY ST To: END OF RD VALLEY: From: 54.2 To: RIDGE ST BENNETTS: From: CORAMBA RD To: 100 COFFS HARB GRAHAM: From: S.H. 10 NTH To: DIAMOND HEAD DR SANDY BEAC MORGANS: From: GRAHAM DR To: 700M HASKINS LANE: From: NELSON ST To: GORDON ST LAKE VIEW: From: SAFETY BEACH AVE To: PANORAMA PDE TOTAL FOR 2026-27 MOONEE: From: HIGH ST To: SCARBA ST NILE: From: MOORE ST To: JARRETT ST BANKSIA: From: TURPENTINE AVE To: END BEACH BEACH COFFS HARB SANDY BEAC COFFS HARB SANDY BEAC COFFS HARB SANDY BEAC SANDY BEAC OFFS HARB OFFS HARB SANDY BEAC OFFS HARB SANDY BEAC OFFS HARB OFF	,
POLARIS: From: APOLLO DR To: END POLARIS: From: PETERSON RD To: PITT SQUARE (NORTH) COFFS HARB COLLISON: From: ISLES DR To: END BRODIE: From: END OF KERB & GUTTER To: GLYNN ST COFFS HARB PALM: From: VALLEY ST To: END OF RD COFFS HARB PALM: From: 54.2 To: RIDGE ST COFFS HARB BENNETTS: From: CORAMBA RD To: 100 GRAHAM: From: S.H. 10 NTH To: DIAMOND HEAD DR SANDY BEAC MORGANS: From: GRAHAM DR To: 700M HASKINS LANE: From: NELSON ST To: GORDON ST LAKE VIEW: From: SAFETY BEACH AVE To: PANORAMA PDE TOTAL FOR 2026-27 MOONEE: From: HIGH ST To: SCARBA ST NILE: From: MOORE ST To: JARRETT ST BANKSIA: From: TURPENTINE AVE To: END COFFS HARB SCOFFS HARB SANDY BEAC SANDY BEAC COFFS HARB SANDY BEAC SANDY BEAC SANDY BEAC SANDY BEAC SANDY BEAC SANDY BEAC	249,600
POLARIS: From: APOLLO DR To: END POLARIS: From: APOLLO DR To: END COFFS HARB PITT: From: PETERSON RD To: PITT SQUARE (NORTH) COFFS HARB COLLISON: From: ISLES DR To: END BRODIE: From: END OF KERB & GUTTER To: GLYNN ST COFFS HARB BRODIE: From: VALLEY ST To: END OF RD COFFS HARB VALLEY: From: 54.2 To: RIDGE ST COFFS HARB BENNETTS: From: CORAMBA RD To: 100 COFFS HARB GRAHAM: From: S.H. 10 NTH To: DIAMOND HEAD DR SANDY BEAC MORGANS: From: GRAHAM DR To: 700M HASKINS LANE: From: NELSON ST To: GORDON ST LAKE VIEW: From: SAFETY BEACH AVE To: PANORAMA PDE TOTAL FOR 2026-27 MOONEE: From: HIGH ST To: SCARBA ST NILE: From: MOORE ST To: JARRETT ST COFFS HARB	GA 86,625
POLARIS: From: APOLLO DR To: END POLARIS: From: PETERSON RD To: PITT SQUARE (NORTH) COFFS HARB COLLISON: From: ISLES DR To: END BRODIE: From: END OF KERB & GUTTER To: GLYNN ST COFFS HARB BRODIE: From: VALLEY ST To: END OF RD COFFS HARB VALLEY: From: 54.2 To: RIDGE ST COFFS HARB BENNETTS: From: CORAMBA RD To: 100 GRAHAM: From: S.H. 10 NTH To: DIAMOND HEAD DR MORGANS: From: GRAHAM DR To: 700M HASKINS LANE: From: NELSON ST To: GORDON ST LAKE VIEW: From: SAFETY BEACH AVE To: PANORAMA PDE TOTAL FOR 2026-27 MOONEE: From: HIGH ST To: SCARBA ST COFFS HARB	CH 33,600
POLARIS: From: APOLLO DR To: END POLARIS: From: APOLLO DR To: END COFFS HARB PITT: From: PETERSON RD To: PITT SQUARE (NORTH) COFFS HARB COLLISON: From: ISLES DR To: END COFFS HARB BRODIE: From: END OF KERB & GUTTER To: GLYNN ST COFFS HARB PALM: From: VALLEY ST To: END OF RD COFFS HARB VALLEY: From: 54.2 To: RIDGE ST COFFS HARB BENNETTS: From: CORAMBA RD To: 100 COFFS HARB GRAHAM: From: S.H. 10 NTH To: DIAMOND HEAD DR MORGANS: From: GRAHAM DR To: 700M HASKINS LANE: From: NELSON ST To: GORDON ST LAKE VIEW: From: SAFETY BEACH AVE To: PANORAMA PDE TOTAL FOR 2026-27	BOUR 44,770
POLARIS: From: APOLLO DR To: END POLARIS: From: APOLLO DR To: END COFFS HARB PITT: From: PETERSON RD To: PITT SQUARE (NORTH) COFFS HARB COLLISON: From: ISLES DR To: END BRODIE: From: END OF KERB & GUTTER To: GLYNN ST COFFS HARB PALM: From: VALLEY ST To: END OF RD COFFS HARB VALLEY: From: 54.2 To: RIDGE ST BENNETTS: From: CORAMBA RD To: 100 GRAHAM: From: S.H. 10 NTH To: DIAMOND HEAD DR MORGANS: From: GRAHAM DR To: 700M HASKINS LANE: From: NELSON ST To: GORDON ST LAKE VIEW: From: SAFETY BEACH AVE To: PANORAMA PDE NTH BEACHE	
POLARIS: From: APOLLO DR To: END POLARIS: From: APOLLO DR To: END COFFS HARB PITT: From: PETERSON RD To: PITT SQUARE (NORTH) COFFS HARB COLLISON: From: ISLES DR To: END BRODIE: From: END OF KERB & GUTTER To: GLYNN ST COFFS HARB PALM: From: VALLEY ST To: END OF RD COFFS HARB VALLEY: From: 54.2 To: RIDGE ST BENNETTS: From: CORAMBA RD To: 100 GRAHAM: From: S.H. 10 NTH To: DIAMOND HEAD DR MORGANS: From: GRAHAM DR To: 700M HASKINS LANE: From: NELSON ST To: GORDON ST WOOLGOOLG	4,104,837
POLARIS : From : APOLLO DR To : END POLARIS : From : APOLLO DR To : END COFFS HARB PITT : From : PETERSON RD To : PITT SQUARE (NORTH) COFFS HARB COLLISON : From : ISLES DR To : END COFFS HARB BRODIE : From : END OF KERB & GUTTER To : GLYNN ST COFFS HARB PALM : From : VALLEY ST To : END OF RD VALLEY : From : 54.2 To : RIDGE ST BENNETTS : From : CORAMBA RD To : 100 GRAHAM : From : S.H. 10 NTH To : DIAMOND HEAD DR MORGANS : From : GRAHAM DR To : 700M SANDY BEAC	,
POLARIS: From: APOLLO DR To: END COFFS HARB POLARIS: From: PETERSON RD To: PITT SQUARE (NORTH) COFFS HARB COLLISON: From: ISLES DR To: END COFFS HARB BRODIE: From: END OF KERB & GUTTER To: GLYNN ST COFFS HARB PALM: From: VALLEY ST To: END OF RD COFFS HARB VALLEY: From: 54.2 To: RIDGE ST COFFS HARB BENNETTS: From: CORAMBA RD To: 100 COFFS HARB GRAHAM: From: S.H. 10 NTH To: DIAMOND HEAD DR SANDY BEAC	,
POLARIS: From: APOLLO DR To: END POLARIS: From: APOLLO DR To: END COFFS HARB PITT: From: PETERSON RD To: PITT SQUARE (NORTH) COFFS HARB COLLISON: From: ISLES DR To: END COFFS HARB BRODIE: From: END OF KERB & GUTTER To: GLYNN ST PALM: From: VALLEY ST To: END OF RD VALLEY: From: 54.2 To: RIDGE ST BENNETTS: From: CORAMBA RD To: 100 COFFS HARB	
POLARIS : From : APOLLO DR To : END COFFS HARB POLARIS : From : APOLLO DR To : END COFFS HARB PITT : From : PETERSON RD To : PITT SQUARE (NORTH) COFFS HARB COLLISON : From : ISLES DR To : END COFFS HARB BRODIE : From : END OF KERB & GUTTER To : GLYNN ST COFFS HARB PALM : From : VALLEY ST To : END OF RD COFFS HARB VALLEY : From : 54.2 To : RIDGE ST COFFS HARB	
POLARIS : From : APOLLO DR To : END COFFS HARB PITT : From : PETERSON RD To : PITT SQUARE (NORTH) COFFS HARB COLLISON : From : ISLES DR To : END COFFS HARB BRODIE : From : END OF KERB & GUTTER To : GLYNN ST COFFS HARB	
POLARIS : From : APOLLO DR To : END COFFS HARB PITT : From : PETERSON RD To : PITT SQUARE (NORTH) COFFS HARB COLLISON : From : ISLES DR To : END COFFS HARB	
POLARIS : From : APOLLO DR To : END COFFS HARB PITT : From : PETERSON RD To : PITT SQUARE (NORTH) COFFS HARB	3OUR 150,525
POLARIS : From : APOLLO DR To : END COFFS HARB	BOUR 147,110
h25	BOUR 116,171
IMOONEE	BOUR 104,594
LOWER BUCCA : FROM : CHANGE SEAL 52W TO : CHANGE SEAL MOONEE	396,918
PACIFIC : From : LAKES RD To : HOFMEIER CL WOOLGOOLG	
MOUNT BROWNE : From : 2970 To : 4200 KARANGI NASH LANE(NO 1) : From : NASH ST To : 287 STH KNOX ST WOOLGOOLG	587,485 GA 69,563
BEACH: From: RIVER ST To: SHORT ST WOOLGOOLG	

2026-27 2026-27 2026-27 2026-27 2026-27 2026-27 2026-27 2026-27 2026-27 2026-27 2026-27 2026-27 2026-27 2026-27 2026-27 2026-27

Appendix 2 - Proposed Capital Works Program - Other Transport Assets

other road assets renewal program

	current vote	ķ		
		year 1	year 2	year 3
kerbs	29,700	100,000	200,000	250,000
car parks	5,000	30,000	60,000	85,000
footpaths &				
cycleways	-	50,000	100,000	150,000
guard rail	-	30,000	60,000	110,000
	34,700	210,000	420,000	595,000

Note: for breakdown see other tabs

10 year kerb renewal program

Cond. 0 - Good Cond. 10 - Poor Cond

	Cond				
STREET NAME	0-10	length	renewal cost \$	available srv \$	year
Location			τοσι ψ	31 ν ψ	
DODINGT TO ATALEA AVE	•	2	250	400.000	
ROBIN ST TO AZALEA AVE YORK ST TO RICHMOND DR	9 9	3 4		100,000	year 1
EDINBURGH ST TO HOOD ST	9	3			
START KERB TO ROYAL PALMS DR	9	20	2400		
ROBIN ST TO AZALEA AVE	9	10			طبويا يسو وطفيف
BULTITUDE ST TO SCARBOROUGH ST	9	22			ut the srv, kerb
RIVER ST TO SHORT ST	9	15	1800	•	removed using ance funds
RIVER ST TO SHORT ST	9	20	2400	mamten	ance runus
O'KEEFE DR TO WINGARA DR	9	1			
ORLANDO ST (EAST) TO 300.0 M	9	3			
TURON PDE (NTH) TO NEWMAN ST SHORT ST TO ROAD NARROWS	9 9	15 20	1800 2400		
CURACOA ST TO END	9	10			
BRAY ST TO BERNE CL	9	4			
MOONEE BEACH RD TO DAWN DVE	9	6			
TURON PDE (NTH) TO NEWMAN ST	9	5	600		
CORAL AVE TO JUNE ST	9	1	120		
JACK LADD ST TO GREEN LEA CRES (STH)	9	50	6000		
BULTITUDE ST TO SCARBOROUGH ST	9	10			
BULTITUDE ST TO SCARBOROUGH ST	9	10			
JOYCE ST. TO DIANNE CL	9	3			
JOYCE ST TO DIANNE CL PETER CL TO OXLEY PL	9 9	5 2	600		
GORDON ST TO EARL ST	9	15	240 1800		
AMAROO CR TO BANGALEE CR	9	5			
HULBERTS RD TO MIRROOLA CR	9	2			
REID DR TO GREENLINKS AVE	9	3			
PLANTATION AVE TO ANN ST	9	10	1200		
SEVENTH AVE TO ELIZABETH ST	9	3	360		
GORDON ST TO EARL ST	9	3			
END ROUNDABOUT EARL ST TO START ROUNDABOUT GORDON ST	9	3			
BEACH ST TO TURON PDE	9	3			
SHORT ST TO BULTITUDE ST BEACH ST TO SHORT ST	9 9	5 8	600 960		
BEACH ST TO SHORT ST	9	14			
SECOND AVE TO BELLGROVE ST	9	8			
TOORMINA RD TO NARIAH CR	9	6	720		
TOORMINA RD TO NYAH PL	9	20	2400		
ALKINA ST TO MERINDA AVE	9	22	2640		
CANOMIE ST TO HEADLAND RD	9	9	1080		
RICHMOND DR TO NAMBUCCA AVE	9	10			
NYMBOIDA CL TO KARUAH AVE	9 9	3			
MANNING AVE TO TWEED CL DEBORAH CL TO RAYMOND ST	9	3 45			
JACK LADD ST TO GREEN LEA CRES (STH)	9	15			
BAILEY AVE TO JACK LADD ST	9	22			
BERYL ST TO BAILEY AVE	9	9	1080		
MEADOW ST. TO COMBINE ST.	9	9	1080		
PET PORPOISE POOL TO START BRIDGE	9	4	480		
BRODIE DR TO SERVICE RD	9	8			
SERVICE RD TO END OF KERB	9	6			
HOGBIN DR TO DIBBS ST	9	4			
MOONEE ST TO GRAFTON ST SHORT ST TO BULTITUDE ST	9 9	5 2			
END OF KERB TO MILDURA ST	9	4			
START KERB TO END KERB	9	10			
HULBERTS RD TO MIRROOLA CR	9	1			
NEWCASTLE DR TO END OF KERB & GUTTER	9	3	360		
TOLHURST PL TO AUBREY CR	9	0.5	60		
COMBINE ST. TO MCLEAN ST.	9	2			
NIMBIN PL TO GRAFTON ST	9	5			
SCARBOROUGH ST TO BOUNDRY ST	9	10			
KORORA SCHOOL DR TO START CONCRETE F O'KEEFE DR TO WINGARA DR	9 9	3 15			
J.LL. I St. 10 Willowith	•	13	1000		

HIGHWAY TO START OF KERB	9	2	240		
THIRTEENTH AVE TO MAY ST	9	5	600		
THIRTEENTH AVE TO MAY ST	9	4	480		
NEWCASTLE DR TO END OF KERB & GUTTER	9	6	720		
LONG ST TO ALEXANDER ST PLANTATION AVE TO ANN ST	9 9	8	960		
PLANTATION AVE TO ANN ST	9	10 8	1200 960		
PLANTATION AVE TO ANN ST	9	6	720		
KATHERINE CL TO FREDERICK ST	9	35	4200		
START A/C TO SHEPHARDS LANE	9	10	1200		
COFF ST TO HIGH ST	9	1	120		
JACK LADD ST TO GREEN LEA CRES (STH)	9	60	7200		
DAMLEN ST TO START AC	9	10	1200		
DYER ROAD TO MURPHY CRES	9	3	360		
MEADOW ST. TO COMBINE ST.	9	3	360		
BRODIE DR TO SERVICE RD	9	5	600		
ORLANDO ST (EAST) TO 300.0 M	9	5	600		
HOOD ST TO EDGAR ST	9	3	360		
EDGAR ST TO ORLANDO ST	9	10	1200		
COLLINGWOOD ST TO EDINBURGH ST	9	3	360		
CORAMBA RD TO MCCANNS BRIDGE	9	5	600		
WOODHOUSE RD TO WANSBOROUGH AVE	9	6	720		
HIGH ST TO COLLINGWOOD ST	9	3	360		
PARK AVE TO ALBANY ST NELSON ST TO WATERLOO ST	9 9	3 5	360 600		
BEACH ST TO TURON PDE	9	25	3000		
BEACH ST TO SCARBOROUGH ST	9	8	960		
START KERB TO SIMON ST	9	17	2040	200,000	year 2
BELLGROVE ST (STH) TO BELLGROVE ST (9	5	600	200,000	year 2
RAMORNIE DR TO KINTORIE CR	9	12	1440		
RAMORNIE DR TO KINTORIE CR	9	7	840		
LAKESIDE DR TO END	9	4	480		
LINKS AVE TO END	9	3	360		
PARKES DR (STH) TO ARDEN ST	9	16	1920		
PACIFIC AVE TO YORK ST	9	6	720		
KING ST TO END	9	5	600		
ARTHUR ST TO COLUMBUS CIRCUIT	9	6	720		
ARTHUR ST TO COLUMBUS CIRCUIT	9	1	120		
ANTARIES AVE (NTH) TO ABEL TASMAN DR	9	3	360		
WARRAWEE ST TO ALKINA ST MERINDA AVE TO NARDIE ST	9 9	4 6	480		
MERINDA AVE TO NARDIE ST	9	7	720 840		
TURON PDE STH. TO TURON PDE NTH	9	1	120		
TURON PDE (NTH) TO NEWMAN ST	9	1	120		
LAUREL ST TO BELLEVUE DR	9	4	480		
ARDEN ST TO KORORA BAY DR	9	15	1800		
ARDEN ST TO KORORA BAY DR	9	25	3000		
ELM ST TO MAPLE ST	9	4	480		
ELM ST TO MAPLE ST	9	2	240		
VERA DR (NTH) TO VERA DR (STH)	9	1	120		
ANTARIES AVE (STH) TO PERRY DR	9	1	120		
YORK ST TO PHILLIP ST	9	1	120		
VINCENT ST TO PRINCE ST	9	3	360		
CAR PARK ENTRANCE TO START AC	9	1	120		
MOORE ST TO NILE ST GORDON ST TO EARL ST	9 9	1 5	120 600		
AVENUE ST TO CURACOA ST	9	20	2400		
AVENUE ST TO CURACOA ST	9	5	600		
ROBERT GARRETT ST TO FERAN CRES	9	1	120		
MORRISON CL TO REID DR (SOUTH)	9	1	120		
RIDGE ST TO DIVIDED RD	9	5	600		
FIFTEENTH AVE TO SEVENTEENTH AVE	9	2	240		
LONG ST TO HILLVIEW CRES (WEST)	9	4	480		
ZARA PL TO CORAL AVE	9	3	360		
CORFE ST TO MARTIN ST	9	30	3600		
JEMALONG CRES TO RAMORNIE DR	9	2	240		
HIGH ST TO COLLINGWOOD ST	9	5	600		
SERVICE RD TO END OF KERB	9	10	1200		
MEADOW ST. TO COMBINE ST. MEADOW ST. TO HILL ST.	9 9	1 3	120 360		
ALBANY ST. TO LITTLE ST	9	3	360		
EDINBURGH ST TO HOOD ST	9	8	960		
2525	•	J	500		

JOYCE ST (STH) TO ROSEDALE RD (STH)	9	15	1800
JACK LADD ST TO GREEN LEA CRES (STH)	9 9	10 5	1200 600
CORAL AVE TO LUCAS AVE RIDGE ST TO DIVIDED RD	9	6	720
RIDGE ST TO DIVIDED RD	9	5	600
COMBINE ST TO PETERSON RD	9	5	600
BEACH ST TO SHORT ST	9	25	3000
SPICER CL TO KINGFISHER CL	9	2	240
BONVILLE WATERS DR TO CUL DE SAC	9	1	120
TOM ALBERT PL TO MOLLER DR	9	2	240
TOM ALBERT PL TO MOLLER DR	9	10	1200
GILLIBRI CR (NTH) TO TINDARRA DR (NT	9	1	120
MERINDA AVE TO NARDIE ST	9	7	840
NEPEAN CL TO KARUAH AVE	9	12	1440
BRADLEY ST TO RAYMOND ST	9	6	720
ELM ST TO BRADLEY ST	9	2	240
ELM ST TO BRADLEY ST	9	2	240
BRADLEY ST TO DEBORAH CL	9	3	360
HIGHWAY TO ELM ST	9	20	2400
JOYCE ST TO ZARA PL	9 9	5 2	600 240
JOYCE ST (STH) TO ROSEDALE RD (STH) ROSEDALE RD (STH) TO CALALA PL	9	28	3360
GREEN LEA CRES (STH) TO JACKSON PL	9	9	1080
DYER ROAD TO MURPHY CRES	9	23	2760
MEADOW ST. TO COMBINE ST.	9	5	600
NORTH BOAMBEE DR TO KEONA CRC	9	2	240
ROBERT GARRETT ST TO FERAN CRES	9	2	240
MOORE ST TO NILE ST	9	12	1440
MEADOW ST TO END	9	5	600
FIRST AVE TO FOURTH AVE	9	8	960
GALE ST TO KEEVERS CL	9	3	360
GALE ST TO KEEVERS CL	9	3	360
THOMPSONS RD TO GREENLINKS AVE	9	3	360
CORIEDALE DR TO ROMNEY CL	9	2	240
BICKNELL DR TO END	9	3	360
TALOUMBI RD TO END	9	3	360
DIGGERS BCH RD TO COCKLE COURT	9	2	240
BAY DR TO SH10 ARDEN ST TO PARKES DR (NTH)	9 9	10 3	1200 360
WARRAWEE ST TO ELOUERA DR	9	15	1800
WOODHOUSE RD TO END	9	3	360
ARRAWARRA RD TO END	9	4	480
NTH BELLGROVE ST TO BELLGROVE ST (NT	9	2	240
PLAYFORD AVE TO DUNCAN CL	9	2	240
LINKS AVE TO END	9	5	600
FIRST AVE TO FOURTH AVE	9	0.3	36
86M TO END	9	2	240
HIGH ST TO END	9	6	720
PACIFIC ST TO 364M	9	3	360
PACIFIC ST TO 364M	9	6	720
HUBBARD ST TO BARNES ST	9	5	600
SARE ST TO SMAILS CL	9	3	360
MATHEWS PARADE TO NILAND CRS MATHEWS PARADE TO END	9 9	8 2	960 240
PACIFIC ST TO 364M	9	20	2400
ARGYLL ST (EST) TO ARGYLL ST (WST)	9	3	360
ARGYLL ST TO END	9	1	120
ARGYLL ST TO END	9	4	480
BRAY ST TO KURRAJONG ST	9	8	960
BICKNELL DR TO END	9	1	120
TALOUMBI RD TO WILGA PL	9	25	3000
FIRMAN DR TO BAY DR	9	1	120
COLUMBUS CIRCUIT TO PARK BEACH RD	9	2	240
GENTLE ST TO START A\C	9	1	120
BRODIE DR (NTH) TO LEE ST	9	1	120
JARRETT ST TO SHORT ST	9	1	120
218 TO END MASONARY PD. TO A/C	9 9	1	120
MASONARY RD TO A/C ROBY CL TO TOORMINA RD	9	1.5	120 180
RAMORNIE DR TO KINTORIE CR	9	1.5	180 120
ALVERSON CL TO LADY BELLMORE DR	9	2	240
MAY ST TO CIRCULAR AVE (WEST)	9	25	3000
·			

DIRRIGEREE CR (STH) TO DIRRIGEREE CR	9	6	720	
DIRRIGEREE CR (STH) TO DIRRIGEREE CR	9	5	600	
JARRETT ST TO VICTORIA ST	9	3	360	
DIRRIGEREE CR (STH) TO DIRRIGEREE CR	9	15	1800	
BAILEY AVENUE TO END	9	10	1200	
MCLEAN ST. TO HIGH ST.	9	5	600	
GREENLINKS AVE. TO END OF RD.	9	4	480	
HIGH ST TO BRIDGE	9	5	600	
PETERSON RD TO PITT SQUARE (NORTH)	9	5	600	
START KERB TO SIMON ST	9	6	720	
HUBBARD ST TO BARNES ST	9	12	1440	
NOTORIS PL TO ALVERSON CL	9	1	120	
SARE ST TO SMAILS CL	9	6	720	
SIMON ST TO DAMLEN ST	9	3	360	
TASMAN ST TO CARAVAN PARK ENT	9	25	3000	
TASMAN ST TO CARAVAN PARK ENT TASMAN ST TO CARAVAN PARK ENT	9 9	15 25	1800 3000	
MARTIN ST TO FLAHERTY ST	9	10	1200	
MARTIN ST TO FLAHERTY ST	9	3	360	
HOWEA CRT TO END	9	15	1800	
BONVILLE WATERS DR TO DAVID WATT CL	9	4	480	
DIRRIGEREE CR (STH) TO DIRRIGEREE CR	9	4	480	
KERB & GUTTER TO LALAGULI DR	9	15	1800	
WARRAWEE ST. TO ELOUERA DR	9	6	720	
BLUE WATER PL TO END	9	7	840	
KORORA BAY DR TO END	9	4	480	
LINKS AVE TO END	9	5	600	
JAMES SMALL DR TO END	9	1	120	
JAMES SMALL DR TO END	9	6	720	
DIGGERS BCH RD TO COCKLE COURT	9	6	720	
RICHMOND DR TO END	9	5	600	
RICHMOND DR TO END	9	5	600	
RICHMOND DR TO HIGHWAY	9	7	840	
SAN FRANCISCO AVE TO PACIFIC AVE	9	2	240	
FINCH CRES (STH) TO FINCH CRES (NTH)	9	3	360	
BRAY ST (WEST) TO BRAY ST (EAST)	9	4	480	
MALOUF CL TO END	9	3	360	
BRAY ST TO END	9	2	240	
BAILEY AVENUE TO END	9	3	360	
BAILEY AVENUE TO END END K&G TO JOYCE ST	9 9	7	840	
GREEN LEA CR (STH) TO GREEN LEA CR (9	35 3	4200 360	
GREEN LEA CR (STH) TO GREEN LEA CR (9	2	240	
CORAL AVE TO PLANTATION AVE	9	6	720	
BAILEY AVE TO CORAL AVE	9	8	960	
BAILEY AVE TO CORAL AVE	9	5	600	
MARCIA ST TO PRINCE JAMES AVE	9	30	3600	
BERYL ST TO CHURINGA PL	9	4	480	
MURRAY DR (EAST) TO MURRAY DR (WEST)	9	15	1800	
MURRAY DR (EAST) TO MURRAY DR (WEST)	9	5	600	
TASMAN AVE TO END	9	6	720	
COMBINE ST TO END	9	6	720	
ORMAN CL TO COMBINE ST (WEST)	9	3	360	
ORMAN CL TO COMBINE ST (WEST)	9	4	480	
KING ST TO END	9	5	600	
AZALEA AVE TO LEA CL	9	15	1800	
MEADOW ST TO END	9	2	240	
SAND ST. TO END OF RD.	9	6	720	
CASSANDRA CL TO END OF RD	9	6	720	
NILE ST TO JARRETT ST	9	5	600	
			0	
			0	
AVENUE : From : 118.6 To : EARL ST	9	13	1560	
BELLGROVE : From : CIRCULAR AVE (EAST) To : ELIZABETH ST	9	81	9720	
BELLGROVE : From : CIRCULAR AVE (EAST) To : ELIZABETH ST	9	81	9720	
BELLGROVE : From : CIRCULAR AVE (WEST) To : CIRCULAR AVE	9	164	19680	
BELLGROVE : From : CIRCULAR AVE (WEST) To : CIRCULAR AVE	9	164	19680	
BELLGROVE : From : MAY ST To : CIRCULAR AVE (WEST)	9	83	9960	year 3
BELLGROVE : From : MAY ST To : CIRCULAR AVE (WEST)	9	83	9960	
MCALPINE: From: SYMONS AVE To: YARAD PL	9	205	24600	
MCALPINE : From : YARAD PL To : END DISH CROSSING	9	94	11280	

BORONIA : From : THIRTEENTH AVE To : MAY ST	8	115	13800	
CIRCULAR: From: BELLGROVE ST (STH) To: BELLGROVE ST (8	362	43440	
CIRCULAR: From: BELLGROVE ST (STH) To: BELLGROVE ST (8	362	43440	
CIRCULAR: From: BELLGROVE ST (STH) TO: BELLGROVE ST (8	263	43440 31560	
,	8	263	F F	
CIRCULAR: From: NTH BELLGROVE ST To: BELLGROVE ST (NT			31560	
PACIFIC: From: SAN FRANCISCO AVE To: COLUMBUS CIRC	8	263	31560	
PACIFIC: From: SAN FRANCISCO AVE To: COLUMBUS CIRC	8	263	31560	year 4
RICHMOND: From: DIGGERS BEACH RD To: CLARENCE CR	8	78	9360	
WESTSIDE : From : KING ST To : END	8	88	10560	
WESTSIDE : From : KING ST To : END	8	88	10560	
ALBANY ST: From: CURACOA ST To: START ROUNDABOUT EARL	7	205	24600	
ST ALBANY ST: From: CURACOA ST To: START ROUNDABOUT EARL				
ST	7	205	24600	
ALKINA : From : WARRAWEE ST To : ELOUERA DR	7	200	24720	
	7	206	24720	
ALKINA: From: WARRAWEE ST To: ELOUERA DR	7	206	24720	
ANN ST : From : PLANTATION AVE To : BERYL ST	7	87	10440	
BEACH : From : HEADLAND RD To : LAKESIDE DR	7	248	29760	
BEACH : From : LAKESIDE DR To : END	7	110	13200	
BEACH : From : LAKESIDE DR To : END	7	110	13200	
BOULTWOOD: From: OCEAN PDE To: HOGBIN DR NTH	7	184	22080	
BOULTWOOD: From: OCEAN PDE To: HOGBIN DR NTH	7	184	22080	year 5
BRAY: From: KATHERINE CL To: FREDERICK ST	7	94	11280	
CANOMIE: From: WARRAWEE ST To: ELOUERA DR	7	230	27600	
CANOMIE: From: WARRAWEE ST To: ELOUERA DR	7	230	27600	
COLUMBUS : From : PACIFIC AVE To : YORK ST	7	91	10920	
COLUMBUS : From : PACIFIC AVE To : YORK ST	7	91	10920	
COLUMBUS : From : SAN FRANCISCO AVE To : PACIFIC AVE	7	90	10800	
COLUMBUS: From: SAN FRANCISCO AVE TO: PACIFIC AVE	7	90	10800	
	7		t t	
COOK : From : O'KEEFE DR To : WINGARA DR		359	43080	
COOK : From : O'KEEFE DR To : WINGARA DR	7	359	43080	
CORAL : From : MARCIA ST To : PRINCE JAMES AVE	7	108	12960	
CORAL : From : MARCIA ST To : PRINCE JAMES AVE	7	108	12960	
EDGAR : From : MILDURA ST To : END OF KERB	7	235	28200	year 6
EIGHTH: From: BORONIA ST To: ELIZABETH ST	7	220	26400	
EIGHTH: From: BORONIA ST To: ELIZABETH ST	7	220	26400	
ELOUERA: From: ALKINA ST To: MERINDA AVE	7	92	11040	
ELOUERA: From: ALKINA ST To: MERINDA AVE	7	92	11040	
ELOUERA: From: CANOMIE ST To: HEADLAND RD	7	83	9960	
ELOUERA: From: CANOMIE ST To: HEADLAND RD	7	83	9960	
ELOUERA: From: MERINDA AVE To: NARDIE ST	7	125	15000	
ELOUERA: From: MERINDA AVE To: NARDIE ST	7	125	15000	
ELOUERA : From : NARDIE ST To : CANOMIE ST	7	103	12360	
ELOUERA: From: NARDIE ST To: CANOMIE ST	7	103	12360	
ELOUERA: From: WARRAWEE ST To: ALKINA ST	7	220	26400	
	7	220	T	
ELOUERA: From: WARRAWEE ST To: ALKINA ST			26400	
EUGOURIE : From : MURRAY DR To : END	7	65	7800	
EUGOURIE : From : MURRAY DR To : END	7	65	7800	year 7
HEADLAND : From : BEACH RD To : ELOURA DR	7	165	19800	
HILLVIEW: From: MURRAY DR (EAST) To: MURRAY DR (WEST)	7	293	35160	
HILLVIEW: From: MURRAY DR (EAST) To: MURRAY DR (WEST)	7	293	35160	
JOYCE : From : BAILEY AVE To : JACK LADD ST	7	36	4320	
KORORA BAY: From: LINKS AVE To: MIRANDA PL	7	82	9840	
KORORA BAY: From: LINKS AVE To: MIRANDA PL	7	82	9840	
LAKESIDE : From : POINCIANNA AVE To : END	7	161	19320	
LINKS: From: ARDEN ST To: KORORA BAY DR	7	76	9120	
LINKS : From : ARDEN ST To : KORORA BAY DR	7	76	9120	
LINKS : From : BELLEVUE DR To : KOTARA PL	7	75	9000	
LINKS : From : BELLEVUE DR To : KOTARA PL	7	75	9000	
LINKS : From : KOTARA PL To : ARDEN ST	7	14	1680	
LINKS : From : KOTARA PL TO : ARDEN ST	7	14	1680	
			F F	
LINKS : From : LAUREL ST To : BELLEVUE DR	7	64	7680	
LINKS : From : LAUREL ST To : BELLEVUE DR	7	64	7680	
LINKS : From : START OF KERB & GUTT To : LAUREL ST	7	78	9360	
LINKS : From : START OF KERB & GUTT To : LAUREL ST	7	78	9360	
MAPLE : From : ARGYLL ST To : END	7	153	18360	
MAPLE : From : ARGYLL ST To : END	7	153	18360	
MAY : From : BELLGROVE ST To : ELEVENTH AVE	7	105	12600	year 8
MAY : From : BORONIA ST To : BELLGROVE ST	7	133	15960	
MEADOW: From: AZALEA AVE To: LEA CL	7	113	13560	
MERINDA: From: WARRAWEE ST To: ELOUERA DR	7	238	28560	
MERINDA: From: WARRAWEE ST To: ELOUERA DR	7	238	28560	
MIRROOLA : From : TOORMINA RD To : NYAH PL	7	95	11400	
	•	33	11400	

MOONEE: From: ELBOW ST To: END ROAD	7	157	18840	
MOONEE: From: ELBOW ST To: END ROAD	7	157	18840	
MURRAY DR : From : LONG ST To : HILLVIEW CRES (WEST)	7	90	10800	
MURRAY DR : From : LONG ST To : HILLVIEW CRES (WEST)	7	90	10800	
NARDIE ST: From: WARRAWEE ST To: ELOUERA DR	7	258	30960	
NARDIE ST: From: WARRAWEE ST To: ELOUERA DR	7	258	30960	
NORMAN HILL: From: JAMES SMALL DR To: CREEK	7	36	4320	
OKEEFE: From: WINGARA DR To: END	7	72	8640	
ORLANDO: From: BRODIE DR To: SERVICE RD	7	143	17160	year 9
PARK AVENUE LANE : From : START OF KERB & GUTT To : GORDOI	7	90	10800	
PARKES: From: ARDEN ST To: PARKES DR (NTH)	7	331	39720	
PARKES: From: ARDEN ST To: PARKES DR (NTH)	7	331	39720	
PARKES: From: PARKES DR (STH) To: ARDEN ST	7	88	10560	
PARKES: From: PARKES DR (STH) To: ARDEN ST	7	88	10560	
POINCIANNA: From: LAKESIDE DR To: END	7	90	10800	
POINCIANNA: From: LAKESIDE DR To: END	7		0	
PRINCE JAMES : From : BAILEY AVE To : CORAL AVE	7	479	57480	
PRINCE JAMES : From : BAILEY AVE To : CORAL AVE	7	479	57480	
PRINCE JAMES : From : CORAL AVE To : PLANTATION AVE	7	274	32880	year 10
PRINCE JAMES : From : CORAL AVE To : PLANTATION AVE	7	274	32880	
SCARBOROUGH: From: BEACH ST To: SHORT ST	7	128	15360	
SCARBOROUGH: From: BEACH ST To: SHORT ST	7	128	15360	
SECOND: From: ELIZABETH ST To: FIRST AVE	7	114	13680	
SECOND: From: ELIZABETH ST To: FIRST AVE	7	114	13680	
SECOND : From : FIRST AVE To : FOURTH AVE	7	78	9360	
SECOND : From : FIRST AVE To : FOURTH AVE	7	78	9360	
SHELLCOVE: From: SANDY BEACH RD To: END	7	188	22560	
SHELLCOVE: From: SANDY BEACH RD To: END	7	188	22560	
ZARA: From: BAILEY AVENUE To: END	7	231	27720	_

10 year carpark renewal program

Seg I.D.	ROAD OR STREET						available		without srv only \$5,000
No.	NAME	Blanks - rural	Cost of	Repair +	Reseal	Treatment	funds with		available per
		are Rural	repairs	Seal Costs	Costs	Year	srv	with srv	year
	CAR PARK BOAMBEE CREEK	COFFS HARBOUR	4,437	10,053	5,616	2014/15	30,000	year 1	year 1
235128	CAR PARK KORORA	KORORA	6,719	15,224	8,505	2014/15			year 6
	CAR PARK JORDON ESPLANADE NO1	COFFS HARBOUR	8,959	20,299	11,340	2015/16	60,000	year 2	year 11
	CAR PARK BONVILLE HEADLAND	SAWTELL	2,634	5,969	3,335	2015/16			
	CAR PARK SURF CLUB	COFFS HARBOUR		-		2015/16			
	CAR PARK BONVILLE CREEK	SAWTELL	6,470	14,660	8,190	2015/16			
	CAR PARK PORPOISE POOL	COFFS HARBOUR		17,150	17,150	2015/16			
	CAR PARK JORDON ESPLANADE NO2	COFFS HARBOUR	4,479	10,149	5,670	2016/17	90,000	year 3	
	CAR PARK KORORA	KORORA	4,693	10,633	5,940	2016/17			
	CAR PARK PARK BEACH	COFFS HARBOUR	4,998	11,325	6,327	2016/17			
	CAR PARK SQUASH COURTS	COFFS HARBOUR	4,437	10,053	5,616	2016/17			
	CAR PARK BEACON HIL LOOKOUTL	COFFS HARBOUR	5,972	13,532	7,560	2016/17			
110273	CAR PARK DUKE STREET	COFFS HARBOUR	9,954	22,554	12,600	2017/18	90,000	year 4	
110268	CAR PARK FISHING CLUB CARPARK	COFFS HARBOUR	17,519	39,695	22,176	2017/18			
235080	CAR PARK BRAY STREET	COFFS HARBOUR	5,631	12,759	7,128	2017/18			
235131	CAR PARK AIRPORT	COFFS HARBOUR		5,382	5,382	2017/18			
235065	CAR PARK BOAMBEE CREEK (first left)	SAWTELL	2,880	6,525	3,645	2018/19	90,000	year 5	
235070	CAR PARK INTERNATIONAL STADIUM NO1	COFFS HARBOUR	48,234	109,290	61,056	2018/19			
235081	CAR PARK BOTANIC GARDENS	COFFS HARBOUR	9,407	21,314	11,907	2019/20	105,000	year 6	
235062	CAR PARK EARL ST	COFFS HARBOUR	3,583	8,119	4,536	2019/20			
235074	CAR PARK PARK BEACH No1 (OCEAN PARADE/VI	ICOFFS HARBOUR		3,060	3,060	2019/20			
110260	CAR PARK WOOLWORTHS CARPARK	COFFS HARBOUR	10,754	24,367	13,613	2019/20			
110259	CAR PARK BIG W CARPARK NO2	COFFS HARBOUR	912	2,066	1,154	2019/20			
110263	CAR PARK ELBOW STREET	COFFS HARBOUR		12,393	12,393	2019/20			
235124	CAR PARK SEVENTEENTH AVE	SAWTELL		7,560	7,560	2019/20			
235123	CAR PARK MULLAWAY	NTH BEACHES		8,978	8,978	2019/20			
235063	CAR PARK BRELSFORD PARK	COFFS HARBOUR		2,318	2,318	2019/20			
235078	CAR PARK DIGGERS BEACH	COFFS HARBOUR		7,200	7,200	2019/20			
235077	CAR PARK DIGGERS BEACH	COFFS HARBOUR		6,534	6,534	2019/20			
235125	CAR PARK CENTENARY DRIVE	WOOLGOOLGA		5,382	5,382	2019/20			
	CAR PARK BOAMBEE HEADLAND	SAWTELL		5,292	5,292	2019/20			
	CAR PARK AIRPORT	COFFS HARBOUR		6,584	6,584	2019/20			
	CAR PARK JETTY FORESHORE	COFFS HARBOUR	8,560	19,396	10,836	2020/21	100,000	year 7	
	CAR PARK AIRPORT	COFFS HARBOUR	-,	15,795	15,795	2020/21		,	
	CAR PARK MACAULEYS HEADLAND	COFFS HARBOUR	5,670	12,848	7,178	2020/21			
	CAR PARK GORDON STREET	COFFS HARBOUR	-,	11,160	11,160	2020/21			
	CAR PARK MARKET STREET NO1	WOOLGOOLGA		4,050	4,050	2020/21			
	CAR PARK INTERNATIONAL STADIUM NO2	COFFS HARBOUR	19,240	43,594	24,354	2020/21			
	CAR PARK AIRPORT	COFFS HARBOUR	21,757	49,297	27,540	2021/22	100,000		
	CAR PARK BIG W CARPARK NO1	COFFS HARBOUR	15,016	34,024	19,008	2021/22			
	CAR PARK LYSTER STREET	COFFS HARBOUR	,	22,995	22,995	2021/22			
	CAR PARK TOORMINA ROAD	SAWTELL		1,566	1,566	2021/22			
	CAR PARK HERMAN REICK AVE	KORORA	8,667	19,638	10,971	2022/23	95,000	year 8	
	CAR PARK AIRPORT	COFFS HARBOUR	725	1,643	918	2022/23	33,000	yea. o	
	CAR PARK AIRPORT	COFFS HARBOUR	4,922	11,152	6,230	2022/23			
	CAR PARK AIRPORT	COFFS HARBOUR	7,322	7,524	7,524	2022/23			
	CAR PARK COFFS STREET	COFFS HARBOUR		3,870	3,870	2022/23			
	CAR PARK MURRAY DRIVE	COFFS HARBOUR		20,223	20,223	2022/23			
	CAR PARK ADVOCATE	COFFS HARBOUR		3,263	3,263	2022/23			
	CAR PARK ADVOCATE CAR PARK AIRPORT	COFFS HARBOUR		4,032	4,032	2022/23			
	CAR PARK AIRPORT CAR PARK FOURTH AVENUE	SAWTELL				2022/23			
				3,002	3,002				
	CAR PARK MARKET STREET NO2	WOOLGOOLGA		4,275	4,275	2022/23			
	CAR PARK NANA GLEN POOL	COFFS HARBOUR		2,862	2,862	2022/23			
	CAR PARK SCARBA STREET CAR PARK SEALEY LOOKOUT			8,910	8,910	2022/23			
2350/9	CAN FANN SEALET LOUNUUT	COFFS HARBOUR		5,850	5,850	2022/23			

767,388 760,000

10 year footpath and cycleway renewal program

Asset ID Location	Location Description	Location Type 3	Unit of Measure	Renewal Costs \$	available srv funds \$	year
236462 NANA ST (33.3m)	FROM: Crn Of Church St TO: To First Driveway No 16	NANA GLEN	m2	300	50,000	year1
236809 BEACH ST (171.6m)	FROM: Scarborough St TO: Short St	WOOLGOOLGA	m2	150		
236956 GORDON ST (248.9m)	FROM: House No 5/7 TO: Albany St	COFFS HARBOUR	m2	750		
237070 EARL ST (51.8m)	FROM: Park Avenue TO: Park Avenue lane	COFFS HARBOUR	m2	150		
236909 FIRST AVE (347m)	FROM: Second Ave TO: Third Ave	SAWTELL	m2	150		
236650 PACIFIC ST (905.1m)	FROM: Crn Of Gordon St TO: Crn Of Grafton St Northside		m2	8,250		
236967 GALE ST (23.7m)	FROM: House No 13 TO: House No 17	CORAMBA	m2	1,050		
236964 GALE ST (51.3m)	FROM: House No 37 TO: House No 45	CORAMBA	m2	150		
236964 GALE ST (51.3m)	FROM: House No 37 TO: House No 45	CORAMBA	m2	150		
236964 GALE ST (51.3m)	FROM: House No 37 TO: House No 45	CORAMBA	m2	150		
236965 GALE ST (41.3m)	FROM: House No 33 TO: House No 37	CORAMBA	m2	900		
236965 GALE ST (41.3m)	FROM: House No 33 TO: House No 37	CORAMBA	m2	150		
236963 GALE ST (161m)	FROM: Duncan Bridge Rd TO: Eastern Side Of Bridge	CORAMBA	m2	1,200		
236827 BEACH ST (63.3m)	FROM: Wharf St TO: To House No 51	WOOLGOOLGA	m2	7,500		
236826 WHARF ST (55.3m)	FROM: House No 19 TO: Toward Beach St	WOOLGOOLGA	m2	600		
236827 BEACH ST (63.3m)	FROM: Wharf St TO: To House No 51	WOOLGOOLGA	m2	1,200		
236439 MARKET/ BEACH (55m)	FROM: Next To No 5 Market St TO: No 58 Beach St Wool	•	m2	7,500		
237360 BEACH ST (126.2m)	FROM: No 25 Beach St TO: End Boundary St	WOOLGOOLGA	m2	150		
237360 BEACH ST (126.2m)	FROM: No 25 Beach St TO: End Boundary St	WOOLGOOLGA	m2	150		
236812 BEACH ST (74.5m)	FROM: Start of House No 46 TO: To Nightingale St	WOOLGOOLGA	m2	2,700		
236439 MARKET/ BEACH (55m)	FROM: Next To No 5 Market St TO: No 58 Beach St Wool	•	m2	300		
236824 RIVER ST (53.9m)	FROM: House No 58 TO: House No 60	WOOLGOOLGA	m2	300		
237419 RIVER ST (335.8m)	FROM: House No 15 TO: House No 61	WOOLGOOLGA	m2	450		
237419 RIVER ST (335.8m)	FROM: House No 15 TO: House No 61	WOOLGOOLGA	m2	300		
237419 RIVER ST (335.8m)	FROM: House No 15 TO: House No 61	WOOLGOOLGA	m2	300		
237419 RIVER ST (335.8m)	FROM: House No 15 TO: House No 61	WOOLGOOLGA	m2	900		
237419 RIVER ST (335.8m)	FROM: House No 15 TO: House No 61	WOOLGOOLGA	m2	450		
237419 RIVER ST (335.8m)	FROM: House No 15 TO: House No 61	WOOLGOOLGA	m2	600		
236809 BEACH ST (171.6m)	FROM: Scarborough St TO: Short St	WOOLGOOLGA	m2	600		
236809 BEACH ST (171.6m)	FROM: Scarborough St TO: Short St	WOOLGOOLGA	m2	300		
237430 SCARBA ST (272.1m)	FROM: Crn Of Moonee St TO: House No 19 North Side	COFFS HARBOUR	m2	150		
237003 MOONEE ST (103.1m)	FROM: Crn Of West High St TO: Crn Of Scarba St	COFFS HARBOUR	m2	3,000		
237058 HIGH ST W (15.5m)	FROM: House No 99 TO: Crn Of Murdock St	COFFS HARBOUR	m2	600		
237058 HIGH ST W (15.5m)	FROM: House No 99 TO: Crn Of Murdock St	COFFS HARBOUR	m2	300		
237040 PACIFC HWY (110m)	FROM: Crn Of West High St TO: Crn Of Moonee St	COFFS HARBOUR	m2	750		
237048 COX LN (191.8m)	FROM: West High St TO: To Elbow St	COFFS HARBOUR	m2	450		
236582 SALAMENDER ST (22m)	FROM: House No 3 TO: House No 5	COFFS HARBOUR	m2	450		
236883 ALBANY ST (96.5m)	FROM: Bellingen rd TO: Nimbin pl	COFFS HARBOUR	m2	450		
236757 ALBANY ST (204.9m)	FROM: Gordon Street TO: Earl Street	COFFS HARBOUR	m2	450		
236884 HARBOUR DR (214.5m)	FROM: Earl St Southern Side TO: Curacoa St	COFFS HARBOUR	m2	150		
237016 HIGH ST (41m)	FROM: Crn Of Gordon St TO: House No 183	COFFS HARBOUR	m2	300		
237072 HIGH ST (167.3m)	FROM: House No 183 TO: Crn Of Earl St	COFFS HARBOUR	m2	300		
237072 HIGH ST (167.3m)	FROM: House No 183 TO: Crn Of Earl St	COFFS HARBOUR	m2	300		
236941 HARBOUR DR (13.2m)	FROM: House No 230 TO: House No 230	COFFS HARBOUR	m2	450		
237017 HIGH ST (47.9m)	FROM: Crn Of Gordon St TO: House No 216	COFFS HARBOUR	m2	300		
237017 HIGH ST (47.9m)	FROM: Crn Of Gordon St TO: House No 216	COFFS HARBOUR	m2	600		
236821 PARK AVE (64.9m)	FROM: House No 29 TO: House No 33	COFFS HARBOUR	m2	750		
237027 GORDON ST (51.8m)	FROM: Park Avenue TO: To Lane Way Near Car Yard	COFFS HARBOUR	m2	450		
237066 GORDON ST (34.7m)	FROM: House No 30 TO: House No 30	COFFS HARBOUR	m2	75		
236946 GORDON ST (202.6m)	FROM: Coff St TO: Vernon St Western Side	COFFS HARBOUR	m2	3,000		
236946 GORDON ST (202.6m)	FROM: Coff St TO: Vernon St Western Side	COFFS HARBOUR	m2	750	100,000	year 2
236988 CASTLE ST (28.4m)	FROM: Start Vernon St TO: 28m Up Castle St	COFFS HARBOUR	m2	300		
237439 VERNON ST (46.3m)	· · · · · · · · · · · · · · · · · · ·	COFFS HARBOUR	m2	750		
237439 VERNON ST (46.3m)		COFFS HARBOUR	m2	600		
236984 VERNON ST (50.7m)	FROM: Crn Of Riding Lane TO: Crn Of Gordon St	COFFS HARBOUR	m2	450		
236984 VERNON ST (50.7m)	FROM: Crn Of Riding Lane TO: Crn Of Gordon St	COFFS HARBOUR	m2	1,800		
236943 LITTLE ST (89.4m)	FROM: Crn Of Market St TO: Crn Of Dalley St	COFFS HARBOUR	m2	1,200		
237421 GORDON ST (108.7m)	FROM: Park Avenue Western Side TO: Albany St	COFFS HARBOUR	m2	900		
237421 GORDON ST (108.7m)	FROM: Park Avenue Western Side TO: Albany St	COFFS HARBOUR	m2	750		
237421 GORDON ST (108.7m)	FROM: Park Avenue Western Side TO: Albany St	COFFS HARBOUR	m2	300		
236323 SECOND AVE (45.9m)	FROM: Crn Of First Ave South Side TO: Head East Toward		m2	600		
236461 NANA ST (249.6m)	FROM: Crn Of Church St TO: Crn Of Grafton St	NANA GLEN	m	150		
236461 NANA ST (249.6m)	FROM: Crn Of Church St TO: Crn Of Grafton St	NANA GLEN	m2	300		
237552 DORRIGO ST (89m)	FROM: House No 63 Dorrigo St TO: Short St	CORAMBA	m2	300		
236967 GALE ST (23.7m)	FROM: House No 13 TO: House No 17	CORAMBA	m	150		
236966 GALE ST (104.3m)	FROM: House No 17 TO: House No 31	CORAMBA	m2	1,500		
236964 GALE ST (51.3m)	FROM: House No 37 TO: House No 45	CORAMBA	m2	150		
236969 GALE ST (48.7m)	FROM: House No 2 Duncan Bridge Rd TO: House No 1 Ga		m	150		
237547 CORAMBA RD (96.4m)	FROM: The Church TO: Martin St	CORAMBA	m2	600		
236904 BEACH ST (137.2m)	FROM: Start 12mtrs in wharf st TO: End At Caravan Park	WOOLGOOLGA	m2	300		

236904 BEACH ST (137.2m)	FROM: Start 12mtrs in wharf st TO: End At Caravan Park WOOLGOOLGA	m2	300
237360 BEACH ST (126.2m)	FROM: No 25 Beach St TO: End Boundary St WOOLGOOLGA	m	150
236811 BEACH ST (70.1m)	FROM: Start At No 42 TO: Finishes at 44 At corner block WOOLGOOLGA	m2	1,500
236811 BEACH ST (70.1m)	FROM: Start At No 42 TO: Finishes at 44 At corner block WOOLGOOLGA	m2	300
236811 BEACH ST (70.1m)	FROM: Start At No 42 TO: Finishes at 44 At corner block WOOLGOOLGA	m2	450
` ,			
236824 RIVER ST (53.9m)		m2	300
237419 RIVER ST (335.8m)	FROM: House No 15 TO: House No 61 WOOLGOOLGA	m2	750
237419 RIVER ST (335.8m)	FROM: House No 15 TO: House No 61 WOOLGOOLGA	m2	750
236809 BEACH ST (171.6m)	FROM: Scarborough St TO: Short St WOOLGOOLGA	hours	150
237101 PACIFC HWY (167.7m)	FROM: Crn Of James Small Dr Head South TO: Toward Br KORORA	m2	7,500
236870 ROBIN ST (190.7m)	FROM: House No 33 West High St TO: 11 Mtrs Past House COFFS HARBOUR	m2	600
237458 ROBIN ST (82.8m)	FROM: School Gate Head South TO: 11 Mtrs Short Of Ho COFFS HARBOUR	m2	3,750
237458 ROBIN ST (82.8m)	FROM: School Gate Head South TO: 11 Mtrs Short Of Ho COFFS HARBOUR	m2	150
237458 ROBIN ST (82.8m)	FROM: School Gate Head South TO: 11 Mtrs Short Of Ho COFFS HARBOUR	m2	150
237458 ROBIN ST (82.8m)	FROM: School Gate Head South TO: 11 Mtrs Short Of Ho COFFS HARBOUR	m2	300
237457 ROBIN ST (28.8m)	FROM: School Gate Head North TO: Toward Bridge Opp ICOFFS HARBOUR	m2	1,200
236822 BRAY ST (150.8m)	FROM: Joyce St TO: To School Bus Shelter COFFS HARBOUR	m2	1,200
237528 JOYCE ST (111.7m)	FROM: Crn Of West Argyll St TO: House No 18 COFFS HARBOUR	m2	300
·			
237342 JOYCE ST (103.6m)	FROM: Crn Of West Argyll St TO: Crn Of Jackson Place COFFS HARBOUR	m2	900
236859 JOYCE ST (324.5m)	FROM: Crn Of Jackson Place TO: 7 Mtrs Short Of Bray St COFFS HARBOUR	m2	300
236859 JOYCE ST (324.5m)	FROM: Crn Of Jackson Place TO: 7 Mtrs Short Of Bray St COFFS HARBOUR	m2	450
236900 MACKAYS RD (76.7m)	FROM: From Hospital Head North TO: Ends At Drive Way COFFS HARBOUR	m2	750
236900 MACKAYS RD (76.7m)	FROM: From Hospital Head North TO: Ends At Drive Way COFFS HARBOUR	m2	1,200
236900 MACKAYS RD (76.7m)	FROM: From Hospital Head North TO: Ends At Drive Way COFFS HARBOUR	m2	150
	,		
236920 BRAY ST (370.4m)	FROM: Hooson St TO: To Apollo Dr COFFS HARBOUR	m2	600
236920 BRAY ST (370.4m)	FROM: Hooson St TO: To Apollo Dr COFFS HARBOUR	m2	600
236920 BRAY ST (370.4m)	FROM: Hooson St TO: To Apollo Dr COFFS HARBOUR	m2	600
236920 BRAY ST (370.4m)	FROM: Hooson St TO: To Apollo Dr COFFS HARBOUR	m2	600
236589 HARBOUR DR (95.3m)	FROM: Edinburgh St TO: Start Of Post Office COFFS HARBOUR	m2	450
	•	m2	300
236582 SALAMENDER ST (22m)			
236703 SALAMANDER ST (184m)	FROM: Crn Of Harbour Dr TO: North Of House No 5 COFFS HARBOUR	m2	300
236703 SALAMANDER ST (184m)	FROM: Crn Of Harbour Dr TO: North Of House No 5 COFFS HARBOUR	m2	900
380416 HOGBIN DRIVE (415.2m)	FROM: Crn Of Harbour Dr TO: TAFE Front Gates COFFS HARBOUR	m2	750
236579 GLENREAGH ST (202.7m)	FROM: Crn Of Harbour Dr TO: TAFE Front Gates COFFS HARBOUR	m2	600
236883 ALBANY ST (96.5m)	FROM: Bellingen rd TO: Nimbin pl COFFS HARBOUR	m2	150
236758 ALBANY ST (278.2m)	FROM: Gordon Street TO: 25m East of Nimbin Pl COFFS HARBOUR	m2	150
·			
237016 HIGH ST (41m)	FROM: Crn Of Gordon St TO: House No 183 COFFS HARBOUR	m2	1,200
237072 HIGH ST (167.3m)	FROM: House No 183 TO: Crn Of Earl St COFFS HARBOUR	m2	300
237072 HIGH ST (167.3m)	FROM: House No 183 TO: Crn Of Earl St COFFS HARBOUR	m2	300
237018 HIGH ST (35.3m)	FROM: House No 218 TO: House No 218 COFFS HARBOUR	m2	300
237018 HIGH ST (35.3m)	FROM: House No 218 TO: House No 218 COFFS HARBOUR	m2	300
` '	nFROM: Crn Of Albany St Park TO: Gordon St Park COFFS HARBOUR	m2	900
236946 GORDON ST (202.6m)	FROM: Coff St TO: Vernon St Western Side COFFS HARBOUR	m2	750
236946 GORDON ST (202.6m)	FROM: Coff St TO: Vernon St Western Side COFFS HARBOUR	m2	600
236946 GORDON ST (202.6m)	FROM: Coff St TO: Vernon St Western Side COFFS HARBOUR	m2	750
237063 CASTLE ST (188.1m)	FROM: Vernon St Carpark Side TO: 17 Mtrs Short of Coff !COFFS HARBOUR	m2	1,200
237063 CASTLE ST (188.1m)	FROM: Vernon St Carpark Side TO: 17 Mtrs Short of Coff !COFFS HARBOUR	m2	600
237063 CASTLE ST (188.1m)	FROM: Vernon St Carpark Side TO: 17 Mtrs Short of Coff COFFS HARBOUR	m2	600
236990 CASTLE ST (95.7m)	FROM: Start Coff St RSL Side TO: 96Mtrs Up Castle St COFFS HARBOUR	m2	1,200
· ·	·		
237079 GRAFTON ST (150.7m)	FROM: Coff St TO: 20 Mtrs Short of Vernon St COFFS HARBOUR	m2	300
237079 GRAFTON ST (150.7m)	FROM: Coff St TO: 20 Mtrs Short of Vernon St COFFS HARBOUR	m2	300
237439 VERNON ST (46.3m)	FROM: Crn Of Castle St TO: RSL Car Park Heading West COFFS HARBOUR	m2	600
236986 VERNON ST (119.3m)	FROM: Crn Of HWY TO: Southern Side Of Road 15Mtrs PaCOFFS HARBOUR	m2	750
237047 VERNON ST (94.3m)	FROM: Crn Of HWY Northern Side TO: Down Towards Par COFFS HARBOUR	m2	900
236943 LITTLE ST (89.4m)	FROM: Crn Of Market St TO: Crn Of Dalley St COFFS HARBOUR	m2	300
237421 GORDON ST (108.7m)	FROM: Park Avenue Western Side TO: Albany St COFFS HARBOUR	m2	150
237034 LITTLE ST (72.6m)	FROM: From Lane Way TO: Up Lane Way To Car Park Sta COFFS HARBOUR	m	300
237029 PARK AVE (43.9m)	FROM: Crn Of Gordon St TO: House No 24 Western Side COFFS HARBOUR	m2	150
237421 GORDON ST (108.7m)	FROM: Park Avenue Western Side TO: Albany St COFFS HARBOUR	m2	150
236404 CAVANBA RD (622.1m)	FROM: Jeffress PI TO: To Armstrong Rd TOORMINA	m2	300
236404 CAVANBA RD (622.1m)	FROM: Jeffress PI TO: To Armstrong Rd TOORMINA	m2	300
236405 CAVANBA RD (57.9m)	FROM: End of Bus Bay TO: Toormina High School Gate TOORMINA	m2	600
236909 FIRST AVE (347m)	FROM: Second Ave TO: Third Ave SAWTELL	m2	300
236910 FIRST AVE (392m)	FROM: Second Ave TO: Eleventh Ave SAWTELL	m2	150
236935 FIRST AVE (198.5m)	FROM: Second Ave TO: Boronia St Western side SAWTELL	m2	450
236911 SECOND AVE (57.3m)	FROM: Crn Of First Ave TO: To Kidd Lane SAWTELL	m2	1,500
236323 SECOND AVE (45.9m)	FROM: Crn Of First Ave South Side TO: Head East Toward SAWTELL	m2	150
236322 FIRST AVE (203.6m)	FROM: Boronia St TO: Second Ave Eastern Side SAWTELL	m2	750
236322 FIRST AVE (203.6m)	FROM: Boronia St. TO: Second Ave Eastern Side SAWTELL	m2	1,500
236322 FIRST AVE (203.6m)	FROM: Boronia St TO: Second Ave Eastern Side SAWTELL	m2	1,500
236323 SECOND AVE (45.9m)	FROM: Crn Of First Ave South Side TO: Head East Toward SAWTELL	m2	300
236927 SECOND AVE (28.6m)	FROM: Crn Of Fourth Ave TO: RSL Car Park Driveway SAWTELL	m2	900
236771 HOGBIN DR (1593.2m)	FROM: Crn Of Airport Dr TO: Crn Of Doug Knight Dr COFFS HARBOUR	m2	1,200
236772 HOGBIN DR (1483.3m)	FROM: Crn Of Doug Knight Dr TO: To Start Of Bridge Saw COFFS HARBOUR	m2	600
•	•		

236772 HOGBIN DR (1483.3m)	FROM: Crn Of Doug Knight Dr TO: To Start Of Bridge Sav	COFFS HARBOUR	m2	600		
236429 HOGBIN DR (711m)	FROM: Crn Of Rex Hardarce Lane TO: Head North Toward		m2	300		
	FROM: Crn Of Rex Hardarce Lane TO: Head North Toward		m2	300		
236429 HOGBIN DR (711m)						
236429 HOGBIN DR (711m)	FROM: Crn Of Rex Hardarce Lane TO: Head North Toward		m2	600		
236429 HOGBIN DR (711m)	FROM: Crn Of Rex Hardarce Lane TO: Head North Toward		m2	600		
236707 BEACH ST (114.7m)	FROM: Carrington St TO: Queen St Beach side	WOOLGOOLGA	m2	300		
236707 BEACH ST (114.7m)	FROM: Carrington St TO: Queen St Beach side	WOOLGOOLGA	m	150		
237418 BEACH ST (48.3m)	FROM: East side of Caravan park TO: 48 Mtrs into park	WOOLGOOLGA	m2	300		
236810 BEACH ST (54.7m)	FROM: Starts House No 17 TO: Ends House No 25	WOOLGOOLGA	m2	300		
236811 BEACH ST (70.1m)	FROM: Start At No 42 TO: Finishes at 44 At corner block		m2	300		
·						
236712 NIGHTINGALE ST (116.1m)	FROM: Crn Of Trafalgar St TO: House No 6	WOOLGOOLGA	m2	300		
337093 COWRIE CLOSE (112.8m)		CORINDI BEACH	m2	900		
236714 SCARBOROUGH ST (254.4m)	FROM: Crn Of Beach St Eastern Side TO: Crn Of Hastings	WOOLGOOLGA	m2	600		
237278 SAYE CL (99.3m)	FROM: School Main Gate TO: Head North Down The Hill	SANDY BEACH	m2	300		
237278 SAYE CL (99.3m)	FROM: School Main Gate TO: Head North Down The Hill	SANDY BEACH	m2	900		
236831 DIAMOND HEAD DR (210.2m)	FROM: Coral Dr TO: Mahogany Ave	SANDY BEACH	m2	150		
236831 DIAMOND HEAD DR (210.2m)	FROM: Coral Dr TO: Mahogany Ave	SANDY BEACH	m2	150		
237270 MOONEE BEACH RD (147.1m)	FROM: House No 4 TO: Driveway At No 2 (Pub)	MOONEE BEACH	m2	300		
237270 MOONEE BEACH RD (147.1m)	FROM: House No 4 TO: Driveway At No 2 (Pub)	MOONEE BEACH	m2	600		
237268 MOONEE BEACH RD (95.7m)	FROM: Crn Of Moonee Beach Rd TO: To Shopping Centre	MOONEE BEACH	m2	150		
236548 PINE BRUSH CRES (28.5m)	FROM: Next To House No 5 TO: Into The Res	KORORA	m2	150		
237101 PACIFC HWY (167.7m)	FROM: Crn Of James Small Dr Head South TO: Toward Br	r KORORA	hours	150		
236731 WOOLGOOLGA RD (240.3m)	FROM: Crn Of Bray St TO: Crn Of Argyll St	COFFS HARBOUR	m2	300		
337134 PACIFC HWY (29.1m)	3,	NORTH BOAMBEE VAL		900		
236643 MT PLEASANT RD (58.6m)	FROM: Crn Of Patmos Dr TO: House No 16			300		
		NORTH BOAMBEE VAL				
236781 PACIFIC HWY (150.1m)	FROM: Crn Of Halls Rd TO: House No 168 (Big Windmill)			1,350		
236441 COMBINE ST (127.6m)	FROM: Elizabeth St TO: to Hill St	COFFS HARBOUR	m2	150		
236801 ADELINES WAY (85.5m)	FROM: Wrong Address TO:	COFFS HARBOUR	m2	150		
236857 WILLS ST/ORIANA ST (121.8m)	FROM: House No 23 Wills St TO: House No 24 Oriana St	COFFS HARBOUR	m2	300		
236860 BERYL ST/JACK LADD S (87.7m) FROM: Beryl St At House No 116 TO: Outside No 25 Jack	COFFS HARBOUR	m2	300		
236858 JEAN ST (64.7m)	FROM: House No 11 TO: House No 23	COFFS HARBOUR	m2	150		
236868 CORAMBA RD (249.9m)	FROM: Robin St. TO: Hosue No 34	COFFS HARBOUR	m2	150		
236866 CORAMBA RD (298.4m)	FROM: House No 42 TO: Lane Way 100 East Of Shephard		m2	150		
237458 ROBIN ST (82.8m)	FROM: School Gate Head South TO: 11 Mtrs Short Of Ho	COFFS HARBOUR	m2	600		
237458 ROBIN ST (82.8m)	FROM: School Gate Head South TO: 11 Mtrs Short Of Ho	COFFS HARBOUR	m2	1,200		
237458 ROBIN ST (82.8m)	FROM: School Gate Head South TO: 11 Mtrs Short Of Ho	COFFS HARBOUR	m2	600		
236822 BRAY ST (150.8m)	FROM: Joyce St TO: To School Bus Shelter	COFFS HARBOUR	m2	900		
236822 BRAY ST (150.8m)	FROM: Joyce St TO: To School Bus Shelter	COFFS HARBOUR	m2	1,050		
237528 JOYCE ST (111.7m)	FROM: Crn Of West Argyll St TO: House No 18	COFFS HARBOUR	m	150		
237342 JOYCE ST (103.6m)	FROM: Crn Of West Argyll St TO: Crn Of Jackson Place	COFFS HARBOUR	m2	750		
236859 JOYCE ST (324.5m)	FROM: Crn Of Jackson Place TO: 7 Mtrs Short Of Bray St		m2	300		
236626 JOYCE ST (173.2m)	FROM: Crn Of Greenlea Cr North TO: 7 Mtrs Short Of Brag	COFFS HARBOUR	m2	900		
236920 BRAY ST (370.4m)	FROM: Hooson St TO: To Apollo Dr	COFFS HARBOUR	m2	300		
236920 BRAY ST (370.4m)	FROM: Hooson St TO: To Apollo Dr	COFFS HARBOUR	m2	600		
236920 BRAY ST (370.4m)	FROM: Hooson St TO: To Apollo Dr	COFFS HARBOUR	m2	300		
237138 COFFS CK WALKWAY (61.2m)	, , , , , , , , , , , , , , , , , , ,	COFFS HARBOUR	m2	750		
	FROM 2004tes Court Of Court Dist. TO Doot Dans Court Dans					
237224 JORDAN ESP (563.1m)	FROM: 20Mtrs South Of Sun Dial TO: Boat Ramp Car Park		m2	750		
236561 PACIFIC HWY (565.5m)	FROM: Crn Of Macauley Headland Dr TO: Head South To:		m2	750		
237461 PACIFC HWY (184.1m)	FROM: Crn Of Orlando St TO: Crn Of Park Beach Rd	COFFS HARBOUR	m2	6,000		
236999 GRAFTON ST (149.3m)	FROM: Opp Beryl St North Facing TO: Towards Showgrou	COFFS HARBOUR	m2	300		
236747 OCEAN PDE (173.6m)	FROM: From Train Bridge North TO: Till Corner In Road	COFFS HARBOUR	m2	300		
237366 HOOD ST (79.7m)	FROM: House No 357 TO: Down To Harbour Dr Crossing	COFFS HARBOUR	m2	2,250		
237366 HOOD ST (79.7m)	FROM: House No 357 TO: Down To Harbour Dr Crossing		m2	600		
· · ·	_			150		
237222 CAMPERDOWN ST (42.1m)	FROM: Hosue No 10 TO: House No 8	COFFS HARBOUR	m2			
236748 HARBOUR DR (132m)	FROM: Crn Of Curacoa St TO: North St	COFFS HARBOUR	m2	450		
236579 GLENREAGH ST (202.7m)	FROM: Crn Of Harbour Dr TO: TAFE Front Gates	COFFS HARBOUR	m2	900		
236581 HARBOUR DR (104.6m)	FROM: House No 219 TO: Hardarce St	COFFS HARBOUR	m2	450		
236581 HARBOUR DR (104.6m)	FROM: House No 219 TO: Hardarce St	COFFS HARBOUR	m2	450		
236760 GORDON ST (114.8m)	FROM: Bonville St TO: Albany st	COFFS HARBOUR	m2	150		
236758 ALBANY ST (278.2m)	FROM: Gordon Street TO: 25m East of Nimbin Pl	COFFS HARBOUR	m2	300		
237314 EARL ST (52m)	FROM: Park Avenue TO: South To Preschoool	COFFS HARBOUR	m	150	450.000	
236971 COFF ST (25.8m)	FROM: From 27/29 Coff Street TO: To Duke St	COFFS HARBOUR	m2	750	150,000	year 3
237007 PACIFC HWY (133.8m)	FROM: Crn Of Park Ave TO: Crn Of Little St	COFFS HARBOUR	m2	150		
236343 ANDERSON ST (224.7m)	FROM: Hobbs Cr South side TO: To Hobbs Cr South side	TOORMINA	m2	150		
236338 HOBBS CR (277.3m)	FROM: Crn Of Courtney Close TO: Crn Of Hamey Close	TOORMINA	m2	150		
236384 WHIPBIRD PL (76.9m)	FROM: Next To House No 5 TO: House No 39 Wedgetail (BOAMBEE EAST	m2	900		
236382 WEDGETAIL CRES (43.5m)	FROM: Next To House No 13 TO: Into The Res	BOAMBEE EAST	m2	7,500		
236353 LOWERY ST (198.4m)		TOORMINA	m2	150		
200000 LUVVERT DI (170.4III)	FROM: House No. 2. TO: Toormina Dd			100		
224 40E CAVANDA DD (EZ 0)	FROM: House No 2 TO: Toormina Rd			1 500		
236405 CAVANBA RD (57.9m)	FROM: End of Bus Bay TO: Toormina High School Gate	TOORMINA	m2	1,500		
236406 CAVANBA RD (114.7m)	FROM: End of Bus Bay TO: Toormina High School Gate FROM: Toormina High School Gate TO: HN 2 Alleena Driv	TOORMINA TOORMINA	m2 m2	600		
	FROM: End of Bus Bay TO: Toormina High School Gate	TOORMINA TOORMINA	m2			
236406 CAVANBA RD (114.7m)	FROM: End of Bus Bay TO: Toormina High School Gate FROM: Toormina High School Gate TO: HN 2 Alleena Driv	TOORMINA TOORMINA TOORMINA	m2 m2	600		
236406 CAVANBA RD (114.7m) 236406 CAVANBA RD (114.7m) 237397 TOORMINA RD (336.4m)	FROM: End of Bus Bay TO: Toormina High School Gate FROM: Toormina High School Gate TO: HN 2 Alleena Driv FROM: Toormina High School Gate TO: HN 2 Alleena Driv	TOORMINA TOORMINA TOORMINA	m2 m2 m2	600 600		
236406 CAVANBA RD (114.7m) 236406 CAVANBA RD (114.7m)	FROM: End of Bus Bay TO: Toormina High School Gate FROM: Toormina High School Gate TO: HN 2 Alleena Driv FROM: Toormina High School Gate TO: HN 2 Alleena Driv	TOORMINA TOORMINA TOORMINA ITOORMINA TOORMINA	m2 m2 m2 m2	600 600 150		

236327 TOORMINA RD (202.4m)	FROM: Crossing Outside School Head North TO: Up To PriTOORMINA	metres	150
	·		
236327 TOORMINA RD (202.4m)	FROM: Crossing Outside School Head North TO: Up To PriTOORMINA	m2	180
236328 TOORMINA RD (318.2m)	FROM: Crossing Outside School Head North TO: To Playfc TOORMINA	metres	150
236365 WALSH CL (41.8m)	FROM: Next To House No 7 TO: Into the Res TOORMINA	m2	150
236358 LYONS RD (435.7m)	FROM: Crn Of Mcfadyn St TO: School Front Gate TOORMINA	metres	150
236358 LYONS RD (435.7m)	FROM: Crn Of Mcfadyn St TO: School Front Gate TOORMINA	m2	225
236358 LYONS RD (435.7m)	FROM: Crn Of Mcfadyn St TO: School Front Gate TOORMINA	m2	450
	-		150
236355 BANGALOW TCE (92.4m)	3	m2	
236910 FIRST AVE (392m)	FROM: Second Ave TO: Eleventh Ave SAWTELL	metres	150
337107 GRAFTON ST L (480.5m)	NANA GLEN	m2	300
236521 PACIFC HWY (206.7m)	FROM: Crn Of Deans Rd TO: To Bridge Western Side BOAMBEE	item	150
236517 PACIFC HWY (136.6m)	FROM: Lindsay Rd Southern end Near Servo TO: To Bridg BOAMBEE	item	750
236514 PACIFC HWY (336.3m)	FROM: 290Mtrs South Of Bruce King Dr TO: 20Mtrs Past EBOAMBEE EAST	item	150
236514 PACIFC HWY (336.3m)	-		
	FROM: 290Mtrs South Of Bruce King Dr TO: 20Mtrs Past EBOAMBEE EAST	m2	3,750
236514 PACIFC HWY (336.3m)	FROM: 290Mtrs South Of Bruce King Dr TO: 20Mtrs Past EBOAMBEE EAST	m2	300
236515 PACIFC HWY (970.9m)	FROM: Crn Of Lyons Rd Head North TO: 20Mtrs Short Of BOAMBEE	item	150
236515 PACIFC HWY (970.9m)	FROM: Crn Of Lyons Rd Head North TO: 20Mtrs Short Of BOAMBEE	m2	7,500
236515 PACIFC HWY (970.9m)	FROM: Crn Of Lyons Rd Head North TO: 20Mtrs Short Of BOAMBEE	m2	3,750
236515 PACIFC HWY (970.9m)	FROM: Crn Of Lyons Rd Head North TO: 20Mtrs Short Of BOAMBEE	item	150
236515 PACIFC HWY (970.9m)	FROM: Crn Of Lyons Rd Head North TO: 20Mtrs Short Of BOAMBEE	item	150
236515 PACIFC HWY (970.9m)	FROM: Crn Of Lyons Rd Head North TO: 20Mtrs Short Of BOAMBEE	m2	1,500
236515 PACIFC HWY (970.9m)	FROM: Crn Of Lyons Rd Head North TO: 20Mtrs Short Of BOAMBEE	m2	7,500
236515 PACIFC HWY (970.9m)	FROM: Crn Of Lyons Rd Head North TO: 20Mtrs Short Of BOAMBEE	m2	150
236515 PACIFC HWY (970.9m)	FROM: Crn Of Lyons Rd Head North TO: 20Mtrs Short Of BOAMBEE	m2	150
236515 PACIFC HWY (970.9m)	FROM: Crn Of Lyons Rd Head North TO: 20Mtrs Short Of BOAMBEE	m2	150
, ,			
236515 PACIFC HWY (970.9m)	FROM: Crn Of Lyons Rd Head North TO: 20Mtrs Short Of BOAMBEE	m2	150
236515 PACIFC HWY (970.9m)	FROM: Crn Of Lyons Rd Head North TO: 20Mtrs Short Of BOAMBEE	m2	150
236515 PACIFC HWY (970.9m)	FROM: Crn Of Lyons Rd Head North TO: 20Mtrs Short Of BOAMBEE	m2	150
236509 PACIFC HWY (427.7m)	FROM: Sporting Fields Entrance South TO: Down Sawtell BOAMBEE	m2	1,500
236509 PACIFC HWY (427.7m)	FROM: Sporting Fields Entrance South TO: Down Sawtell BOAMBEE	item	150
236509 PACIFC HWY (427.7m)	FROM: Sporting Fields Entrance South TO: Down Sawtell BOAMBEE	m2	750
	. •		
236509 PACIFC HWY (427.7m)	FROM: Sporting Fields Entrance South TO: Down Sawtell BOAMBEE	m2	150
236509 PACIFC HWY (427.7m)	FROM: Sporting Fields Entrance South TO: Down Sawtell BOAMBEE	m2	2,250
236509 PACIFC HWY (427.7m)	FROM: Sporting Fields Entrance South TO: Down Sawtell BOAMBEE	m2	3,750
236509 PACIFC HWY (427.7m)	FROM: Sporting Fields Entrance South TO: Down Sawtell BOAMBEE	m2	300
236508 PACIFC HWY (1482.5m)	FROM: Crn Of Stadium Dr South TO: Sporting Fields Entr COFFS HARBOUR	m2	3,750
	. ,		
236508 PACIFC HWY (1482.5m)	FROM: Crn Of Stadium Dr South TO: Sporting Fields Entr COFFS HARBOUR	m2	3,750
236508 PACIFC HWY (1482.5m)	FROM: Crn Of Stadium Dr South TO: Sporting Fields Entr COFFS HARBOUR	m2	3,750
236508 PACIFC HWY (1482.5m)	FROM: Crn Of Stadium Dr South TO: Sporting Fields Entr COFFS HARBOUR	m2	7,500
236508 PACIFC HWY (1482.5m)	FROM: Crn Of Stadium Dr South TO: Sporting Fields Entr COFFS HARBOUR	m2	15,000
236508 PACIFC HWY (1482.5m)	FROM: Crn Of Stadium Dr South TO: Sporting Fields Entr COFFS HARBOUR	m2	7,500
236508 PACIFC HWY (1482.5m)	FROM: Crn Of Stadium Dr South TO: Sporting Fields Entr COFFS HARBOUR	item	300
236508 PACIFC HWY (1482.5m)	FROM: Crn Of Stadium Dr South TO: Sporting Fields Entr COFFS HARBOUR	m2	150
236508 PACIFC HWY (1482.5m)	FROM: Crn Of Stadium Dr South TO: Sporting Fields Entr COFFS HARBOUR	item	150
236508 PACIFC HWY (1482.5m)	FROM: Crn Of Stadium Dr South TO: Sporting Fields Entr COFFS HARBOUR	item	300
236508 PACIFC HWY (1482.5m)	FROM: Crn Of Stadium Dr South TO: Sporting Fields Entr COFFS HARBOUR	item	300
236508 PACIFC HWY (1482.5m)	FROM: Crn Of Stadium Dr South TO: Sporting Fields Entr COFFS HARBOUR	item	150
236508 PACIFC HWY (1482.5m)	FROM: Crn Of Stadium Dr South TO: Sporting Fields Entr COFFS HARBOUR	m2	300
236508 PACIFC HWY (1482.5m)	FROM: Crn Of Stadium Dr South TO: Sporting Fields Entr COFFS HARBOUR	m2	600
236508 PACIFC HWY (1482.5m)	FROM: Crn Of Stadium Dr South TO: Sporting Fields Entr COFFS HARBOUR	m2	300
236769 HOGBIN DR (360.2m)	FROM: Crn Of Christmas Bell Rd TO: Crn Of Howard St COFFS HARBOUR	m2	600
236769 HOGBIN DR (360.2m)	FROM: Crn Of Christmas Bell Rd TO: Crn Of Howard St COFFS HARBOUR	m2	600
236769 HOGBIN DR (360.2m)	FROM: Crn Of Christmas Bell Rd TO: Crn Of Howard St COFFS HARBOUR	m2	450
236770 HOGBIN DR (1337m)	FROM: Crn Of Christmas Bell Rd TO: Crn Of Airport Dr COFFS HARBOUR	m2	150
236770 HOGBIN DR (1337m)	FROM: Crn Of Christmas Bell Rd TO: Crn Of Airport Dr COFFS HARBOUR	m2	300
	·		
236770 HOGBIN DR (1337m)	FROM: Crn Of Christmas Bell Rd TO: Crn Of Airport Dr COFFS HARBOUR	m2	2,250
236770 HOGBIN DR (1337m)	FROM: Crn Of Christmas Bell Rd TO: Crn Of Airport Dr COFFS HARBOUR	m2	600
236770 HOGBIN DR (1337m)	FROM: Crn Of Christmas Bell Rd TO: Crn Of Airport Dr COFFS HARBOUR	m2	600
236770 HOGBIN DR (1337m)	FROM: Crn Of Christmas Bell Rd TO: Crn Of Airport Dr COFFS HARBOUR	m2	300
236770 HOGBIN DR (1337m)	FROM: Crn Of Christmas Bell Rd TO: Crn Of Airport Dr COFFS HARBOUR	m2	600
236770 HOGBIN DR (1337m)	FROM: Crn Of Christmas Bell Rd TO: Crn Of Airport Dr COFFS HARBOUR	m2	2,250
	·		
236770 HOGBIN DR (1337m)	FROM: Crn Of Christmas Bell Rd TO: Crn Of Airport Dr COFFS HARBOUR	m2	2,250
236770 HOGBIN DR (1337m)	FROM: Crn Of Christmas Bell Rd TO: Crn Of Airport Dr COFFS HARBOUR	m2	3,750
236770 HOGBIN DR (1337m)	FROM: Crn Of Christmas Bell Rd TO: Crn Of Airport Dr COFFS HARBOUR	m2	600
236770 HOGBIN DR (1337m)	FROM: Crn Of Christmas Bell Rd TO: Crn Of Airport Dr COFFS HARBOUR	m2	600
236770 HOGBIN DR (1337m)	FROM: Crn Of Christmas Bell Rd TO: Crn Of Airport Dr COFFS HARBOUR	m2	600
236770 HOGBIN DR (1337m)	FROM: Crn Of Christmas Bell Rd TO: Crn Of Airport Dr COFFS HARBOUR	m2	600
	·		
236770 HOGBIN DR (1337m)	FROM: Crn Of Christmas Bell Rd TO: Crn Of Airport Dr COFFS HARBOUR	m2	600
236770 HOGBIN DR (1337m)	FROM: Crn Of Christmas Bell Rd TO: Crn Of Airport Dr COFFS HARBOUR	m2	1,200
236770 HOGBIN DR (1337m)	FROM: Crn Of Christmas Bell Rd TO: Crn Of Airport Dr COFFS HARBOUR	m2	600
236770 HOGBIN DR (1337m)	FROM: Crn Of Christmas Bell Rd TO: Crn Of Airport Dr COFFS HARBOUR	m2	1,800
236770 HOGBIN DR (1337m)	FROM: Crn Of Christmas Bell Rd TO: Crn Of Airport Dr COFFS HARBOUR	m2	600
236770 HOGBIN DR (1337m)	FROM: Crn Of Christmas Bell Rd TO: Crn Of Airport Dr COFFS HARBOUR	m2	600
236770 HOGBIN DR (1337m)	FROM: Crn Of Christmas Bell Rd TO: Crn Of Airport Dr COFFS HARBOUR	m2	600
230770 HOGDIN DK (1337III)	TROWN OF OF OFFICE HAS BELLING TO. OFF OF AILPOIL DE COFFS HARBOUR	1112	000

236770 HOGBIN DR (1337m)	FROM: Crn Of Christmas Bell Rd TO: Crn Of Airport Dr	COFFS HARBOUR	m2	600	
236770 HOGBIN DR (1337m)	FROM: Crn Of Christmas Bell Rd TO: Crn Of Airport Dr	COFFS HARBOUR	m2	4,500	
236770 HOGBIN DR (1337m)	FROM: Crn Of Christmas Bell Rd TO: Crn Of Airport Dr	COFFS HARBOUR	m2	750	
236770 HOGBIN DR (1337m)	FROM: Crn Of Christmas Bell Rd TO: Crn Of Airport Dr	COFFS HARBOUR	m2	2,250	
236770 HOGBIN DR (1337m)	FROM: Crn Of Christmas Bell Rd TO: Crn Of Airport Dr	COFFS HARBOUR	m2	1,200	
236770 HOGBIN DR (1337m)	FROM: Crn Of Christmas Bell Rd TO: Crn Of Airport Dr	COFFS HARBOUR	m2	600	
236770 HOGBIN DR (1337m)	FROM: Crn Of Christmas Bell Rd TO: Crn Of Airport Dr	COFFS HARBOUR	m2	1,200	
236770 HOGBIN DR (1337m)	FROM: Crn Of Christmas Bell Rd TO: Crn Of Airport Dr	COFFS HARBOUR	m2	2,250	
236771 HOGBIN DR (1593.2m)	FROM: Crn Of Airport Dr TO: Crn Of Doug Knight Dr	COFFS HARBOUR	m2	2,250	
236771 HOGBIN DR (1593.2m)	FROM: Crn Of Airport Dr TO: Crn Of Doug Knight Dr	COFFS HARBOUR	m2	2,250	
236771 HOGBIN DR (1593.2m)	FROM: Crn Of Airport Dr TO: Crn Of Doug Knight Dr	COFFS HARBOUR	m2	2,250	
236771 HOGBIN DR (1593.2m)	FROM: Crn Of Airport Dr TO: Crn Of Doug Knight Dr	COFFS HARBOUR	m2	7,500	
236771 HOGBIN DR (1593.2m)	FROM: Crn Of Airport Dr TO: Crn Of Doug Knight Dr	COFFS HARBOUR	m2	7,500	
236771 HOGBIN DR (1593.2m)	FROM: Crn Of Airport Dr TO: Crn Of Doug Knight Dr	COFFS HARBOUR	m2	7,500	150 year 4
236771 HOGBIN DR (1593.2m)	FROM: Crn Of Airport Dr TO: Crn Of Doug Knight Dr	COFFS HARBOUR	m2	3,750	150 year 4
236771 HOGBIN DR (1593.2m)	FROM: Crn Of Airport Dr TO: Crn Of Doug Knight Dr	COFFS HARBOUR		3,750	
			m2	600	
236771 HOGBIN DR (1593.2m)	FROM: Crn Of Airport Dr TO: Crn Of Doug Knight Dr	COFFS HARBOUR	m2		
236771 HOGBIN DR (1593.2m)	FROM: Crn Of Airport Dr TO: Crn Of Doug Knight Dr	COFFS HARBOUR	m2	600	
236771 HOGBIN DR (1593.2m)	FROM: Crn Of Airport Dr TO: Crn Of Doug Knight Dr	COFFS HARBOUR	m2	7,500	
236771 HOGBIN DR (1593.2m)	FROM: Crn Of Airport Dr TO: Crn Of Doug Knight Dr	COFFS HARBOUR	m2	7,500	
236771 HOGBIN DR (1593.2m)	FROM: Crn Of Airport Dr TO: Crn Of Doug Knight Dr	COFFS HARBOUR	m2	3,750	
236771 HOGBIN DR (1593.2m)	FROM: Crn Of Airport Dr TO: Crn Of Doug Knight Dr	COFFS HARBOUR	m2	7,500	
236771 HOGBIN DR (1593.2m)	FROM: Crn Of Airport Dr TO: Crn Of Doug Knight Dr	COFFS HARBOUR	m2	300	
236771 HOGBIN DR (1593.2m)	FROM: Crn Of Airport Dr TO: Crn Of Doug Knight Dr	COFFS HARBOUR	m2	600	
236771 HOGBIN DR (1593.2m)	FROM: Crn Of Airport Dr TO: Crn Of Doug Knight Dr	COFFS HARBOUR	m2	3,750	
236771 HOGBIN DR (1593.2m)	FROM: Crn Of Airport Dr TO: Crn Of Doug Knight Dr	COFFS HARBOUR	m2	7,500	
236771 HOGBIN DR (1593.2m)	FROM: Crn Of Airport Dr TO: Crn Of Doug Knight Dr	COFFS HARBOUR	m2	600	
236771 HOGBIN DR (1593.2m)	FROM: Crn Of Airport Dr TO: Crn Of Doug Knight Dr	COFFS HARBOUR	m2	3,750	
236771 HOGBIN DR (1593.2m)	FROM: Crn Of Airport Dr TO: Crn Of Doug Knight Dr	COFFS HARBOUR	m2	600	
236771 HOGBIN DR (1593.2m)	FROM: Crn Of Airport Dr TO: Crn Of Doug Knight Dr	COFFS HARBOUR	m2	3,750	
236771 HOGBIN DR (1593.2m)	FROM: Crn Of Airport Dr TO: Crn Of Doug Knight Dr	COFFS HARBOUR	m2	3,750	
236771 HOGBIN DR (1593.2m)	FROM: Crn Of Airport Dr TO: Crn Of Doug Knight Dr	COFFS HARBOUR	m2	2,250	
236771 HOGBIN DR (1593.2m)	FROM: Crn Of Airport Dr TO: Crn Of Doug Knight Dr	COFFS HARBOUR	m2	600	
236771 HOGBIN DR (1593.2m)	FROM: Crn Of Airport Dr TO: Crn Of Doug Knight Dr	COFFS HARBOUR	m2	600	
236771 HOGBIN DR (1593.2m)	FROM: Crn Of Airport Dr TO: Crn Of Doug Knight Dr	COFFS HARBOUR	m2	2,250	
236771 HOGBIN DR (1593.2m)	FROM: Crn Of Airport Dr TO: Crn Of Doug Knight Dr	COFFS HARBOUR	m2	2,250	
236771 HOGBIN DR (1593.2m)	FROM: Crn Of Airport Dr TO: Crn Of Doug Knight Dr	COFFS HARBOUR	m2	600	
236771 HOGBIN DR (1593.2m)	FROM: Crn Of Airport Dr TO: Crn Of Doug Knight Dr	COFFS HARBOUR	m2	600	
236771 HOGBIN DR (1593.2m)	FROM: Crn Of Airport Dr TO: Crn Of Doug Knight Dr	COFFS HARBOUR	m2	2,250	
236771 HOGBIN DR (1593.2m)	FROM: Crn Of Airport Dr TO: Crn Of Doug Knight Dr	COFFS HARBOUR	m2	2,250	
236771 HOGBIN DR (1593.2m)		COFFS HARBOUR			
	FROM: Crn Of Airport Dr TO: Crn Of Doug Knight Dr		m2	2,250	
236771 HOGBIN DR (1593.2m)	FROM: Crn Of Airport Dr TO: Crn Of Doug Knight Dr	COFFS HARBOUR	m2	2,250	
236771 HOGBIN DR (1593.2m)	FROM: Crn Of Airport Dr TO: Crn Of Doug Knight Dr	COFFS HARBOUR	m2	3,750	
236771 HOGBIN DR (1593.2m)	FROM: Crn Of Airport Dr TO: Crn Of Doug Knight Dr	COFFS HARBOUR	m2	3,000	
236771 HOGBIN DR (1593.2m)	FROM: Crn Of Airport Dr TO: Crn Of Doug Knight Dr	COFFS HARBOUR	m2	1,500	
236771 HOGBIN DR (1593.2m)	FROM: Crn Of Airport Dr TO: Crn Of Doug Knight Dr	COFFS HARBOUR	m2	600	
236771 HOGBIN DR (1593.2m)	FROM: Crn Of Airport Dr TO: Crn Of Doug Knight Dr	COFFS HARBOUR	m2	1,500	
236772 HOGBIN DR (1483.3m)	FROM: Crn Of Doug Knight Dr TO: To Start Of Bridge Sa		m2	7,500	
236772 HOGBIN DR (1483.3m)	FROM: Crn Of Doug Knight Dr TO: To Start Of Bridge Sa		m2	600	
236772 HOGBIN DR (1483.3m)	FROM: Crn Of Doug Knight Dr TO: To Start Of Bridge Sa	w.COFFS HARBOUR	m2	300	
236772 HOGBIN DR (1483.3m)	FROM: Crn Of Doug Knight Dr TO: To Start Of Bridge Sa	w.COFFS HARBOUR	m2	600	
236772 HOGBIN DR (1483.3m)	FROM: Crn Of Doug Knight Dr TO: To Start Of Bridge Sa	w.COFFS HARBOUR	m2	3,000	
236772 HOGBIN DR (1483.3m)	FROM: Crn Of Doug Knight Dr TO: To Start Of Bridge Sa	w.COFFS HARBOUR	m2	1,200	
236772 HOGBIN DR (1483.3m)	FROM: Crn Of Doug Knight Dr TO: To Start Of Bridge Sa	w COFFS HARBOUR	m2	900	
236772 HOGBIN DR (1483.3m)	FROM: Crn Of Doug Knight Dr TO: To Start Of Bridge Sa	w COFFS HARBOUR	m2	750	
236772 HOGBIN DR (1483.3m)	FROM: Crn Of Doug Knight Dr TO: To Start Of Bridge Sa	w COFFS HARBOUR	m2	900	
236772 HOGBIN DR (1483.3m)	FROM: Crn Of Doug Knight Dr TO: To Start Of Bridge Sa	w.COFFS HARBOUR	m2	900	
236772 HOGBIN DR (1483.3m)	FROM: Crn Of Doug Knight Dr TO: To Start Of Bridge Sa	w.COFFS HARBOUR	m2	900	
236772 HOGBIN DR (1483.3m)	FROM: Crn Of Doug Knight Dr TO: To Start Of Bridge Sa	w COFFS HARBOUR	m2	1,200	
236772 HOGBIN DR (1483.3m)	FROM: Crn Of Doug Knight Dr TO: To Start Of Bridge Sa	w COFFS HARBOUR	m2	600	
236772 HOGBIN DR (1483.3m)	FROM: Crn Of Doug Knight Dr TO: To Start Of Bridge Sa	w COFFS HARBOUR	m2	1,200	
236772 HOGBIN DR (1483.3m)	FROM: Crn Of Doug Knight Dr TO: To Start Of Bridge Sa	w COFFS HARBOUR	m2	1,200	
236772 HOGBIN DR (1483.3m)	FROM: Crn Of Doug Knight Dr TO: To Start Of Bridge Sa	w.COFFS HARBOUR	m2	600	
236772 HOGBIN DR (1483.3m)	FROM: Crn Of Doug Knight Dr TO: To Start Of Bridge Sa		m2	600	
236772 HOGBIN DR (1483.3m)	FROM: Crn Of Doug Knight Dr TO: To Start Of Bridge Sa		m2	600	
236772 HOGBIN DR (1483.3m)	FROM: Crn Of Doug Knight Dr TO: To Start Of Bridge Sa		m2	600	
236772 HOGBIN DR (1483.3m)	FROM: Crn Of Doug Knight Dr TO: To Start Of Bridge Sa		m2	1,200	
236772 HOGBIN DR (1483.3m)	FROM: Crn Of Doug Knight Dr TO: To Start Of Bridge Sa		m2	3,000	
236772 HOGBIN DR (1483.3m)	FROM: Crn Of Doug Knight Dr TO: To Start Of Bridge Sa		m2	600	
236772 HOGBIN DR (1483.3m)	FROM: Crn Of Doug Knight Dr TO: To Start Of Bridge Sa		m2	1,200	
236772 HOGBIN DR (1483.3m)	FROM: Crn Of Doug Knight Dr TO: To Start Of Bridge Sa		m2	600	
236772 HOGBIN DR (1483.3m)	FROM: Crn Of Doug Knight Dr TO: To Start Of Bridge Sa		m2	600	
236772 HOGBIN DR (1483.3m)	FROM: Crn Of Doug Knight Dr TO: To Start Of Bridge Sa		m2	1,500	
236772 HOGBIN DR (1483.3m)	FROM: Crn Of Doug Knight Dr TO: To Start Of Bridge Sa		m2	600	
				- 30	

236772 HOGBIN DR (1483.3m)	FROM: Crn Of Doug Knight Dr TO: To Start Of Bridge Sav	COFFS HARBOUR	m2	1,200		
236772 HOGBIN DR (1483.3m)	FROM: Crn Of Doug Knight Dr TO: To Start Of Bridge Sav	COFFS HARBOUR	m2	1,200		
236772 HOGBIN DR (1483.3m)	FROM: Crn Of Doug Knight Dr TO: To Start Of Bridge Sav	COFFS HARBOUR	m2	33,000		
236772 HOGBIN DR (1483.3m)	FROM: Crn Of Doug Knight Dr TO: To Start Of Bridge Sav		m2	3,000	150,000	year 5
236772 HOGBIN DR (1483.3m)	FROM: Crn Of Doug Knight Dr TO: To Start Of Bridge Sav		m2	60,000	,	,
` ,				300		
236772 HOGBIN DR (1483.3m)	FROM: Crn Of Doug Knight Dr TO: To Start Of Bridge Sav		m2			
236772 HOGBIN DR (1483.3m)	FROM: Crn Of Doug Knight Dr TO: To Start Of Bridge Sav		m2	2,250		
236772 HOGBIN DR (1483.3m)	FROM: Crn Of Doug Knight Dr TO: To Start Of Bridge Sav	COFFS HARBOUR	m2	300		
236772 HOGBIN DR (1483.3m)	FROM: Crn Of Doug Knight Dr TO: To Start Of Bridge Sav	COFFS HARBOUR	m2	600		
236772 HOGBIN DR (1483.3m)	FROM: Crn Of Doug Knight Dr TO: To Start Of Bridge Sav	COFFS HARBOUR	m2	600		
236429 HOGBIN DR (711m)	FROM: Crn Of Rex Hardarce Lane TO: Head North Toward	TOORMINA	m2	600		
236429 HOGBIN DR (711m)	FROM: Crn Of Rex Hardarce Lane TO: Head North Toward		m2	1,500		
236429 HOGBIN DR (711m)	FROM: Crn Of Rex Hardarce Lane TO: Head North Toward		m2	600		
236429 HOGBIN DR (711m)	FROM: Crn Of Rex Hardarce Lane TO: Head North Toward		m2	1,200		
236429 HOGBIN DR (711m)	FROM: Crn Of Rex Hardarce Lane TO: Head North Toward	TOORMINA	m2	600		
236429 HOGBIN DR (711m)	FROM: Crn Of Rex Hardarce Lane TO: Head North Toward	TOORMINA	m2	600		
236429 HOGBIN DR (711m)	FROM: Crn Of Rex Hardarce Lane TO: Head North Toward	TOORMINA	m2	600		
236429 HOGBIN DR (711m)	FROM: Crn Of Rex Hardarce Lane TO: Head North Toward	TOORMINA	m2	600		
236429 HOGBIN DR (711m)	FROM: Crn Of Rex Hardarce Lane TO: Head North Toward	TOORMINA	m2	1,200		
236429 HOGBIN DR (711m)	FROM: Crn Of Rex Hardarce Lane TO: Head North Toward		m2	1,200		
236429 HOGBIN DR (711m)	FROM: Crn Of Rex Hardarce Lane TO: Head North Toward		m2	600		
236429 HOGBIN DR (711m)	FROM: Crn Of Rex Hardarce Lane TO: Head North Toward		m2	600		
236429 HOGBIN DR (711m)	FROM: Crn Of Rex Hardarce Lane TO: Head North Toward	TOORMINA	m2	1,200		
236429 HOGBIN DR (711m)	FROM: Crn Of Rex Hardarce Lane TO: Head North Toward	TOORMINA	m2	1,200		
236429 HOGBIN DR (711m)	FROM: Crn Of Rex Hardarce Lane TO: Head North Toward	TOORMINA	m2	600		
236429 HOGBIN DR (711m)	FROM: Crn Of Rex Hardarce Lane TO: Head North Toward	TOORMINA	m2	600		
236429 HOGBIN DR (711m)	FROM: Crn Of Rex Hardarce Lane TO: Head North Toward		m2	1,500		
236429 HOGBIN DR (711m)	FROM: Crn Of Rex Hardarce Lane TO: Head North Toward		m2	1,500		
236429 HOGBIN DR (711m)	FROM: Crn Of Rex Hardarce Lane TO: Head North Toward		m2	600		
236429 HOGBIN DR (711m)	FROM: Crn Of Rex Hardarce Lane TO: Head North Toward	TOORMINA	m2	600		
236428 HOGBIN DR (202.1m)	FROM: Crn Of Rex Hardarce Lane TO: Head South	TOORMINA	m2	600		
236428 HOGBIN DR (202.1m)	FROM: Crn Of Rex Hardarce Lane TO: Head South	TOORMINA	m2	600		
236428 HOGBIN DR (202.1m)	FROM: Crn Of Rex Hardarce Lane TO: Head South	TOORMINA	m2	600		
236428 HOGBIN DR (202.1m)	FROM: Crn Of Rex Hardarce Lane TO: Head South	TOORMINA	m2	600		
236428 HOGBIN DR (202.1m)	FROM: Crn Of Rex Hardarce Lane TO: Head South	TOORMINA	m2	600		
236428 HOGBIN DR (202.1m)	FROM: Crn Of Rex Hardarce Lane TO: Head South	TOORMINA	m2	600		
236428 HOGBIN DR (202.1m)	FROM: Crn Of Rex Hardarce Lane TO: Head South	TOORMINA	m2	600		
236427 HOGBIN DR (381.2m)	FROM: Crn Of Barcoo Court TO: Start Of Football Oval	TOORMINA	m2	300		
236427 HOGBIN DR (381.2m)	FROM: Crn Of Barcoo Court TO: Start Of Football Oval	TOORMINA	m2	300		
337107 GRAFTON ST L (480.5m)		NANA GLEN	m2	750		
337100 PACIFC HWY W (233.2m)		WOOLGOOLGA	m2	300		
337101 PACIFC HWY W (253.3m)		WOOLGOOLGA	m2	750		
337101 PACIFC HWY W (253.3m)		WOOLGOOLGA	m2	300		
337101 PACIFC HWY W (253.3m)		WOOLGOOLGA	m2	300		
·	FROM Combinator Of Find Court Board TO, Through Brown					
237495 CARRINGTON ST (449m)	FROM: Carrington St End Grass Road TO: Through Reserv		item	150		
236713 WHARF ST (101.8m)	FROM: House No 19 TO: House No 29	WOOLGOOLGA	m2	300		
236710 MARKET ST (198.1m)	FROM: Northern Side Of Market St TO: Corner To Corner	WOOLGOOLGA	m2	900		
236823 BEACH ST (90.4m)		WOOLGOOLGA	m2	7,500		
237393 NIGHTINGALE ST (68.5m)	FROM: Crn Of Nelson St TO: Crn Of Waterloo St	WOOLGOOLGA	m2	300		
236711 NIGHTINGALE ST (130.2m)	FROM: Crn Of Market St TO: Crn of Trafalgar St	WOOLGOOLGA	m2	300		
236710 MARKET ST (198.1m)	FROM: Northern Side Of Market St TO: Corner To Corner		m2	300		
· ·	FROM: Northern Side Of Market St. TO: Corner To Corner					
236710 MARKET ST (198.1m)			m2	600		
236710 MARKET ST (198.1m)	FROM: Northern Side Of Market St TO: Corner To Corner		m2	1,500		
236710 MARKET ST (198.1m)	FROM: Northern Side Of Market St TO: Corner To Corner	WOOLGOOLGA	m2	150		
380476 ADMIRALTY DRIVE (229.3m)	ADMIRALTY DRIVE	SAFETY BEACH	m2	450		
380472 ADMIRALTY DRIVE (104.5m)	ADMIRALTY DRIVE	SAFETY BEACH	hours	300		
337076 SALTWATER CRESCENT (81m)		CORINDI BEACH	m2	150		
337071 PACIFIC STREET (233m)		CORINDI BEACH	m2	600		
236656 JABIRU WAY (164.8m)	FROM: House No 9 Macdouguall St TO: House No 15	CORINDI BEACH	m2	300		
236656 JABIRU WAY (164.8m)	FROM: House No 9 Macdouguall St TO: House No 15	CORINDI BEACH	m2	300		
236654 GOLDEN PENDA DR (121.9m)	FROM: Tasman St TO: Lomandra Crt	CORINDI BEACH	m2	300		
236654 GOLDEN PENDA DR (121.9m)	FROM: Tasman St TO: Lomandra Crt	CORINDI BEACH	m2	300		
337083 SIMON ST (289.3m)		CORINDI BEACH	m2	150		
337083 SIMON ST (289.3m)		CORINDI BEACH	m2	300		
237139 MATHEWS PDE (238.3m)	FROM: House No 87 TO: House No 59	CORINDI BEACH	m2	300		
237139 MATHEWS PDE (238.3m)	FROM: House No 87 TO: House No 59	CORINDI BEACH	m2	150		
337083 SIMON ST (289.3m)		CORINDI BEACH		1,200		
			m2			
337074 SALTWATER CRESCENT (401.5n		CORINDI BEACH	m2	600		
337074 SALTWATER CRESCENT (401.5n		CORINDI BEACH	m2	150		
236650 PACIFIC ST (905.1m)	FROM: Crn Of Coral St TO: House No 95	CORINDI BEACH	m2	150		
236651 CORAL ST (223.6m)	FROM: Pacific St TO: Red Rock Rd	CORINDI BEACH	m2	600		
236650 PACIFIC ST (905.1m)	FROM: Crn Of Coral St TO: House No 95	CORINDI BEACH	m2	900		
236650 PACIFIC ST (905.1m)	FROM: Crn Of Coral St TO: House No 95	CORINDI BEACH	m2	600		
236714 SCARBOROUGH ST (254.4m)	FROM: Crn Of Beach St Eastern Side TO: Crn Of Hastings		m2	600		
(204.411)	o o. bodon or Educini oldo 10. oili oi ilastiliys		1112	500		

236714 SCARBOROUGH ST (254.4m)	FROM: Crn Of Beach St Eastern Side TO: Crn Of Hastings	WOOLGOOLGA	m2	300		
236716 SHORT ST (128.5m)	FROM: Crn Of Beach St North Side TO: Crn Of Scarborou	c WOOLGOOLGA	m2	150		
337102 BEACH ST W (401.2m)		WOOLGOOLGA	m2	150		
337102 BEACH ST W (401.2m)		WOOLGOOLGA	m2	150		
	FROM: Same Number TO:					
237358 SAYE CL (17.9m)		SANDY BEACH	m2	600		
236454 DIAMOND HEAD DR (370.1m)	FROM: Pacific Hwy TO: No 100 Diamond Head Dr	SANDY BEACH	m2	150		
237282 SANDY BEACH DR (66.7m)	FROM: Opp House No 100 TO: Down To Boat Ramp	SANDY BEACH	hours	450		
236831 DIAMOND HEAD DR (210.2m)	FROM: Coral Dr TO: Mahogany Ave	SANDY BEACH	m2	300		
236831 DIAMOND HEAD DR (210.2m)	FROM: Coral Dr TO: Mahogany Ave	SANDY BEACH	m2	150		
236831 DIAMOND HEAD DR (210.2m)	FROM: Coral Dr TO: Mahogany Ave	SANDY BEACH	m2	600		
236487 BLUFF RD (135.8m)	FROM: Outside House No 70 TO: Outside House No 76	EMERALD BEACH	m2	1,050		
236487 BLUFF RD (135.8m)	FROM: Outside House No 70 TO: Outside House No 76	EMERALD BEACH	m2	750		
236438 FIDDAMAN RD (195.2m)	FROM: Crn Of Islandview St TO: Crn Of Fishermans Dr	EMERALD BEACH	m2	150		
237273 FIDDAMAN RD (12.6m)	FROM: House No 104 TO: House No 104	EMERALD BEACH	m2	300		
104010 FIDDAMAN RD (34.7m)		EMERALD BEACH	hours	750		
236437 FIDDAMAN RD (210.7m)	FROM: Crn Of Fishermans Dr TO: House No 117	EMERALD BEACH	m2	300		
236437 FIDDAMAN RD (210.7m)	FROM: Crn Of Fishermans Dr TO: House No 117	EMERALD BEACH	m2	300		
236437 FIDDAMAN RD (210.7m)	FROM: Crn Of Fishermans Dr TO: House No 117	EMERALD BEACH	m2	300		
237265 FIRMAN DR (173.3m)	FROM: 75 Mtrs Past Timbertops Dr North TO: Behide Hou	u COFFS HARBOUR	m2	7,500		
236547 FERNLEIGH/DAINTREE (63.6m)	FROM: House No 22 Fernleight Ave TO: House No 19 Dai	ir KORORA	m2	7,500		
236547 FERNI FIGH/DAINTREF (63.6m)	FROM: House No 22 Fernleight Ave TO: House No 19 Dai	ir KORORA	m2	1,200		
	FROM: House No 31 TO: Down Towards House No 33	KORORA				
236829 SANDY BEACH RD (40.7m)			m2	150		
237208 BREAKERS WAY (26.4m)	FROM: House No 30 TO: 26m Into Res	KORORA	m2	300		
237213 JAMES SMALL DR (107.6m)	FROM: House No 39 TO: House No 29	KORORA	m2	750		
236731 WOOLGOOLGA RD (240.3m)	FROM: Crn Of Bray St TO: Crn Of Argyll St	COFFS HARBOUR	m2	300		
236731 WOOLGOOLGA RD (240.3m)	FROM: Crn Of Bray St TO: Crn Of Argyll St	COFFS HARBOUR	m2	300		
236731 WOOLGOOLGA RD (240.3m)	FROM: Crn Of Bray St TO: Crn Of Argyll St	COFFS HARBOUR	m2	150		
	3					
236731 WOOLGOOLGA RD (240.3m)	FROM: Crn Of Bray St TO: Crn Of Argyll St	COFFS HARBOUR	m2	150		
236731 WOOLGOOLGA RD (240.3m)	FROM: Crn Of Bray St TO: Crn Of Argyll St	COFFS HARBOUR	m2	300		
237455 WOOLGOOLGA RD (232.5m)	FROM: Crn Of Wentworth Ave TO: Crn Of Argyll St	COFFS HARBOUR	m2	300		
237455 WOOLGOOLGA RD (232.5m)	FROM: Crn Of Wentworth Ave TO: Crn Of Argyll St	COFFS HARBOUR	m2	900		
237455 WOOLGOOLGA RD (232.5m)	FROM: Crn Of Wentworth Ave TO: Crn Of Argyll St	COFFS HARBOUR	m2	300		
	65		m2	150		
236894 WOOLGOOLGA RD (323.3m)	FROM: Crn Of Bailey Ave Along HWY TO: Rear Of House					
236893 WOOLGOOLGA RD (105.6m)	FROM: Crn Of Bailey Ave TO: Crn Of Wentworth Ave	COFFS HARBOUR	m2	300		
337133 PACIFC HWY (303m)		NORTH BOAMBEE VAL	m2	300		
337133 PACIFC HWY (303m)		NORTH BOAMBEE VAL	m2	7,500		
236636 ISLES DR (124.6m)	FROM: Crn Of Englands Rd TO: House No 51 Eastern Sid	ENORTH BOAMBEE VAL	m2	150		
236636 ISLES DR (124.6m)	FROM: Crn Of Englands Rd TO: House No 51 Fastern Sid	eNORTH BOAMBEE VAL	m2	300		
236636 ISLES DR (124.6m)	FROM: Crn Of Englands Rd TO: House No 51 Eastern Sid		m2	300		
236636 ISLES DR (124.6m)	FROM: Crn Of Englands Rd TO: House No 51 Eastern Sid	€NORTH BOAMBEE VAL	m2	900		
236636 ISLES DR (124.6m) 237205 HALLS RD (130.4m)	FROM: Crn Of Englands Rd TO: House No 51 Eastern Sid FROM: House No 26 TO: House No 5 Lophostemon Dr					
236636 ISLES DR (124.6m)	FROM: Crn Of Englands Rd TO: House No 51 Eastern Sid	€NORTH BOAMBEE VAL	m2	900		
236636 ISLES DR (124.6m) 237205 HALLS RD (130.4m)	FROM: Crn Of Englands Rd TO: House No 51 Eastern Sid FROM: House No 26 TO: House No 5 Lophostemon Dr	enorth Boambee Val North Boambee Val	m2 m2	900 300	150,000	year 6
236636 ISLES DR (124.6m) 237205 HALLS RD (130.4m) 237203 LOPHOSTEMON DR (96m) 237204 ELLIS CRES (150m)	FROM: Crn Of Englands Rd TO: House No 51 Eastern Sid FROM: House No 26 TO: House No 5 Lophostemon Dr FROM: Crn Of House No 2 Ellis Crs TO: House No 15 FROM: Crn Of Lophostemon Sr TO: House No 14	enorth Boambee Val North Boambee Val North Boambee Val North Boambee Val	m2 m2 m2	900 300 450 600	150,000	year 6
236636 ISLES DR (124.6m) 237205 HALLS RD (130.4m) 237203 LOPHOSTEMON DR (96m) 237204 ELLIS CRES (150m) 237204 ELLIS CRES (150m)	FROM: Crn Of Englands Rd TO: House No 51 Eastern Sid FROM: House No 26 TO: House No 5 Lophostemon Dr FROM: Crn Of House No 2 Ellis Crs TO: House No 15 FROM: Crn Of Lophostemon Sr TO: House No 14 FROM: Crn Of Lophostemon Sr TO: House No 14	ENORTH BOAMBEE VAL NORTH BOAMBEE VAL NORTH BOAMBEE VAL NORTH BOAMBEE VAL NORTH BOAMBEE VAL	m2 m2 m2 m2 m2	900 300 450 600 300	150,000	year 6
236636 ISLES DR (124.6m) 237205 HALLS RD (130.4m) 237203 LOPHOSTEMON DR (96m) 237204 ELLIS CRES (150m) 237204 ELLIS CRES (150m) 237204 ELLIS CRES (150m)	FROM: Crn Of Englands Rd TO: House No 51 Eastern Sid FROM: House No 26 TO: House No 5 Lophostemon Dr FROM: Crn Of House No 2 Ellis Crs TO: House No 15 FROM: Crn Of Lophostemon Sr TO: House No 14 FROM: Crn Of Lophostemon Sr TO: House No 14 FROM: Crn Of Lophostemon Sr TO: House No 14	ENORTH BOAMBEE VAL NORTH BOAMBEE VAL NORTH BOAMBEE VAL NORTH BOAMBEE VAL NORTH BOAMBEE VAL NORTH BOAMBEE VAL	m2 m2 m2 m2 m2 m2	900 300 450 600 300 450	150,000	year 6
236636 ISLES DR (124.6m) 237205 HALLS RD (130.4m) 237203 LOPHOSTEMON DR (96m) 237204 ELLIS CRES (150m) 237204 ELLIS CRES (150m) 237204 ELLIS CRES (150m) 236781 PACIFIC HWY (150.1m)	FROM: Crn Of Englands Rd TO: House No 51 Eastern Sid FROM: House No 26 TO: House No 5 Lophostemon Dr FROM: Crn Of House No 2 Ellis Crs TO: House No 15 FROM: Crn Of Lophostemon Sr TO: House No 14 FROM: Crn Of Lophostemon Sr TO: House No 14 FROM: Crn Of Lophostemon Sr TO: House No 14 FROM: Crn Of Halls Rd TO: House No 168 (Big Windmill)	ENORTH BOAMBEE VAL NORTH BOAMBEE VAL NORTH BOAMBEE VAL NORTH BOAMBEE VAL NORTH BOAMBEE VAL NORTH BOAMBEE VAL NORTH BOAMBEE VAL	m2 m2 m2 m2 m2 m2 m2 m2	900 300 450 600 300 450 3,000	150,000	year 6
236636 ISLES DR (124.6m) 237205 HALLS RD (130.4m) 237203 LOPHOSTEMON DR (96m) 237204 ELLIS CRES (150m) 237204 ELLIS CRES (150m) 237204 ELLIS CRES (150m) 236781 PACIFIC HWY (150.1m) 236781 PACIFIC HWY (150.1m)	FROM: Crn Of Englands Rd TO: House No 51 Eastern Sid FROM: House No 26 TO: House No 5 Lophostemon Dr FROM: Crn Of House No 2 Ellis Crs TO: House No 15 FROM: Crn Of Lophostemon Sr TO: House No 14 FROM: Crn Of Lophostemon Sr TO: House No 14 FROM: Crn Of Lophostemon Sr TO: House No 14 FROM: Crn Of Halls Rd TO: House No 168 (Big Windmill) FROM: Crn Of Halls Rd TO: House No 168 (Big Windmill)	ENORTH BOAMBEE VAL NORTH BOAMBEE VAL	m2 m2 m2 m2 m2 m2	900 300 450 600 300 450	150,000	year 6
236636 ISLES DR (124.6m) 237205 HALLS RD (130.4m) 237203 LOPHOSTEMON DR (96m) 237204 ELLIS CRES (150m) 237204 ELLIS CRES (150m) 237204 ELLIS CRES (150m) 236781 PACIFIC HWY (150.1m)	FROM: Crn Of Englands Rd TO: House No 51 Eastern Sid FROM: House No 26 TO: House No 5 Lophostemon Dr FROM: Crn Of House No 2 Ellis Crs TO: House No 15 FROM: Crn Of Lophostemon Sr TO: House No 14 FROM: Crn Of Lophostemon Sr TO: House No 14 FROM: Crn Of Lophostemon Sr TO: House No 14 FROM: Crn Of Halls Rd TO: House No 168 (Big Windmill)	ENORTH BOAMBEE VAL NORTH BOAMBEE VAL NORTH BOAMBEE VAL NORTH BOAMBEE VAL NORTH BOAMBEE VAL NORTH BOAMBEE VAL NORTH BOAMBEE VAL	m2 m2 m2 m2 m2 m2 m2 m2	900 300 450 600 300 450 3,000	150,000	year 6
236636 ISLES DR (124.6m) 237205 HALLS RD (130.4m) 237203 LOPHOSTEMON DR (96m) 237204 ELLIS CRES (150m) 237204 ELLIS CRES (150m) 237204 ELLIS CRES (150m) 236781 PACIFIC HWY (150.1m) 236781 PACIFIC HWY (150.1m)	FROM: Crn Of Englands Rd TO: House No 51 Eastern Sid FROM: House No 26 TO: House No 5 Lophostemon Dr FROM: Crn Of House No 2 Ellis Crs TO: House No 15 FROM: Crn Of Lophostemon Sr TO: House No 14 FROM: Crn Of Lophostemon Sr TO: House No 14 FROM: Crn Of Lophostemon Sr TO: House No 14 FROM: Crn Of Halls Rd TO: House No 168 (Big Windmill) FROM: Crn Of Halls Rd TO: House No 168 (Big Windmill)	ENORTH BOAMBEE VAL NORTH BOAMBEE VAL	m2 m2 m2 m2 m2 m2 m2 m2 m2	900 300 450 600 300 450 3,000 600	150,000	year 6
236636 ISLES DR (124.6m) 237205 HALLS RD (130.4m) 237203 LOPHOSTEMON DR (96m) 237204 ELLIS CRES (150m) 237204 ELLIS CRES (150m) 237204 ELLIS CRES (150m) 236781 PACIFIC HWY (150.1m) 236781 PACIFIC HWY (150.1m) 237363 BELLINGEN RD (314.4m) 236881 ELIZABETH ST (137.2m)	FROM: Crn Of Englands Rd TO: House No 51 Eastern Sid FROM: House No 26 TO: House No 5 Lophostemon Dr FROM: Crn Of House No 2 Ellis Crs TO: House No 15 FROM: Crn Of Lophostemon Sr TO: House No 14 FROM: Crn Of Lophostemon Sr TO: House No 14 FROM: Crn Of Lophostemon Sr TO: House No 14 FROM: Crn Of Halls Rd TO: House No 168 (Big Windmill) FROM: Crn Of Halls Rd TO: House No 168 (Big Windmill) FROM: Crn Of Halls Rd TO: House No 168 (Big Windmill) FROM: House No 44 Bellingen Rd TO: Combine St FROM: Combine St TO: Toormina Place	ENORTH BOAMBEE VAL NORTH BOAMBEE VAL COFFS HARBOUR	m2 m2 m2 m2 m2 m2 m2 m2 m2 m2 m2	900 300 450 600 300 450 3,000 600 300 900	150,000	year 6
236636 ISLES DR (124.6m) 237205 HALLS RD (130.4m) 237203 LOPHOSTEMON DR (96m) 237204 ELLIS CRES (150m) 237204 ELLIS CRES (150m) 237204 ELLIS CRES (150m) 236781 PACIFIC HWY (150.1m) 236781 PACIFIC HWY (150.1m) 237363 BELLINGEN RD (314.4m) 236881 ELIZABETH ST (137.2m) 236881 ELIZABETH ST (137.2m)	FROM: Crn Of Englands Rd TO: House No 51 Eastern Sid FROM: House No 26 TO: House No 5 Lophostemon Dr FROM: Crn Of House No 2 Ellis Crs TO: House No 15 FROM: Crn Of Lophostemon Sr TO: House No 14 FROM: Crn Of Lophostemon Sr TO: House No 14 FROM: Crn Of Lophostemon Sr TO: House No 14 FROM: Crn Of Halls Rd TO: House No 168 (Big Windmill) FROM: Crn Of Halls Rd TO: House No 168 (Big Windmill) FROM: Crn Of Halls Rd TO: House No 168 (Big Windmill) FROM: House No 44 Bellingen Rd TO: Combine St FROM: Combine St TO: Toormina Place	ENORTH BOAMBEE VAL NORTH BOAMBEE VAL COFFS HARBOUR COFFS HARBOUR	m2 m2 m2 m2 m2 m2 m2 m2 m2 m2 m2 m2	900 300 450 600 300 450 3,000 600 300 900 600	150,000	year 6
236636 ISLES DR (124.6m) 237205 HALLS RD (130.4m) 237203 LOPHOSTEMON DR (96m) 237204 ELLIS CRES (150m) 237204 ELLIS CRES (150m) 237204 ELLIS CRES (150m) 236781 PACIFIC HWY (150.1m) 236781 PACIFIC HWY (150.1m) 237363 BELLINGEN RD (314.4m) 236881 ELIZABETH ST (137.2m) 236881 ELIZABETH ST (137.2m)	FROM: Crn Of Englands Rd TO: House No 51 Eastern Sid FROM: House No 26 TO: House No 5 Lophostemon Dr FROM: Crn Of House No 2 Ellis Crs TO: House No 15 FROM: Crn Of Lophostemon Sr TO: House No 14 FROM: Crn Of Lophostemon Sr TO: House No 14 FROM: Crn Of Lophostemon Sr TO: House No 14 FROM: Crn Of Halls Rd TO: House No 168 (Big Windmill) FROM: Crn Of Halls Rd TO: House No 168 (Big Windmill) FROM: Crn Of Halls Rd TO: House No 168 (Big Windmill) FROM: House No 44 Bellingen Rd TO: Combine St FROM: Combine St TO: Toormina Place FROM: Combine St TO: Toormina Place	ENORTH BOAMBEE VAL NORTH BOAMBEE VAL COFFS HARBOUR COFFS HARBOUR COFFS HARBOUR	m2 m2 m2 m2 m2 m2 m2 m2 m2 m2 m2 m2 m2	900 300 450 600 300 450 3,000 600 300 900 600 1,350	150,000	year 6
236636 ISLES DR (124.6m) 237205 HALLS RD (130.4m) 237203 LOPHOSTEMON DR (96m) 237204 ELLIS CRES (150m) 237204 ELLIS CRES (150m) 237204 ELLIS CRES (150m) 236781 PACIFIC HWY (150.1m) 236781 PACIFIC HWY (150.1m) 237363 BELLINGEN RD (314.4m) 236881 ELIZABETH ST (137.2m) 236881 ELIZABETH ST (137.2m) 236881 ELIZABETH ST (137.2m) 236881 ELIZABETH ST (137.2m)	FROM: Crn Of Englands Rd TO: House No 51 Eastern Sid FROM: House No 26 TO: House No 5 Lophostemon Dr FROM: Crn Of House No 2 Ellis Crs TO: House No 15 FROM: Crn Of Lophostemon Sr TO: House No 14 FROM: Crn Of Lophostemon Sr TO: House No 14 FROM: Crn Of Lophostemon Sr TO: House No 14 FROM: Crn Of Halls Rd TO: House No 168 (Big Windmill) FROM: Crn Of Halls Rd TO: House No 168 (Big Windmill) FROM: Crn Of Halls Rd TO: House No 168 (Big Windmill) FROM: House No 44 Bellingen Rd TO: Combine St FROM: Combine St TO: Toormina Place FROM: Combine St TO: Toormina Place FROM: Combine St TO: Toormina Place	ENORTH BOAMBEE VAL NORTH BOAMBEE VAL COFFS HARBOUR COFFS HARBOUR COFFS HARBOUR COFFS HARBOUR COFFS HARBOUR	m2 m2 m2 m2 m2 m2 m2 m2 m2 m2 m2 m2 m2 m	900 300 450 600 300 450 3,000 600 300 900 600 1,350 750	150,000	year 6
236636 ISLES DR (124.6m) 237205 HALLS RD (130.4m) 237203 LOPHOSTEMON DR (96m) 237204 ELLIS CRES (150m) 237204 ELLIS CRES (150m) 237204 ELLIS CRES (150m) 236781 PACIFIC HWY (150.1m) 236781 PACIFIC HWY (150.1m) 237363 BELLINGEN RD (314.4m) 236881 ELIZABETH ST (137.2m)	FROM: Crn Of Englands Rd TO: House No 51 Eastern Sid FROM: House No 26 TO: House No 5 Lophostemon Dr FROM: Crn Of House No 2 Ellis Crs TO: House No 15 FROM: Crn Of Lophostemon Sr TO: House No 14 FROM: Crn Of Lophostemon Sr TO: House No 14 FROM: Crn Of Lophostemon Sr TO: House No 14 FROM: Crn Of Lophostemon Sr TO: House No 14 FROM: Crn Of Halls Rd TO: House No 168 (Big Windmill) FROM: Crn Of Halls Rd TO: House No 168 (Big Windmill) FROM: House No 44 Bellingen Rd TO: Combine St FROM: Combine St TO: Toormina Place	ENORTH BOAMBEE VAL NORTH BOAMBEE VAL COFFS HARBOUR COFFS HARBOUR COFFS HARBOUR COFFS HARBOUR COFFS HARBOUR COFFS HARBOUR	m2 m2 m2 m2 m2 m2 m2 m2 m2 m2 m2 m2 m2 m	900 300 450 600 300 450 3,000 600 300 900 600 1,350 750 300	150,000	year 6
236636 ISLES DR (124.6m) 237205 HALLS RD (130.4m) 237203 LOPHOSTEMON DR (96m) 237204 ELLIS CRES (150m) 237204 ELLIS CRES (150m) 237204 ELLIS CRES (150m) 236781 PACIFIC HWY (150.1m) 236781 PACIFIC HWY (150.1m) 237363 BELLINGEN RD (314.4m) 236881 ELIZABETH ST (137.2m) 236881 ELIZABETH ST (137.2m) 236881 ELIZABETH ST (137.2m) 236881 ELIZABETH ST (137.2m)	FROM: Crn Of Englands Rd TO: House No 51 Eastern Sid FROM: House No 26 TO: House No 5 Lophostemon Dr FROM: Crn Of House No 2 Ellis Crs TO: House No 15 FROM: Crn Of Lophostemon Sr TO: House No 14 FROM: Crn Of Lophostemon Sr TO: House No 14 FROM: Crn Of Lophostemon Sr TO: House No 14 FROM: Crn Of Halls Rd TO: House No 168 (Big Windmill) FROM: Crn Of Halls Rd TO: House No 168 (Big Windmill) FROM: Crn Of Halls Rd TO: House No 168 (Big Windmill) FROM: House No 44 Bellingen Rd TO: Combine St FROM: Combine St TO: Toormina Place FROM: Combine St TO: Toormina Place FROM: Combine St TO: Toormina Place	ENORTH BOAMBEE VAL NORTH BOAMBEE VAL COFFS HARBOUR COFFS HARBOUR COFFS HARBOUR COFFS HARBOUR COFFS HARBOUR	m2 m2 m2 m2 m2 m2 m2 m2 m2 m2 m2 m2 m2 m	900 300 450 600 300 450 3,000 600 300 900 600 1,350 750	150,000	year 6
236636 ISLES DR (124.6m) 237205 HALLS RD (130.4m) 237203 LOPHOSTEMON DR (96m) 237204 ELLIS CRES (150m) 237204 ELLIS CRES (150m) 237204 ELLIS CRES (150m) 236781 PACIFIC HWY (150.1m) 236781 PACIFIC HWY (150.1m) 237363 BELLINGEN RD (314.4m) 236881 ELIZABETH ST (137.2m)	FROM: Crn Of Englands Rd TO: House No 51 Eastern Sid FROM: House No 26 TO: House No 5 Lophostemon Dr FROM: Crn Of House No 2 Ellis Crs TO: House No 15 FROM: Crn Of Lophostemon Sr TO: House No 14 FROM: Crn Of Lophostemon Sr TO: House No 14 FROM: Crn Of Lophostemon Sr TO: House No 14 FROM: Crn Of Lophostemon Sr TO: House No 14 FROM: Crn Of Halls Rd TO: House No 168 (Big Windmill) FROM: Crn Of Halls Rd TO: House No 168 (Big Windmill) FROM: House No 44 Bellingen Rd TO: Combine St FROM: Combine St TO: Toormina Place	ENORTH BOAMBEE VAL NORTH BOAMBEE VAL COFFS HARBOUR COFFS HARBOUR COFFS HARBOUR COFFS HARBOUR COFFS HARBOUR COFFS HARBOUR	m2 m2 m2 m2 m2 m2 m2 m2 m2 m2 m2 m2 m2 m	900 300 450 600 300 450 3,000 600 300 900 600 1,350 750 300	150,000	year 6
236636 ISLES DR (124.6m) 237205 HALLS RD (130.4m) 237203 LOPHOSTEMON DR (96m) 237204 ELLIS CRES (150m) 237204 ELLIS CRES (150m) 237204 ELLIS CRES (150m) 236781 PACIFIC HWY (150.1m) 236781 PACIFIC HWY (150.1m) 237363 BELLINGEN RD (314.4m) 236881 ELIZABETH ST (137.2m)	FROM: Crn Of Englands Rd TO: House No 51 Eastern Sid FROM: House No 26 TO: House No 5 Lophostemon Dr FROM: Crn Of House No 2 Ellis Crs TO: House No 15 FROM: Crn Of Lophostemon Sr TO: House No 14 FROM: Crn Of Lophostemon Sr TO: House No 14 FROM: Crn Of Lophostemon Sr TO: House No 14 FROM: Crn Of Lophostemon Sr TO: House No 14 FROM: Crn Of Halls Rd TO: House No 168 (Big Windmill) FROM: Crn Of Halls Rd TO: House No 168 (Big Windmill) FROM: House No 44 Bellingen Rd TO: Combine St FROM: Combine St TO: Toormina Place	ENORTH BOAMBEE VAL NORTH BOAMBEE VAL COFFS HARBOUR COFFS HARBOUR COFFS HARBOUR COFFS HARBOUR COFFS HARBOUR COFFS HARBOUR COFFS HARBOUR	m2 m2 m2 m2 m2 m2 m2 m2 m2 m2 m2 m2 m2 m	900 300 450 600 300 450 3,000 600 300 900 600 1,350 750 300 150	150,000	year 6
236636 ISLES DR (124.6m) 237205 HALLS RD (130.4m) 237203 LOPHOSTEMON DR (96m) 237204 ELLIS CRES (150m) 237204 ELLIS CRES (150m) 237204 ELLIS CRES (150m) 236781 PACIFIC HWY (150.1m) 236781 PACIFIC HWY (150.1m) 237363 BELLINGEN RD (314.4m) 236881 ELIZABETH ST (137.2m) 236925 AZALEA AVE (255m)	FROM: Crn Of Englands Rd TO: House No 51 Eastern Sid FROM: House No 26 TO: House No 5 Lophostemon Dr FROM: Crn Of House No 2 Ellis Crs TO: House No 15 FROM: Crn Of Lophostemon Sr TO: House No 14 FROM: Crn Of Lophostemon Sr TO: House No 14 FROM: Crn Of Lophostemon Sr TO: House No 14 FROM: Crn Of Lophostemon Sr TO: House No 14 FROM: Crn Of Halls Rd TO: House No 168 (Big Windmill) FROM: Crn Of Halls Rd TO: House No 168 (Big Windmill) FROM: House No 44 Bellingen Rd TO: Combine St FROM: Combine St TO: Toormina Place FROM: West High St TO: To Mclean St Eastside FROM: West High St TO: To Mclean St Eastside	ENORTH BOAMBEE VAL NORTH BOAMBEE VAL COFFS HARBOUR COFFS HARBOUR COFFS HARBOUR COFFS HARBOUR COFFS HARBOUR COFFS HARBOUR COFFS HARBOUR COFFS HARBOUR COFFS HARBOUR COFFS HARBOUR	m2 m2 m2 m2 m2 m2 m2 m2 m2 m2 m2 m2 m2 m	900 300 450 600 300 450 3,000 600 300 900 600 1,350 750 300 150 300 900	150,000	year 6
236636 ISLES DR (124.6m) 237205 HALLS RD (130.4m) 237203 LOPHOSTEMON DR (96m) 237204 ELLIS CRES (150m) 237204 ELLIS CRES (150m) 237204 ELLIS CRES (150m) 236781 PACIFIC HWY (150.1m) 236781 PACIFIC HWY (150.1m) 237363 BELLINGEN RD (314.4m) 236881 ELIZABETH ST (137.2m) 236981 ELIZABETH ST (137.2m) 236985 AZALEA AVE (255m) 236925 AZALEA AVE (255m)	FROM: Crn Of Englands Rd TO: House No 51 Eastern Sid FROM: House No 26 TO: House No 5 Lophostemon Dr FROM: Crn Of House No 2 Ellis Crs TO: House No 15 FROM: Crn Of Lophostemon Sr TO: House No 14 FROM: Crn Of Lophostemon Sr TO: House No 14 FROM: Crn Of Lophostemon Sr TO: House No 14 FROM: Crn Of Lophostemon Sr TO: House No 14 FROM: Crn Of Halls Rd TO: House No 168 (Big Windmill) FROM: Crn Of Halls Rd TO: House No 168 (Big Windmill) FROM: Crn Of Halls Rd TO: House No 168 (Big Windmill) FROM: House No 44 Bellingen Rd TO: Combine St FROM: Combine St TO: Toormina Place FROM: West High St TO: To Mclean St Eastside FROM: West High St TO: To Mclean St Eastside FROM: West High St TO: To Mclean St Eastside	ENORTH BOAMBEE VAL NORTH BOAMBEE VAL COFFS HARBOUR COFFS HARBOUR	m2 m2 m2 m2 m2 m2 m2 m2 m2 m2 m2 m2 m2 m	900 300 450 600 300 450 3,000 600 300 900 600 1,350 750 300 150 300 900 1,200	150,000	year 6
236636 ISLES DR (124.6m) 237205 HALLS RD (130.4m) 237203 LOPHOSTEMON DR (96m) 237204 ELLIS CRES (150m) 237204 ELLIS CRES (150m) 237204 ELLIS CRES (150m) 236781 PACIFIC HWY (150.1m) 236781 PACIFIC HWY (150.1m) 237363 BELLINGEN RD (314.4m) 236881 ELIZABETH ST (137.2m) 236981 ELIZABETH ST (137.2m) 236985 AZALEA AVE (255m) 236925 AZALEA AVE (255m) 236925 AZALEA AVE (255m) 236925 AZALEA AVE (255m)	FROM: Crn Of Englands Rd TO: House No 51 Eastern Sid FROM: House No 26 TO: House No 5 Lophostemon Dr FROM: Crn Of House No 2 Ellis Crs TO: House No 15 FROM: Crn Of Lophostemon Sr TO: House No 14 FROM: Crn Of Lophostemon Sr TO: House No 14 FROM: Crn Of Lophostemon Sr TO: House No 14 FROM: Crn Of Lophostemon Sr TO: House No 14 FROM: Crn Of Halls Rd TO: House No 168 (Big Windmill) FROM: Crn Of Halls Rd TO: House No 168 (Big Windmill) FROM: Crn Of Halls Rd TO: House No 168 (Big Windmill) FROM: House No 44 Bellingen Rd TO: Combine St FROM: Combine St TO: Toormina Place FROM: West High St TO: To Mclean St Eastside FROM: West High St TO: To Mclean St Eastside FROM: West High St TO: To Mclean St Eastside FROM: West High St TO: To Mclean St Eastside FROM: West High St TO: To Mclean St Eastside	ENORTH BOAMBEE VAL NORTH BOAMBEE VAL COFFS HARBOUR COFFS HARBOUR	m2 m2 m2 m2 m2 m2 m2 m2 m2 m2 m2 m2 m2 m	900 300 450 600 300 450 3,000 600 300 900 600 1,350 750 300 150 300 900 1,200 600	150,000	year 6
236636 ISLES DR (124.6m) 237205 HALLS RD (130.4m) 237203 LOPHOSTEMON DR (96m) 237204 ELLIS CRES (150m) 237204 ELLIS CRES (150m) 237204 ELLIS CRES (150m) 236781 PACIFIC HWY (150.1m) 236781 PACIFIC HWY (150.1m) 237363 BELLINGEN RD (314.4m) 236881 ELIZABETH ST (137.2m) 236981 ELIZABETH ST (137.2m) 236985 AZALEA AVE (255m) 236925 AZALEA AVE (255m) 236926 COMBINE ST (158.1m)	FROM: Crn Of Englands Rd TO: House No 51 Eastern Sid FROM: House No 26 TO: House No 5 Lophostemon Dr FROM: Crn Of House No 2 Ellis Crs TO: House No 15 FROM: Crn Of Lophostemon Sr TO: House No 14 FROM: Crn Of Lophostemon Sr TO: House No 14 FROM: Crn Of Lophostemon Sr TO: House No 14 FROM: Crn Of Lophostemon Sr TO: House No 14 FROM: Crn Of Halls Rd TO: House No 168 (Big Windmill) FROM: Crn Of Halls Rd TO: House No 168 (Big Windmill) FROM: Crn Of Halls Rd TO: House No 168 (Big Windmill) FROM: House No 44 Bellingen Rd TO: Combine St FROM: Combine St TO: Toormina Place FROM: West High St TO: To Mclean St Eastside FROM: West High St TO: To Mclean St Eastside FROM: West High St TO: To Mclean St Eastside FROM: West High St TO: To Mclean St Eastside FROM: West High St TO: To Mclean St Eastside FROM: West High St TO: To Mclean St Eastside FROM: West High St TO: To Mclean St Eastside FROM: West High St TO: To Mclean St Eastside FROM: West High St TO: TO Mclean St Eastside FROM: West High St TO: TO Mclean St Eastside FROM: SAME TO: NUMBER	ENORTH BOAMBEE VAL NORTH BOAMBEE VAL COFFS HARBOUR	m2 m	900 300 450 600 300 450 3,000 600 300 900 600 1,350 750 300 900 1,200 600 150	150,000	year 6
236636 ISLES DR (124.6m) 237205 HALLS RD (130.4m) 237203 LOPHOSTEMON DR (96m) 237204 ELLIS CRES (150m) 237204 ELLIS CRES (150m) 237204 ELLIS CRES (150m) 236781 PACIFIC HWY (150.1m) 236781 PACIFIC HWY (150.1m) 237363 BELLINGEN RD (314.4m) 236881 ELIZABETH ST (137.2m) 236981 ELIZABETH ST (137.2m) 236985 AZALEA AVE (255m) 236925 AZALEA AVE (255m) 236925 AZALEA AVE (255m) 236925 AZALEA AVE (255m)	FROM: Crn Of Englands Rd TO: House No 51 Eastern Sid FROM: House No 26 TO: House No 5 Lophostemon Dr FROM: Crn Of House No 2 Ellis Crs TO: House No 15 FROM: Crn Of Lophostemon Sr TO: House No 14 FROM: Crn Of Lophostemon Sr TO: House No 14 FROM: Crn Of Lophostemon Sr TO: House No 14 FROM: Crn Of Lophostemon Sr TO: House No 14 FROM: Crn Of Halls Rd TO: House No 168 (Big Windmill) FROM: Crn Of Halls Rd TO: House No 168 (Big Windmill) FROM: Crn Of Halls Rd TO: House No 168 (Big Windmill) FROM: House No 44 Bellingen Rd TO: Combine St FROM: Combine St TO: Toormina Place FROM: West High St TO: To Mclean St Eastside FROM: West High St TO: To Mclean St Eastside FROM: West High St TO: To Mclean St Eastside FROM: West High St TO: To Mclean St Eastside FROM: West High St TO: To Mclean St Eastside	ENORTH BOAMBEE VAL NORTH BOAMBEE VAL COFFS HARBOUR COFFS HARBOUR	m2 m2 m2 m2 m2 m2 m2 m2 m2 m2 m2 m2 m2 m	900 300 450 600 300 450 3,000 600 300 900 600 1,350 750 300 150 300 900 1,200 600	150,000	year 6
236636 ISLES DR (124.6m) 237205 HALLS RD (130.4m) 237203 LOPHOSTEMON DR (96m) 237204 ELLIS CRES (150m) 237204 ELLIS CRES (150m) 237204 ELLIS CRES (150m) 236781 PACIFIC HWY (150.1m) 236781 PACIFIC HWY (150.1m) 237363 BELLINGEN RD (314.4m) 236881 ELIZABETH ST (137.2m) 236981 ELIZABETH ST (137.2m) 236985 AZALEA AVE (255m) 236925 AZALEA AVE (255m) 236926 COMBINE ST (158.1m)	FROM: Crn Of Englands Rd TO: House No 51 Eastern Sid FROM: House No 26 TO: House No 5 Lophostemon Dr FROM: Crn Of House No 2 Ellis Crs TO: House No 15 FROM: Crn Of Lophostemon Sr TO: House No 14 FROM: Crn Of Lophostemon Sr TO: House No 14 FROM: Crn Of Lophostemon Sr TO: House No 14 FROM: Crn Of Lophostemon Sr TO: House No 14 FROM: Crn Of Halls Rd TO: House No 168 (Big Windmill) FROM: Crn Of Halls Rd TO: House No 168 (Big Windmill) FROM: Crn Of Halls Rd TO: House No 168 (Big Windmill) FROM: House No 44 Bellingen Rd TO: Combine St FROM: Combine St TO: Toormina Place FROM: West High St TO: To Mclean St Eastside FROM: West High St TO: To Mclean St Eastside FROM: West High St TO: To Mclean St Eastside FROM: West High St TO: To Mclean St Eastside FROM: West High St TO: To Mclean St Eastside FROM: West High St TO: To Mclean St Eastside FROM: West High St TO: To Mclean St Eastside FROM: West High St TO: To Mclean St Eastside FROM: West High St TO: TO Mclean St Eastside FROM: West High St TO: TO Mclean St Eastside FROM: SAME TO: NUMBER	ENORTH BOAMBEE VAL NORTH BOAMBEE VAL COFFS HARBOUR	m2 m	900 300 450 600 300 450 3,000 600 300 900 600 1,350 750 300 900 1,200 600 150	150,000	year 6
236636 ISLES DR (124.6m) 237205 HALLS RD (130.4m) 237203 LOPHOSTEMON DR (96m) 237204 ELLIS CRES (150m) 237204 ELLIS CRES (150m) 237204 ELLIS CRES (150m) 236781 PACIFIC HWY (150.1m) 236781 PACIFIC HWY (150.1m) 237363 BELLINGEN RD (314.4m) 236881 ELIZABETH ST (137.2m) 236981 ELIZABETH ST (137.2m) 236925 AZALEA AVE (255m) 236925 AZALEA AVE (255m) 236925 AZALEA AVE (255m) 236925 AZALEA AVE (255m) 236926 AZALEA AVE (255m) 236927 COMBINE ST (158.1m) 236599 CEANOTHUS CL (257.8m)	FROM: Crn Of Englands Rd TO: House No 51 Eastern Sid FROM: House No 26 TO: House No 5 Lophostemon Dr FROM: Crn Of House No 2 Ellis Crs TO: House No 15 FROM: Crn Of Lophostemon Sr TO: House No 14 FROM: Crn Of Lophostemon Sr TO: House No 14 FROM: Crn Of Lophostemon Sr TO: House No 14 FROM: Crn Of Lophostemon Sr TO: House No 14 FROM: Crn Of Halls Rd TO: House No 168 (Big Windmill) FROM: Crn Of Halls Rd TO: House No 168 (Big Windmill) FROM: Crn Of Halls Rd TO: House No 168 (Big Windmill) FROM: Combine St TO: Toormina Place FROM: West High St TO: To Mclean St Eastside FROM: West High St TO: To Mclean St Eastside FROM: West High St TO: To Mclean St Eastside FROM: West High St TO: To Mclean St Eastside FROM: West High St TO: To Mclean St Eastside FROM: West High St TO: To Mclean St Eastside FROM: West High St TO: To Mclean St Eastside FROM: SAME TO: NUMBER FROM: House No 1 TO: House No 24	ENORTH BOAMBEE VAL NORTH BOAMBEE VAL COFFS HARBOUR	m2 m	900 300 450 600 300 450 3,000 600 300 900 600 1,350 750 300 900 1,200 600 150 300	150,000	year 6
236636 ISLES DR (124.6m) 237205 HALLS RD (130.4m) 237203 LOPHOSTEMON DR (96m) 237204 ELLIS CRES (150m) 237204 ELLIS CRES (150m) 237204 ELLIS CRES (150m) 236781 PACIFIC HWY (150.1m) 236781 PACIFIC HWY (150.1m) 236781 PACIFIC HWY (150.1m) 237363 BELLINGEN RD (314.4m) 236881 ELIZABETH ST (137.2m) 236981 ELIZABETH ST (137.2m) 236985 AZALEA AVE (255m) 236925 CEANOTHUS CL (257.8m) 236599 CEANOTHUS CL (257.8m)	FROM: Crn Of Englands Rd TO: House No 51 Eastern Sid FROM: House No 26 TO: House No 5 Lophostemon Dr FROM: Crn Of House No 2 Ellis Crs TO: House No 15 FROM: Crn Of Lophostemon Sr TO: House No 14 FROM: Crn Of Lophostemon Sr TO: House No 14 FROM: Crn Of Lophostemon Sr TO: House No 14 FROM: Crn Of Lophostemon Sr TO: House No 14 FROM: Crn Of Halls Rd TO: House No 168 (Big Windmill) FROM: Crn Of Halls Rd TO: House No 168 (Big Windmill) FROM: Crn Of Halls Rd TO: House No 168 (Big Windmill) FROM: Combine St TO: Toormina Place FROM: West High St TO: To Mclean St Eastside FROM: West High St TO: To Mclean St Eastside FROM: West High St TO: To Mclean St Eastside FROM: West High St TO: To Mclean St Eastside FROM: West High St TO: To Mclean St Eastside FROM: West High St TO: To Mclean St Eastside FROM: West High St TO: To Mclean St Eastside FROM: SAME TO: NUMBER FROM: House No 1 TO: House No 24 FROM: House No 1 TO: House No 24	ENORTH BOAMBEE VAL NORTH BOAMBEE VAL COFFS HARBOUR	m2 m	900 300 450 600 300 450 3,000 600 300 900 600 1,350 750 300 900 1,200 600 150 300 1,200	150,000	year 6
236636 ISLES DR (124.6m) 237205 HALLS RD (130.4m) 237203 LOPHOSTEMON DR (96m) 237204 ELLIS CRES (150m) 237204 ELLIS CRES (150m) 237204 ELLIS CRES (150m) 236781 PACIFIC HWY (150.1m) 236781 PACIFIC HWY (150.1m) 237363 BELLINGEN RD (314.4m) 236881 ELIZABETH ST (137.2m) 236981 ELIZABETH ST (137.2m) 236981 ELIZABETH ST (137.2m) 236925 AZALEA AVE (255m) 236925 COMBINE ST (158.1m) 236599 CEANOTHUS CL (257.8m) 236599 CEANOTHUS CL (257.8m) 236254 MCENTYRE ST (263.8m)	FROM: Crn Of Englands Rd TO: House No 51 Eastern Sid FROM: House No 26 TO: House No 5 Lophostemon Dr FROM: Crn Of House No 2 Ellis Crs TO: House No 15 FROM: Crn Of Lophostemon Sr TO: House No 14 FROM: Crn Of Lophostemon Sr TO: House No 14 FROM: Crn Of Lophostemon Sr TO: House No 14 FROM: Crn Of Lophostemon Sr TO: House No 14 FROM: Crn Of Halls Rd TO: House No 168 (Big Windmill) FROM: Crn Of Halls Rd TO: House No 168 (Big Windmill) FROM: Crn Of Halls Rd TO: House No 168 (Big Windmill) FROM: Combine St TO: Toormina Place FROM: West High St TO: To Mclean St Eastside FROM: West High St TO: To Mclean St Eastside FROM: West High St TO: To Mclean St Eastside FROM: West High St TO: To Mclean St Eastside FROM: West High St TO: To Mclean St Eastside FROM: West High St TO: To Mclean St Eastside FROM: West High St TO: To Mclean St Eastside FROM: West High St TO: To Mclean St Eastside FROM: West High St TO: To Mclean St Eastside FROM: West High St TO: To Mclean St Eastside FROM: West High St TO: House No 24 FROM: House No 1 TO: House No 24 FROM: No 1Ceanothus Cl TO: Callistemon Pl FROM: Crn Of Roselands Dr TO: House No 30	ENORTH BOAMBEE VAL NORTH BOAMBEE VAL COFFS HARBOUR	m2 m	900 300 450 600 300 450 3,000 600 300 900 600 1,350 750 300 150 300 1,200 600 150 300	150,000	year 6
236636 ISLES DR (124.6m) 237205 HALLS RD (130.4m) 237203 LOPHOSTEMON DR (96m) 237204 ELLIS CRES (150m) 237204 ELLIS CRES (150m) 237204 ELLIS CRES (150m) 236781 PACIFIC HWY (150.1m) 236781 PACIFIC HWY (150.1m) 237363 BELLINGEN RD (314.4m) 236881 ELIZABETH ST (137.2m) 236981 ELIZABETH ST (137.2m) 236925 AZALEA AVE (255m) 236926 CEANOTHUS CL (257.8m) 236599 CEANOTHUS CL (257.8m) 236591 CALLISTEMON PL (11.2m) 237254 MCENTYRE ST (263.8m)	FROM: Crn Of Englands Rd TO: House No 51 Eastern Sid FROM: House No 26 TO: House No 5 Lophostemon Dr FROM: Crn Of House No 2 Ellis Crs TO: House No 15 FROM: Crn Of Lophostemon Sr TO: House No 14 FROM: Crn Of Lophostemon Sr TO: House No 14 FROM: Crn Of Lophostemon Sr TO: House No 14 FROM: Crn Of Lophostemon Sr TO: House No 14 FROM: Crn Of Halls Rd TO: House No 168 (Big Windmill) FROM: Crn Of Halls Rd TO: House No 168 (Big Windmill) FROM: Crn Of Halls Rd TO: House No 168 (Big Windmill) FROM: Combine St TO: Toormina Place FROM: West High St TO: To Mclean St Eastside FROM: West High St TO: To Mclean St Eastside FROM: West High St TO: To Mclean St Eastside FROM: West High St TO: To Mclean St Eastside FROM: West High St TO: To Mclean St Eastside FROM: West High St TO: To Mclean St Eastside FROM: West High St TO: To Mclean St Eastside FROM: West High St TO: To Mclean St Eastside FROM: West High St TO: To Mclean St Eastside FROM: West High St TO: To Mclean St Eastside FROM: West High St TO: To Mclean St Eastside FROM: West High St TO: To Mclean St Eastside FROM: West High St TO: To Mclean St Eastside FROM: West High St TO: To Mclean St Eastside FROM: West High St TO: House No 24 FROM: House No 1 TO: House No 24 FROM: No 1Ceanothus CI TO: Callistemon Pl FROM: Crn Of Roselands Dr TO: House No 30 FROM: Crn Of Roselands Dr TO: House No 30	ENORTH BOAMBEE VAL NORTH BOAMBEE VAL COFFS HARBOUR	m2 m	900 300 450 600 300 450 3,000 600 300 900 600 1,350 300 900 1,200 600 150 300 1,200 600 150 750	150,000	year 6
236636 ISLES DR (124.6m) 237205 HALLS RD (130.4m) 237203 LOPHOSTEMON DR (96m) 237204 ELLIS CRES (150m) 237204 ELLIS CRES (150m) 237204 ELLIS CRES (150m) 236781 PACIFIC HWY (150.1m) 236781 PACIFIC HWY (150.1m) 236383 ELLINGEN RD (314.4m) 236881 ELIZABETH ST (137.2m) 236981 ELIZABETH ST (137.2m) 236981 ELIZABETH ST (137.2m) 236925 AZALEA AVE (255m) 236926 CEANOTHUS CL (257.8m) 236599 CEANOTHUS CL (257.8m) 236599 CEANOTHUS CL (257.8m) 23601 CALLISTEMON PL (11.2m) 237254 MCENTYRE ST (263.8m) 237254 MCENTYRE ST (263.8m)	FROM: Crn Of Englands Rd TO: House No 51 Eastern Sid FROM: House No 26 TO: House No 5 Lophostemon Dr FROM: Crn Of House No 2 Ellis Crs TO: House No 15 FROM: Crn Of Lophostemon Sr TO: House No 14 FROM: Crn Of Lophostemon Sr TO: House No 14 FROM: Crn Of Lophostemon Sr TO: House No 14 FROM: Crn Of Lophostemon Sr TO: House No 14 FROM: Crn Of Halls Rd TO: House No 168 (Big Windmill) FROM: Crn Of Halls Rd TO: House No 168 (Big Windmill) FROM: Crn Of Halls Rd TO: House No 168 (Big Windmill) FROM: Combine St TO: Toormina Place FROM: West High St TO: To Mclean St Eastside FROM: West High St TO: To Mclean St Eastside FROM: West High St TO: To Mclean St Eastside FROM: West High St TO: To Mclean St Eastside FROM: West High St TO: To Mclean St Eastside FROM: West High St TO: To Mclean St Eastside FROM: West High St TO: To Mclean St Eastside FROM: West High St TO: To Mclean St Eastside FROM: West High St TO: To Mclean St Eastside FROM: West High St TO: To Mclean St Eastside FROM: West High St TO: To Mclean St Eastside FROM: West High St TO: To Mclean St Eastside FROM: West High St TO: To Mclean St Eastside FROM: West High St TO: To Mclean St Eastside FROM: Crn Of Roselands Dr TO: House No 30 FROM: Crn Of Roselands Dr TO: House No 30 FROM: Crn Of Roselands Dr TO: House No 30	ENORTH BOAMBEE VAL NORTH BOAMBEE VAL COFFS HARBOUR	m2 m	900 300 450 600 300 450 3,000 600 300 900 600 1,350 750 300 150 300 1,200 600 1,50 750 150 750	150,000	year 6
236636 ISLES DR (124.6m) 237205 HALLS RD (130.4m) 237203 LOPHOSTEMON DR (96m) 237204 ELLIS CRES (150m) 237204 ELLIS CRES (150m) 237204 ELLIS CRES (150m) 237204 ELLIS CRES (150m) 236781 PACIFIC HWY (150.1m) 236781 PACIFIC HWY (150.1m) 237363 BELLINGEN RD (314.4m) 236881 ELIZABETH ST (137.2m) 236981 ELIZABETH ST (137.2m) 236981 ELIZABETH ST (137.2m) 236925 AZALEA AVE (255m) 236599 CEANOTHUS CL (257.8m) 236599 CEANOTHUS CL (257.8m) 236591 CALLISTEMON PL (11.2m) 237254 MCENTYRE ST (263.8m) 237254 MCENTYRE ST (263.8m) 237254 MCENTYRE ST (263.8m) 236484 SHEPHARDS LNE (374.9m)	FROM: Crn Of Englands Rd TO: House No 51 Eastern Sid FROM: House No 26 TO: House No 5 Lophostemon Dr FROM: Crn Of House No 2 Ellis Crs TO: House No 15 FROM: Crn Of Lophostemon Sr TO: House No 14 FROM: Crn Of Lophostemon Sr TO: House No 14 FROM: Crn Of Lophostemon Sr TO: House No 14 FROM: Crn Of Lophostemon Sr TO: House No 14 FROM: Crn Of Halls Rd TO: House No 168 (Big Windmill) FROM: Crn Of Halls Rd TO: House No 168 (Big Windmill) FROM: Crn Of Halls Rd TO: House No 168 (Big Windmill) FROM: Combine St TO: Toormina Place FROM: West High St TO: To Mclean St Eastside FROM: West High St TO: To Mclean St Eastside FROM: West High St TO: To Mclean St Eastside FROM: SAME TO: NUMBER FROM: House No 1 TO: House No 24 FROM: House No 1 TO: House No 24 FROM: Crn Of Roselands Dr TO: House No 30 FROM: Crn Of Roselands Dr TO: House No 30 FROM: Crn Of Roselands Dr TO: House No 30 FROM: Crn Of Roselands Dr TO: House No 30 FROM: Crn Of Roselands Dr TO: House No 30 FROM: House No 145 TO: House No 167	ENORTH BOAMBEE VAL NORTH BOAMBEE VAL COFFS HARBOUR	m2 m	900 300 450 600 300 450 3,000 600 300 900 600 1,350 750 300 900 1,200 600 150 300 1,200 600 150 300 150 300 1,200 600 150 300 150 300	150,000	year 6
236636 ISLES DR (124.6m) 237205 HALLS RD (130.4m) 237203 LOPHOSTEMON DR (96m) 237204 ELLIS CRES (150m) 237204 ELLIS CRES (150m) 237204 ELLIS CRES (150m) 236781 PACIFIC HWY (150.1m) 236781 PACIFIC HWY (150.1m) 236383 ELLINGEN RD (314.4m) 236881 ELIZABETH ST (137.2m) 236981 ELIZABETH ST (137.2m) 236981 ELIZABETH ST (137.2m) 236925 AZALEA AVE (255m) 236926 CEANOTHUS CL (257.8m) 236599 CEANOTHUS CL (257.8m) 236599 CEANOTHUS CL (257.8m) 23601 CALLISTEMON PL (11.2m) 237254 MCENTYRE ST (263.8m) 237254 MCENTYRE ST (263.8m)	FROM: Crn Of Englands Rd TO: House No 51 Eastern Sid FROM: House No 26 TO: House No 5 Lophostemon Dr FROM: Crn Of House No 2 Ellis Crs TO: House No 15 FROM: Crn Of Lophostemon Sr TO: House No 14 FROM: Crn Of Lophostemon Sr TO: House No 14 FROM: Crn Of Lophostemon Sr TO: House No 14 FROM: Crn Of Lophostemon Sr TO: House No 14 FROM: Crn Of Halls Rd TO: House No 168 (Big Windmill) FROM: Crn Of Halls Rd TO: House No 168 (Big Windmill) FROM: Crn Of Halls Rd TO: House No 168 (Big Windmill) FROM: Combine St TO: Toormina Place FROM: West High St TO: To Mclean St Eastside FROM: West High St TO: To Mclean St Eastside FROM: West High St TO: To Mclean St Eastside FROM: West High St TO: To Mclean St Eastside FROM: West High St TO: To Mclean St Eastside FROM: West High St TO: To Mclean St Eastside FROM: West High St TO: To Mclean St Eastside FROM: West High St TO: To Mclean St Eastside FROM: West High St TO: To Mclean St Eastside FROM: West High St TO: To Mclean St Eastside FROM: West High St TO: To Mclean St Eastside FROM: West High St TO: To Mclean St Eastside FROM: West High St TO: To Mclean St Eastside FROM: West High St TO: To Mclean St Eastside FROM: Crn Of Roselands Dr TO: House No 30 FROM: Crn Of Roselands Dr TO: House No 30 FROM: Crn Of Roselands Dr TO: House No 30	ENORTH BOAMBEE VAL NORTH BOAMBEE VAL COFFS HARBOUR	m2 m	900 300 450 600 300 450 3,000 600 300 900 600 1,350 750 300 150 300 1,200 600 1,50 750 150 750	150,000	year 6
236636 ISLES DR (124.6m) 237205 HALLS RD (130.4m) 237203 LOPHOSTEMON DR (96m) 237204 ELLIS CRES (150m) 237204 ELLIS CRES (150m) 237204 ELLIS CRES (150m) 237204 ELLIS CRES (150m) 236781 PACIFIC HWY (150.1m) 236781 PACIFIC HWY (150.1m) 237363 BELLINGEN RD (314.4m) 236881 ELIZABETH ST (137.2m) 236981 ELIZABETH ST (137.2m) 236981 ELIZABETH ST (137.2m) 236925 AZALEA AVE (255m) 236599 CEANOTHUS CL (257.8m) 236599 CEANOTHUS CL (257.8m) 236591 CALLISTEMON PL (11.2m) 237254 MCENTYRE ST (263.8m) 237254 MCENTYRE ST (263.8m) 237254 MCENTYRE ST (263.8m) 236484 SHEPHARDS LNE (374.9m)	FROM: Crn Of Englands Rd TO: House No 51 Eastern Sid FROM: House No 26 TO: House No 5 Lophostemon Dr FROM: Crn Of House No 2 Ellis Crs TO: House No 15 FROM: Crn Of Lophostemon Sr TO: House No 14 FROM: Crn Of Lophostemon Sr TO: House No 14 FROM: Crn Of Lophostemon Sr TO: House No 14 FROM: Crn Of Lophostemon Sr TO: House No 14 FROM: Crn Of Halls Rd TO: House No 168 (Big Windmill) FROM: Crn Of Halls Rd TO: House No 168 (Big Windmill) FROM: Crn Of Halls Rd TO: House No 168 (Big Windmill) FROM: Combine St TO: Toormina Place FROM: West High St TO: To Mclean St Eastside FROM: West High St TO: To Mclean St Eastside FROM: West High St TO: To Mclean St Eastside FROM: SAME TO: NUMBER FROM: House No 1 TO: House No 24 FROM: House No 1 TO: House No 24 FROM: Crn Of Roselands Dr TO: House No 30 FROM: Crn Of Roselands Dr TO: House No 30 FROM: Crn Of Roselands Dr TO: House No 30 FROM: Crn Of Roselands Dr TO: House No 30 FROM: Crn Of Roselands Dr TO: House No 30 FROM: House No 145 TO: House No 167	ENORTH BOAMBEE VAL NORTH BOAMBEE VAL COFFS HARBOUR	m2 m	900 300 450 600 300 450 3,000 600 300 900 600 1,350 750 300 900 1,200 600 150 300 1,200 600 150 300 150 300 1,200 600 150 300 150 300	150,000	year 6
236636 ISLES DR (124.6m) 237205 HALLS RD (130.4m) 237203 LOPHOSTEMON DR (96m) 237204 ELLIS CRES (150m) 237204 ELLIS CRES (150m) 237204 ELLIS CRES (150m) 236781 PACIFIC HWY (150.1m) 236781 PACIFIC HWY (150.1m) 236383 ELLINGEN RD (314.4m) 236881 ELIZABETH ST (137.2m) 236925 AZALEA AVE (255m) 236599 CEANOTHUS CL (257.8m) 236599 CEANOTHUS CL (257.8m) 236591 CALLISTEMON PL (11.2m) 237254 MCENTYRE ST (263.8m) 237254 MCENTYRE ST (263.8m) 237254 MCENTYRE ST (263.8m) 236434 HAMPSHIRE CL (67.2m)	FROM: Crn Of Englands Rd TO: House No 51 Eastern Sid FROM: House No 26 TO: House No 5 Lophostemon Dr FROM: Crn Of House No 2 Ellis Crs TO: House No 15 FROM: Crn Of Lophostemon Sr TO: House No 14 FROM: Crn Of Lophostemon Sr TO: House No 14 FROM: Crn Of Lophostemon Sr TO: House No 14 FROM: Crn Of Lophostemon Sr TO: House No 14 FROM: Crn Of Halls Rd TO: House No 168 (Big Windmill) FROM: Crn Of Halls Rd TO: House No 168 (Big Windmill) FROM: Crn Of Halls Rd TO: House No 168 (Big Windmill) FROM: Combine St TO: Toormina Place FROM: West High St TO: To Mclean St Eastside FROM: West High St TO: To Mclean St Eastside FROM: West High St TO: To Mclean St Eastside FROM: SAME TO: NUMBER FROM: House No 1 TO: House No 24 FROM: No 1Ceanothus Cl TO: Callistemon Pl FROM: Crn Of Roselands Dr TO: House No 30 FROM: Crn Of Roselands Dr TO: House No 30 FROM: Crn Of Roselands Dr TO: House No 30 FROM: Crn Of Roselands Dr TO: House No 30 FROM: Crn Of Roselands Dr TO: House No 30 FROM: House No 145 TO: House No 167 FROM: House No 145 TO: House No 167 FROM: House No 170: Crn Of Merino Dr	ENORTH BOAMBEE VAL NORTH BOAMBEE VAL COFFS HARBOUR	m2 m	900 300 450 600 300 450 3,000 600 300 900 600 1,350 750 300 900 1,200 600 150 300 1,200 600 150 300 900 150 300 900	150,000	year 6
236636 ISLES DR (124.6m) 237205 HALLS RD (130.4m) 237203 LOPHOSTEMON DR (96m) 237204 ELLIS CRES (150m) 237204 ELLIS CRES (150m) 237204 ELLIS CRES (150m) 237204 ELLIS CRES (150m) 236781 PACIFIC HWY (150.1m) 236781 PACIFIC HWY (150.1m) 237363 BELLINGEN RD (314.4m) 236881 ELIZABETH ST (137.2m) 236981 ELIZABETH ST (137.2m) 236981 ELIZABETH ST (137.2m) 236981 ELIZABETH ST (137.2m) 236925 AZALEA AVE (255m) 236467 COMBINE ST (158.1m) 236599 CEANOTHUS CL (257.8m) 236599 CEANOTHUS CL (257.8m) 236599 CEANOTHUS CL (257.8m) 237254 MCENTYRE ST (263.8m) 237254 MCENTYRE ST (263.8m) 237254 MCENTYRE ST (263.8m) 237254 MCENTYRE ST (263.8m) 236434 HAMPSHIRE CL (67.2m) 236434 HAMPSHIRE CL (67.2m)	FROM: Crn Of Englands Rd TO: House No 51 Eastern Sid FROM: House No 26 TO: House No 5 Lophostemon Dr FROM: Crn Of House No 2 Ellis Crs TO: House No 15 FROM: Crn Of Lophostemon Sr TO: House No 14 FROM: Crn Of Lophostemon Sr TO: House No 14 FROM: Crn Of Lophostemon Sr TO: House No 14 FROM: Crn Of Lophostemon Sr TO: House No 14 FROM: Crn Of Halls Rd TO: House No 168 (Big Windmill) FROM: Crn Of Halls Rd TO: House No 168 (Big Windmill) FROM: Crn Of Halls Rd TO: House No 168 (Big Windmill) FROM: Crn Of Halls Rd TO: House No 168 (Big Windmill) FROM: Combine St TO: Toormina Place FROM: West High St TO: To Mclean St Eastside FROM: West High St TO: To Mclean St Eastside FROM: West High St TO: To Mclean St Eastside FROM: West High St TO: To Mclean St Eastside FROM: SAME TO: NUMBER FROM: House No 1 TO: House No 24 FROM: House No 1 TO: House No 24 FROM: Crn Of Roselands Dr TO: House No 30 FROM: Crn Of Roselands Dr TO: House No 30 FROM: Crn Of Roselands Dr TO: House No 30 FROM: Crn Of Roselands Dr TO: House No 30 FROM: Crn Of Roselands Dr TO: House No 30 FROM: House No 145 TO: House No 167 FROM: House No 1 TO: Crn Of Merino Dr FROM: House No 1 TO: Crn Of Merino Dr FROM: House No 1 TO: Crn Of Merino Dr FROM: House No 1 TO: Crn Of Merino Dr FROM: House No 1 TO: Crn Of Merino Dr	ENORTH BOAMBEE VAL NORTH BOAMBEE VAL COFFS HARBOUR	m2 m	900 300 450 600 300 450 3,000 600 300 900 600 1,350 750 300 150 300 1,200 600 1,50 750 150 300 900 450 750	150,000	year 6
236636 ISLES DR (124.6m) 237205 HALLS RD (130.4m) 237203 LOPHOSTEMON DR (96m) 237204 ELLIS CRES (150m) 237204 ELLIS CRES (150m) 237204 ELLIS CRES (150m) 237204 ELLIS CRES (150m) 236781 PACIFIC HWY (150.1m) 236781 PACIFIC HWY (150.1m) 237363 BELLINGEN RD (314.4m) 236881 ELIZABETH ST (137.2m) 236925 AZALEA AVE (255m) 236926 CEANOTHUS CL (257.8m) 236599 CEANOTHUS CL (257.8m) 236599 CEANOTHUS CL (257.8m) 237254 McENTYRE ST (263.8m) 237254 MCENTYRE ST (263.8m) 237254 MCENTYRE ST (263.8m) 236434 HAMPSHIRE CL (67.2m) 236434 HAMPSHIRE CL (67.2m) 236434 HAMPSHIRE CL (67.2m) 236434 HAMPSHIRE CL (67.2m)	FROM: Crn Of Englands Rd TO: House No 51 Eastern Sid FROM: House No 26 TO: House No 5 Lophostemon Dr FROM: Crn Of House No 2 Ellis Crs TO: House No 15 FROM: Crn Of Lophostemon Sr TO: House No 14 FROM: Crn Of Lophostemon Sr TO: House No 14 FROM: Crn Of Lophostemon Sr TO: House No 14 FROM: Crn Of Lophostemon Sr TO: House No 14 FROM: Crn Of Halls Rd TO: House No 168 (Big Windmill) FROM: Crn Of Halls Rd TO: House No 168 (Big Windmill) FROM: Crn Of Halls Rd TO: House No 168 (Big Windmill) FROM: Crn Of Halls Rd TO: House No 168 (Big Windmill) FROM: Combine St TO: Toormina Place FROM: West High St TO: To Mclean St Eastside FROM: West High St TO: To Mclean St Eastside FROM: West High St TO: To Mclean St Eastside FROM: West High St TO: To Mclean St Eastside FROM: SAME TO: NUMBER FROM: House No 1 TO: House No 24 FROM: House No 1 TO: House No 24 FROM: No 1Ceanothus CI TO: Callistemon Pl FROM: Crn Of Roselands Dr TO: House No 30 FROM: Crn Of Roselands Dr TO: House No 30 FROM: Crn Of Roselands Dr TO: House No 30 FROM: Crn Of Roselands Dr TO: House No 30 FROM: House No 145 TO: House No 167 FROM: House No 1 TO: Crn Of Merino Dr FROM: House No 1 TO: Crn Of Merino Dr FROM: House No 1 TO: Crn Of Merino Dr FROM: House No 1 TO: Crn Of Merino Dr FROM: House No 3 TO: House No 17	ENORTH BOAMBEE VAL NORTH BOAMBEE VAL OOFFS HARBOUR COFFS HARBOUR	m2 m	900 300 450 600 300 450 3,000 600 300 900 600 1,350 750 300 150 300 1,200 600 1,50 300 1,50 300 1,50 300 450 750 300 900 450 750 300	150,000	year 6
236636 ISLES DR (124.6m) 237205 HALLS RD (130.4m) 237203 LOPHOSTEMON DR (96m) 237204 ELLIS CRES (150m) 237204 ELLIS CRES (150m) 237204 ELLIS CRES (150m) 237204 ELLIS CRES (150m) 236781 PACIFIC HWY (150.1m) 236781 PACIFIC HWY (150.1m) 237363 BELLINGEN RD (314.4m) 236881 ELIZABETH ST (137.2m) 236925 AZALEA AVE (255m) 23699 CEANOTHUS CL (257.8m) 236599 CEANOTHUS CL (257.8m) 236599 CEANOTHUS CL (257.8m) 237254 MCENTYRE ST (263.8m) 237254 MCENTYRE ST (263.8m) 237254 MCENTYRE ST (263.8m) 236434 HAMPSHIRE CL (67.2m) 236434 HAMPSHIRE CL (67.2m) 236436 KEILAWARRA RIDGE (217.7m) 236799 WISTERIA CL (34.9m)	FROM: Crn Of Englands Rd TO: House No 51 Eastern Sid FROM: House No 26 TO: House No 5 Lophostemon Dr FROM: Crn Of House No 2 Ellis Crs TO: House No 15 FROM: Crn Of Lophostemon Sr TO: House No 14 FROM: Crn Of Lophostemon Sr TO: House No 14 FROM: Crn Of Lophostemon Sr TO: House No 14 FROM: Crn Of Lophostemon Sr TO: House No 14 FROM: Crn Of Halls Rd TO: House No 168 (Big Windmill) FROM: Crn Of Halls Rd TO: House No 168 (Big Windmill) FROM: Crn Of Halls Rd TO: House No 168 (Big Windmill) FROM: Crn Of Halls Rd TO: House No 168 (Big Windmill) FROM: Combine St TO: Toormina Place FROM: West High St TO: To Mclean St Eastside FROM: West High St TO: To Mclean St Eastside FROM: West High St TO: To Mclean St Eastside FROM: West High St TO: To Mclean St Eastside FROM: SAME TO: NUMBER FROM: House No 1 TO: House No 24 FROM: House No 1 TO: House No 24 FROM: No 1Ceanothus CI TO: Callistemon Pl FROM: Crn Of Roselands Dr TO: House No 30 FROM: Crn Of Roselands Dr TO: House No 30 FROM: Crn Of Roselands Dr TO: House No 30 FROM: Crn Of Roselands Dr TO: House No 30 FROM: House No 145 TO: House No 167 FROM: House No 1 TO: Crn Of Merino Dr FROM: House No 1 TO: Crn Of Merino Dr FROM: House No 1 TO: Crn Of Merino Dr FROM: House No 3 TO: House No 17 FROM: Next To House No 11 TO: Into The Res	ENORTH BOAMBEE VAL NORTH BOAMBEE VAL COFFS HARBOUR	m2 m	900 300 450 600 300 450 3,000 600 300 900 600 1,350 750 300 150 300 1,200 600 1,500 750 300 900 450 750 300 7,500	150,000	year 6
236636 ISLES DR (124.6m) 237205 HALLS RD (130.4m) 237203 LOPHOSTEMON DR (96m) 237204 ELLIS CRES (150m) 237204 ELLIS CRES (150m) 237204 ELLIS CRES (150m) 237204 ELLIS CRES (150m) 236781 PACIFIC HWY (150.1m) 236781 PACIFIC HWY (150.1m) 237363 BELLINGEN RD (314.4m) 236881 ELIZABETH ST (137.2m) 236925 AZALEA AVE (255m) 236926 PCEANOTHUS CL (257.8m) 236599 CEANOTHUS CL (257.8m) 236599 CEANOTHUS CL (257.8m) 236591 CALLISTEMON PL (11.2m) 237254 MCENTYRE ST (263.8m) 237254 MCENTYRE ST (263.8m) 237254 MCENTYRE ST (263.8m) 236484 SHEPHARDS LNE (374.9m) 236434 HAMPSHIRE CL (67.2m) 236434 HAMPSHIRE CL (67.2m) 237286 KEILAWARRA RIDGE (217.7m) 236799 WISTERIA CL (34.9m)	FROM: Crn Of Englands Rd TO: House No 51 Eastern Sid FROM: House No 26 TO: House No 5 Lophostemon Dr FROM: Crn Of House No 2 Ellis Crs TO: House No 15 FROM: Crn Of Lophostemon Sr TO: House No 14 FROM: Crn Of Lophostemon Sr TO: House No 14 FROM: Crn Of Lophostemon Sr TO: House No 14 FROM: Crn Of Lophostemon Sr TO: House No 14 FROM: Crn Of Halls Rd TO: House No 168 (Big Windmill) FROM: Crn Of Halls Rd TO: House No 168 (Big Windmill) FROM: Crn Of Halls Rd TO: House No 168 (Big Windmill) FROM: Crn Of Halls Rd TO: House No 168 (Big Windmill) FROM: Combine St TO: Toormina Place FROM: West High St TO: To Mclean St Eastside FROM: West High St TO: To Mclean St Eastside FROM: West High St TO: To Mclean St Eastside FROM: SAME TO: NUMBER FROM: House No 1 TO: House No 24 FROM: House No 1 TO: House No 24 FROM: No 1Ceanothus Cl TO: Callistemon Pl FROM: Crn Of Roselands Dr TO: House No 30 FROM: Crn Of Roselands Dr TO: House No 30 FROM: Crn Of Roselands Dr TO: House No 30 FROM: Crn Of Roselands Dr TO: House No 30 FROM: Crn Of Roselands Dr TO: House No 30 FROM: House No 145 TO: House No 167 FROM: House No 1 TO: Crn Of Merino Dr FROM: House No 1 TO: Crn Of Merino Dr FROM: House No 1 TO: Crn Of Merino Dr FROM: House No 1 TO: Crn Of Merino Dr FROM: House No 3 TO: House No 17 FROM: Next To House No 11 TO: Into The Res FROM: Next To House No 11 TO: Into The Res	ENORTH BOAMBEE VAL NORTH BOAMBEE VAL COFFS HARBOUR	m2 m	900 300 450 600 300 450 3,000 600 300 900 600 1,350 750 300 150 300 1,200 600 1,500 300 900 450 750 300 7,500 300	150,000	year 6
236636 ISLES DR (124.6m) 237205 HALLS RD (130.4m) 237203 LOPHOSTEMON DR (96m) 237204 ELLIS CRES (150m) 237204 ELLIS CRES (150m) 237204 ELLIS CRES (150m) 237204 ELLIS CRES (150m) 236781 PACIFIC HWY (150.1m) 236781 PACIFIC HWY (150.1m) 236783 BELLINGEN RD (314.4m) 236881 ELIZABETH ST (137.2m) 236925 AZALEA AVE (255m) 23699 CEANOTHUS CL (257.8m) 236599 CEANOTHUS CL (257.8m) 236599 CEANOTHUS CL (257.8m) 237254 MCENTYRE ST (263.8m) 237254 MCENTYRE ST (263.8m) 237254 MCENTYRE ST (263.8m) 237254 MCENTYRE ST (263.8m) 236484 SHEPHARDS LNE (374.9m) 236434 HAMPSHIRE CL (67.2m) 236434 HAMPSHIRE CL (67.2m) 237286 KEILAWARRA RIDGE (217.7m) 236799 WISTERIA CL (34.9m) 236799 WISTERIA CL (34.9m) 236802 ADELINES WAY (35.8m)	FROM: Crn Of Englands Rd TO: House No 51 Eastern Sid FROM: House No 26 TO: House No 5 Lophostemon Dr FROM: Crn Of House No 2 Ellis Crs TO: House No 15 FROM: Crn Of Lophostemon Sr TO: House No 14 FROM: Crn Of Lophostemon Sr TO: House No 14 FROM: Crn Of Lophostemon Sr TO: House No 14 FROM: Crn Of Lophostemon Sr TO: House No 14 FROM: Crn Of Halls Rd TO: House No 168 (Big Windmill) FROM: Crn Of Halls Rd TO: House No 168 (Big Windmill) FROM: Crn Of Halls Rd TO: House No 168 (Big Windmill) FROM: Crn Of Halls Rd TO: House No 168 (Big Windmill) FROM: Combine St TO: Toormina Place FROM: West High St TO: To Mclean St Eastside FROM: West High St TO: To Mclean St Eastside FROM: West High St TO: To Mclean St Eastside FROM: SAME TO: NUMBER FROM: House No 1 TO: House No 24 FROM: House No 1 TO: House No 24 FROM: No 1Ceanothus CI TO: Callistemon Pl FROM: Crn Of Roselands Dr TO: House No 30 FROM: Crn Of Roselands Dr TO: House No 30 FROM: Crn Of Roselands Dr TO: House No 30 FROM: Crn Of Roselands Dr TO: House No 30 FROM: Crn Of Roselands Dr TO: House No 30 FROM: House No 145 TO: House No 167 FROM: House No 1 TO: Crn Of Merino Dr FROM: House No 1 TO: Crn Of Merino Dr FROM: House No 1 TO: Crn Of Merino Dr FROM: House No 1 TO: Crn Of Merino Dr FROM: House No 3 TO: House No 17 FROM: Next To House No 11 TO: Into The Res FROM: Next To House No 11 TO: Into The Res FROM: Between 66 and 64 TO: Res at rear	ENORTH BOAMBEE VAL NORTH BOAMBEE VAL COFFS HARBOUR	m2 m	900 300 450 600 300 450 3,000 600 300 900 600 1,350 750 300 150 300 1,200 600 1,500 300 900 450 750 300 7,500 300 600	150,000	year 6
236636 ISLES DR (124.6m) 237205 HALLS RD (130.4m) 237203 LOPHOSTEMON DR (96m) 237204 ELLIS CRES (150m) 237204 ELLIS CRES (150m) 237204 ELLIS CRES (150m) 237204 ELLIS CRES (150m) 236781 PACIFIC HWY (150.1m) 236781 PACIFIC HWY (150.1m) 236783 BELLINGEN RD (314.4m) 236881 ELIZABETH ST (137.2m) 236925 AZALEA AVE (255m) 23699 CEANOTHUS CL (257.8m) 236599 CEANOTHUS CL (257.8m) 236599 CEANOTHUS CL (257.8m) 237254 MCENTYRE ST (263.8m) 237254 MCENTYRE ST (263.8m) 237254 MCENTYRE ST (263.8m) 237254 MCENTYRE ST (263.8m) 236484 SHEPHARDS LNE (374.9m) 236434 HAMPSHIRE CL (67.2m) 236434 HAMPSHIRE CL (67.2m) 237286 KEILAWARRA RIDGE (217.7m) 236799 WISTERIA CL (34.9m) 236799 WISTERIA CL (34.9m) 236802 ADELINES WAY (35.8m)	FROM: Crn Of Englands Rd TO: House No 51 Eastern Sid FROM: House No 26 TO: House No 5 Lophostemon Dr FROM: Crn Of House No 2 Ellis Crs TO: House No 15 FROM: Crn Of Lophostemon Sr TO: House No 14 FROM: Crn Of Lophostemon Sr TO: House No 14 FROM: Crn Of Lophostemon Sr TO: House No 14 FROM: Crn Of Lophostemon Sr TO: House No 14 FROM: Crn Of Halls Rd TO: House No 168 (Big Windmill) FROM: Crn Of Halls Rd TO: House No 168 (Big Windmill) FROM: Crn Of Halls Rd TO: House No 168 (Big Windmill) FROM: Crn Of Halls Rd TO: House No 168 (Big Windmill) FROM: Combine St TO: Toormina Place FROM: West High St TO: To Mclean St Eastside FROM: West High St TO: To Mclean St Eastside FROM: West High St TO: To Mclean St Eastside FROM: SAME TO: NUMBER FROM: House No 1 TO: House No 24 FROM: House No 1 TO: House No 24 FROM: No 1Ceanothus Cl TO: Callistemon Pl FROM: Crn Of Roselands Dr TO: House No 30 FROM: Crn Of Roselands Dr TO: House No 30 FROM: Crn Of Roselands Dr TO: House No 30 FROM: Crn Of Roselands Dr TO: House No 30 FROM: Crn Of Roselands Dr TO: House No 30 FROM: House No 145 TO: House No 167 FROM: House No 1 TO: Crn Of Merino Dr FROM: House No 1 TO: Crn Of Merino Dr FROM: House No 1 TO: Crn Of Merino Dr FROM: House No 1 TO: Crn Of Merino Dr FROM: House No 3 TO: House No 17 FROM: Next To House No 11 TO: Into The Res FROM: Next To House No 11 TO: Into The Res	ENORTH BOAMBEE VAL NORTH BOAMBEE VAL COFFS HARBOUR	m2 m	900 300 450 600 300 450 3,000 600 300 900 600 1,350 750 300 150 300 1,200 600 1,500 300 900 450 750 300 7,500 300	150,000	year 6
236636 ISLES DR (124.6m) 237205 HALLS RD (130.4m) 237203 LOPHOSTEMON DR (96m) 237204 ELLIS CRES (150m) 237204 ELLIS CRES (150m) 237204 ELLIS CRES (150m) 237204 ELLIS CRES (150m) 236781 PACIFIC HWY (150.1m) 236781 PACIFIC HWY (150.1m) 236783 BELLINGEN RD (314.4m) 236881 ELIZABETH ST (137.2m) 236925 AZALEA AVE (255m) 23699 CEANOTHUS CL (257.8m) 236599 CEANOTHUS CL (257.8m) 236599 CEANOTHUS CL (257.8m) 237254 MCENTYRE ST (263.8m) 237254 MCENTYRE ST (263.8m) 237254 MCENTYRE ST (263.8m) 237254 MCENTYRE ST (263.8m) 236484 SHEPHARDS LNE (374.9m) 236434 HAMPSHIRE CL (67.2m) 236434 HAMPSHIRE CL (67.2m) 237286 KEILAWARRA RIDGE (217.7m) 236799 WISTERIA CL (34.9m) 236799 WISTERIA CL (34.9m) 236802 ADELINES WAY (35.8m)	FROM: Crn Of Englands Rd TO: House No 51 Eastern Sid FROM: House No 26 TO: House No 5 Lophostemon Dr FROM: Crn Of House No 2 Ellis Crs TO: House No 15 FROM: Crn Of Lophostemon Sr TO: House No 14 FROM: Crn Of Lophostemon Sr TO: House No 14 FROM: Crn Of Lophostemon Sr TO: House No 14 FROM: Crn Of Lophostemon Sr TO: House No 14 FROM: Crn Of Halls Rd TO: House No 168 (Big Windmill) FROM: Crn Of Halls Rd TO: House No 168 (Big Windmill) FROM: Crn Of Halls Rd TO: House No 168 (Big Windmill) FROM: Crn Of Halls Rd TO: House No 168 (Big Windmill) FROM: Combine St TO: Toormina Place FROM: West High St TO: To Mclean St Eastside FROM: West High St TO: To Mclean St Eastside FROM: West High St TO: To Mclean St Eastside FROM: SAME TO: NUMBER FROM: House No 1 TO: House No 24 FROM: House No 1 TO: House No 24 FROM: No 1Ceanothus CI TO: Callistemon Pl FROM: Crn Of Roselands Dr TO: House No 30 FROM: Crn Of Roselands Dr TO: House No 30 FROM: Crn Of Roselands Dr TO: House No 30 FROM: Crn Of Roselands Dr TO: House No 30 FROM: Crn Of Roselands Dr TO: House No 30 FROM: House No 145 TO: House No 167 FROM: House No 1 TO: Crn Of Merino Dr FROM: House No 1 TO: Crn Of Merino Dr FROM: House No 1 TO: Crn Of Merino Dr FROM: House No 1 TO: Crn Of Merino Dr FROM: House No 3 TO: House No 17 FROM: Next To House No 11 TO: Into The Res FROM: Next To House No 11 TO: Into The Res FROM: Between 66 and 64 TO: Res at rear	ENORTH BOAMBEE VAL NORTH BOAMBEE VAL COFFS HARBOUR	m2 m	900 300 450 600 300 450 3,000 600 300 900 600 1,350 750 300 150 300 1,200 600 1,500 300 900 450 750 300 7,500 300 600	150,000	year 6

227144 CDEEN LEA CD (47.1m)		COFFS HARBOUR	m.?	450
237146 GREEN LEA CR (67.1m) 236861 WILLS ST (59.3m)	FROM: Next To House No 18 TO: Into The Res	COFFS HARBOUR	m2 m2	750
236861 WILLS ST (59.3m)	FROM: Next To House No 18 TO: Into The Res	COFFS HARBOUR	m2	300
236868 CORAMBA RD (249.9m)	FROM: Robin St. TO: Hosue No 34	COFFS HARBOUR	m2	750
236867 CORAMBA RD (72.2m)	FROM: House No 34 TO: House No 42	COFFS HARBOUR	m2	150
236869 CORAMBA RD (451.4m)	FROM: Robin St. TO: 30Mtrs Past House No 55	COFFS HARBOUR	m2	450
236869 CORAMBA RD (451.4m)	FROM: Robin St. TO: 30Mtrs Past House No 55	COFFS HARBOUR	m2	150
236869 CORAMBA RD (451.4m)	FROM: Robin St. TO: 30Mtrs Past House No 55	COFFS HARBOUR	m2	150
236564 MASTRACOLAS RD (138.4m)	FROM: Crn Of Hwy SouthernSide TO: To Roundabout So		m2	450
237349 PACIFIC HWY (157.2m)	FROM: Turning Lane Into Homebse TO: Crn Of Mastraco		m2	300
337173 PACIFIC HWY (235.4m)		COFFS HARBOUR	m2	600
337173 PACIFIC HWY (235.4m)		COFFS HARBOUR	m2	1,500
337173 PACIFIC HWY (235.4m)		COFFS HARBOUR	m2	1,500
337173 PACIFIC HWY (235.4m)		COFFS HARBOUR	m2	3,750
337173 PACIFIC HWY (235.4m)		COFFS HARBOUR	m2	900
337173 PACIFIC HWY (235.4m)		COFFS HARBOUR	m2	7,500
236732 TALOUMBI RD (252.2m)	FROM: House No 20 Bray St TO: House No 94 Driveway		m2	300
	FROM: Next To 18 Hughes Close TO: Start Of House No		hours	300
236919 HUGHES CL/GRANT CL (107.5m)) FROM: Next To 18 Hughes Close TO: Start Of House No	3 COFFS HARBOUR	hours	150
237344 BRAY ST (75m)	FROM: Dianne Cl TO: To Michelle Cl	COFFS HARBOUR	m2	300
236792 BRAY ST (61m)	FROM: Frederick St TO: East up Bray 61m	COFFS HARBOUR	m2	1,200
236928 BRAY ST (134m)	FROM: Opp Side Of No 50 TO: Opp Side Of No 40	COFFS HARBOUR	m2	300
236318 BRAY ST (135.3m)	FROM: 15 Mtrs Pass Bridge West TO: Opp Side Of No 4	O COFFS HARBOUR	m2	900
236317 BRAY ST (362.7m)	FROM: Elm St Goes West TO: 15 Mtrs Past Bridge	COFFS HARBOUR	m2	300
236896 BRAY ST (276.3m)	FROM: Norfolk Cr TO: Norfolk Cr	COFFS HARBOUR	m2	900
236896 BRAY ST (276.3m)	FROM: Norfolk Cr TO: Norfolk Cr	COFFS HARBOUR	m2	600
237137 COFFS CK WALKWAY (212.6m)	FROM: Start Level With Duke St In Bush TO: 60Mtrs Sho	r COFFS HARBOUR	m2	3,000
237137 COFFS CK WALKWAY (212.6m)	FROM: Start Level With Duke St In Bush TO: 60Mtrs Sho	r COFFS HARBOUR	m2	3,000
237229 JORDAN ESP (316.1m)	FROM: End Of Loop Near Sun Dial TO: Head North Towa	r COFFS HARBOUR	m2	150
237224 JORDAN ESP (563.1m)	FROM: 20Mtrs South Of Sun Dial TO: Boat Ramp Car Pa	k COFFS HARBOUR	m2	150
237224 JORDAN ESP (563.1m)	FROM: 20Mtrs South Of Sun Dial TO: Boat Ramp Car Pa	k COFFS HARBOUR	m2	150
237230 JORDAN ESP (200.9m)	FROM: From Last Shelter North TO: To Start Of Jetty	COFFS HARBOUR	m2	300
237104 ORLANDO ST (726.5m)	FROM: From Bridge Under Train Track TO: Along Beach	T COFFS HARBOUR	m2	600
237105 ORLANDO ST (55.7m)	FROM: Car Park Train Track Side TO: Toward Creek	COFFS HARBOUR	m2	750
237105 ORLANDO ST (55.7m)	FROM: Car Park Train Track Side TO: Toward Creek	COFFS HARBOUR	m2	1,500
236816 HOGBIN DR NORTH (216.1m)	FROM: Crn Of Orlando St TO: Head North Down Hill	COFFS HARBOUR	m2	750
236569 PACIFIC HWY (292.2m)	FROM: Crn Of Park Beach Rd TO: 60Mtrs Short Of Arthu		m2	9,000
237405 HOGBIN DR NORTH (476.2m)	FROM: 90Mtrs From Park Beach Rd Roundabout TO: Hea		m2	450
237405 HOGBIN DR NORTH (476.2m)	FROM: 90Mtrs From Park Beach Rd Roundabout TO: Hea		m2	150
237405 HOGBIN DR NORTH (476.2m)	FROM: 90Mtrs From Park Beach Rd Roundabout TO: Hea		m2	450
237461 PACIFC HWY (184.1m)	FROM: Crn Of Orlando St TO: Crn Of Park Beach Rd	COFFS HARBOUR	m2	7,500
237461 PACIFC HWY (184.1m)	FROM: Crn Of Orlando St TO: Crn Of Park Beach Rd	COFFS HARBOUR COFFS HARBOUR	m2	3,000
237461 PACIFC HWY (184.1m) 237461 PACIFC HWY (184.1m)	FROM: Crn Of Orlando St TO: Crn Of Park Beach Rd FROM: Crn Of Orlando St TO: Crn Of Park Beach Rd	COFFS HARBOUR	m2 m2	9,000 750
237461 PACIFC HWY (184.111)	FROM: Crn Of Orlando St TO: Crn Of Park Beach Rd	COFFS HARBOUR	m2	6,000
	nFROM: End Of Colombus Crt TO: 177Mtrs Into ParkTow		m2	750
·	TFROM: Next To House No 55 TO: Into Res Heading Tow		m2	750
`	TFROM: Next To House No 55 TO: Into Res Heading Tow		m2	600
237220 PARK BEACH RD (66.6m)	FROM: 20Mtrs From Roundabout West TO: To MacDona		m2	900
237220 PARK BEACH RD (66.6m)	FROM: 20Mtrs From Roundabout West TO: To MacDona		m2	900
236717 PARK BEACH RD (37.5m)	FROM: Crn Of Walter Morris Close TO: South Side Back		m2	750
236717 PARK BEACH RD (37.5m)	FROM: Crn Of Walter Morris Close TO: South Side Back		m2	300
236720 WALTER MORRIS CL (53.9m)	FROM: House No 31 TO: House No 31	COFFS HARBOUR	m2	150
237407 PARK BEACH RD (391.4m)	FROM: House No 71 TO: Plaza Entrance Eastern side	COFFS HARBOUR	m2	1,200
237407 PARK BEACH RD (391.4m)	FROM: House No 71 TO: Plaza Entrance Eastern side	COFFS HARBOUR	m2	450
236573 PARK BEACH RD PWAYS (270.8)	rFROM: Next To House No 55 TO: Into Res Heading Tow	ar COFFS HARBOUR	m2	1,200
237407 PARK BEACH RD (391.4m)	FROM: House No 71 TO: Plaza Entrance Eastern side	COFFS HARBOUR	m	150
237407 PARK BEACH RD (391.4m)	FROM: House No 71 TO: Plaza Entrance Eastern side	COFFS HARBOUR	m	150
236575 PARK BEACH RD (15.9m)	FROM: From Bus Shelter Head East TO: 20 Mtrs Short O	f COFFS HARBOUR	m2	600
237412 PARK BEACH RD (235.2m)	FROM: House No 103 TO: West To Northside Shopping (CCOFFS HARBOUR	m2	750
236953 WEST HIGHT ST (581m)	FROM: Crn Of Gundagai Place TO: House No 33	COFFS HARBOUR	m2	750
236953 WEST HIGHT ST (581m)	FROM: Crn Of Gundagai Place TO: House No 33	COFFS HARBOUR	m2	1,500
236953 WEST HIGHT ST (581m)	FROM: Crn Of Gundagai Place TO: House No 33	COFFS HARBOUR	m2	150
236999 GRAFTON ST (149.3m)	FROM: Opp Beryl St North Facing TO: Towards Showgro	u COFFS HARBOUR	m2	300
236999 GRAFTON ST (149.3m)	FROM: Opp Beryl St North Facing TO: Towards Showgro	u COFFS HARBOUR	m2	450
236999 GRAFTON ST (149.3m)	FROM: Opp Beryl St North Facing TO: Towards Showgro	u COFFS HARBOUR	m2	450
237106 PACIFC HWY (332.1m)	FROM: Crn Of Marica St Head South TO: Past Showgrou		m2	300
237236 OCEAN PDE (242.1m)	FROM: Crn Of Surf Club Road Entrance TO: Head North		m2	300
236747 OCEAN PDE (173.6m)	FROM: From Train Bridge North TO: Till Corner In Road		m2	300
236747 OCEAN PDE (173.6m)	FROM: From Train Bridge North TO: Till Corner In Road		m2	300
236747 OCEAN PDE (173.6m)	FROM: From Train Bridge North TO: Till Corner In Road		m2	150
236747 OCEAN PDE (173.6m)	FROM: From Train Bridge North TO: Till Corner In Road		m2	900
236747 OCEAN PDE (173.6m)	FROM: From Train Bridge North TO: Till Corner In Road		m2	450
236747 OCEAN PDE (173.6m)	FROM: From Train Bridge North TO: Till Corner In Road	COFFS HARBOUR	m2	750

236596 HARBOUR DR (261.6m)	FROM: House No 259 TO: East Towards Saltwater Park	COFFS HARBOUR	m2	300		
236776 THOMPSONS RD (369.3m)	FROM: Crn Of Fairway Place TO: Crn Of Raleigh St	COFFS HARBOUR	m2	600		
236776 THOMPSONS RD (369.3m)	FROM: Crn Of Fairway Place TO: Crn Of Raleigh St	COFFS HARBOUR	m2	300		
236776 THOMPSONS RD (369.3m)	FROM: Crn Of Fairway Place TO: Crn Of Raleigh St	COFFS HARBOUR	m2	300		
236776 THOMPSONS RD (369.3m)	FROM: Crn Of Fairway Place TO: Crn Of Raleigh St	COFFS HARBOUR	m2	300		
236837 JARRAH CT (104m)	FROM: Crn Of House No 3 Redwood TO: House No 7	COFFS HARBOUR	m	150		
237193 THOMPSONS RD (106.1m)	FROM: Crn Of Aubrey Crs TO: Crn Of Redwood St	COFFS HARBOUR	m2	150		
236741 EDINBURGH ST (201.7m)	FROM: Nile St TO: House No 152A Eastern Side	COFFS HARBOUR	m2	900		
236741 EDINBURGH ST (201.7m)	FROM: Nile St TO: House No 152A Eastern Side	COFFS HARBOUR	m2	300		
236741 EDINBURGH ST (201.7m)	FROM: Nile St TO: House No 152A Eastern Side	COFFS HARBOUR	m2	750		
236741 EDINBURGH ST (201.7m)	FROM: Nile St TO: House No 152A Eastern Side	COFFS HARBOUR	m2	600		
236741 EDINBURGH ST (201.7m)	FROM: Nile St TO: House No 152A Eastern Side	COFFS HARBOUR	m2	300		
236885 VICTORIA ST (220m)	FROM: Crn Of Dibbs St TO: Crn Of Boambee St	COFFS HARBOUR	m2	750		
236885 VICTORIA ST (220m)	FROM: Crn Of Dibbs St TO: Crn Of Boambee St	COFFS HARBOUR	m2	600		
236885 VICTORIA ST (220m)	FROM: Crn Of Dibbs St TO: Crn Of Boambee St	COFFS HARBOUR	m2	600		
236885 VICTORIA ST (220m)	FROM: Crn Of Dibbs St TO: Crn Of Boambee St	COFFS HARBOUR	m2	1,200		
236885 VICTORIA ST (220m)	FROM: Crn Of Dibbs St TO: Crn Of Boambee St	COFFS HARBOUR	m2	750		
236885 VICTORIA ST (220m)	FROM: Crn Of Dibbs St TO: Crn Of Boambee St	COFFS HARBOUR	m2	900		
236885 VICTORIA ST (220m)	FROM: Crn Of Dibbs St TO: Crn Of Boambee St	COFFS HARBOUR	m2	600		
236885 VICTORIA ST (220m)	FROM: Crn Of Dibbs St TO: Crn Of Boambee St		m2	900		
	FROM: Crn Of Dibbs St TO: Crn Of Boambee St	COFFS HARBOUR				
236885 VICTORIA ST (220m)		COFFS HARBOUR	m2	450		
236885 VICTORIA ST (220m)	FROM: Crn Of Dibbs St TO: Crn Of Boambee St	COFFS HARBOUR	m2	300		
236885 VICTORIA ST (220m)	FROM: Crn Of Dibbs St TO: Crn Of Boambee St	COFFS HARBOUR	m2	450		
236885 VICTORIA ST (220m)	FROM: Crn Of Dibbs St TO: Crn Of Boambee St	COFFS HARBOUR	m2	900		
236585 HARBOUR DR (259.8m)	FROM: Dibbs St TO: Boambee St	COFFS HARBOUR	m2	300		
236584 HARBOUR DR (242.4m)	FROM: Dibbs St TO: 6 Mtrs Short Of Barrie St	COFFS HARBOUR	m	150		
236597 HARBOUR DR (263m)	FROM: Barrie St North Side TO: Dibbs St North Side	COFFS HARBOUR	m2	150		
236465 NORTH ST (63.2m)	FROM: 5 Mtrs From Crn Of Harbour Dr TO: House No 1	Lacoffs Harbour	m2	150		
236763 EARL ST (118.5m)	FROM: Bovnille St TO: Avenve St Western Side	COFFS HARBOUR	m2	300		
236759 GORDON ST (113.6m)	FROM: Bonville St TO: Southern Side Of Church CarPai	rk COFFS HARBOUR	m2	450		
236924 NIMBIN PL (30m)	FROM: Crn Of Albany St TO: House No 1	COFFS HARBOUR	m2	300		
236752 EARL ST (56.4m)	FROM: House No 6 TO: Crn Of Albany	COFFS HARBOUR	m2	450		
236762 MARKET ST (112.3m)	FROM: Crn Of Albany St Eastern Side TO: Crn Of Little	St COFFS HARBOUR	m2	300		
236948 MARKET ST (114.7m)	FROM: Crn Of Albany St Western Side TO: Crn Of Graft	ton COFFS HARBOUR	m2	600		
236421 MARIAN CL (186m)	FROM: Crn Of Sawtell Rd TO: Eastern Side Of Road To	Dr TOORMINA	m2	900		
337165 CORONATION AVE (73.1m)		SAWTELL	m2	150		
337162 ELEVENTH AVE (78.1m)		SAWTELL	m2	300		
337162 ELEVENTH AVE (78.1m)		SAWTELL	m2	1,200		
236470 ELIZABETH ST (387.9m)	FROM: Eleventh Ave TO: Second Ave Eastern side	SAWTELL	m2	150		
236356 ALEXANDRA CRT (94.9m)	FROM: 5A Alexandra Crt TO: 26 Bangalow Terrace	SAWTELL	m2	6,000		
236356 ALEXANDRA CRT (74.7m)	FROM: 5A Alexandra Crt TO: 26 Bangalow Terrace	SAWTELL	m2	2,250		
·	· ·	SAWTELL	m2	600		
236356 ALEXANDRA CRT (94.9m)	FROM: 5A Alexandra Crt TO: 26 Bangalow Terrace FROM: 5A Alexandra Crt TO: 26 Bangalow Terrace					
236356 ALEXANDRA CRT (94.9m)	· ·	SAWTELL	m2	900		
236411 AMAROO/JEMALONG (106.2m)	· ·	TOORMINA	m2	300		
236411 AMAROO/JEMALONG (106.2m)	•	TOORMINA	m2	300		
236341 ANDERSON ST (382.4m)	FROM: Hobbs Cr TO: No 34 Anderson St	TOORMINA	metres	150		
236335 HOBBS CR (151m)	FROM: House No 46 TO: Crn Of Scott Close	TOORMINA	metres	150		
237087 DEWS AVE (209.1m)	FROM: Next To House No 59 TO: Into Res Ends Near P		m2	750		
237173 RUTLAND ST (174.1m)	FROM: Next To House No 26 TO: 50Mtrs Short Of Padd	,	m2	450		
236372 SUNRISE DR (76.6m)	FROM: Next To House No 27 TO: House No 18 Kingfish	ner BOAMBEE EAST	metres	150		
236372 SUNRISE DR (76.6m)	FROM: Next To House No 27 TO: House No 18 Kingfish	ner BOAMBEE EAST	m2	600		
236378 JABIRU CT (176.4m)	FROM: Next To House No 11 TO: House No 17 Kestrel	PlaBOAMBEE EAST	m2	900		
236378 JABIRU CT (176.4m)	FROM: Next To House No 11 TO: House No 17 Kestrel	PlaBOAMBEE EAST	m2	750		
236384 WHIPBIRD PL (76.9m)	FROM: Next To House No 5 TO: House No 39 Wedgeta	il (Boambee East	m2	900	150,000	year 7
236397 TALLOWWOOD/TAMARIND (77	.7FROM: House No 4 TO: House No 3A	TOORMINA	m2	750		
236396 KINCHELA/ NILPENA (83.1m)	FROM: House No 4 TO: House No 3 Nilpena Close	TOORMINA	m2	150		
236396 KINCHELA/ NILPENA (83.1m)	FROM: House No 4 TO: House No 3 Nilpena Close	TOORMINA	m2	150		
236833 KINCHELA AVE (301.8m)	FROM: House No 39 TO: House No 67	TOORMINA	m2	300		
236535 SAWTELL RD (98.7m)	FROM: House No 19 TO: 25 Mtrs East Of House No 7	TOORMINA	m2	150		
337138 SAWTELL RD (312.6m)		BOAMBEE EAST	m2	300		
337138 SAWTELL RD (312.6m)		BOAMBEE EAST	m2	150		
337138 SAWTELL RD (312.6m)		BOAMBEE EAST	m2	150		
236639 BRUCE KING DR (257.2m)	FROM: Linden Ave TO: To charkate Cl	BOAMBEE EAST	m2	150		
236639 BRUCE KING DR (257.2m)	FROM: Linden Ave TO: To charkate Cl	BOAMBEE EAST	m2	150		
337141 WAGTAIL CL (75.3m)		BOAMBEE EAST	m2	150		
236383 BRONZEWING PL (83.6m)	FROM: Bronzewing Pl No 7 TO: Wedgetail Cr No 10	BOAMBEE EAST	m2	1,500		
236352 EUNGELLA ST (37.1m)	FROM: Bus Bay Western side TO: Lowery St	TOORMINA	m2	1,500		
236351 EUNGELLA ST (37.1m) 236351 EUNGELLA ST (94.9m)	FROM: Bus Bay Western side TO: Lowery St FROM: House No 6 TO: House No 12			150		
		TOORMINA TOORMINA	m2	150		
236351 EUNGELLA ST (94.9m)	FPOM: House No 6 TO: House No 12	LOOKIVIIIVA	m2	100		
227402 AMADOO OD (20E E)	FROM: House No 6 TO: House No 12		m?	150		
237403 AMAROO CR (395.5m)	FROM: Nariah Cr TO: To Toormina Rd	TOORMINA	m2	150		
236410 BANGALEE CR (275.2m)	FROM: Nariah Cr TO: To Toormina Rd FROM: Roby PI TO: To Toormina Rd	TOORMINA TOORMINA	m2	150		
236410 BANGALEE CR (275.2m) 236915 MINORIE DR (197.5m)	FROM: Nariah Cr TO: To Toormina Rd	TOORMINA TOORMINA TOORMINA	m2 m2	150 150		
236410 BANGALEE CR (275.2m)	FROM: Nariah Cr TO: To Toormina Rd FROM: Roby PI TO: To Toormina Rd	TOORMINA TOORMINA	m2	150		

227140 TOODMINA DD (112 9m)		TOORMINA	m?	150
337149 TOORMINA RD (113.8m) 236350 LOURNE AVE (58.7m)	FROM: Opp House No 11 TO: Into Res To Toormina Rd	TOORMINA TOORMINA	m2 m2	150 150
236342 ANDERSON ST (42.9m)	FROM: Pathway Between Anderson TO: Toormina Rd	TOORMINA	m2	150
236364 SHELTON CL (127.5m)	FROM: Next To House No 14 TO: Lyons Rd	TOORMINA	m2	300
236355 BANGALOW TCE (92.4m)	FROM: Beside No 9 Bangalow Tce TO: Lyons rd	SAWTELL	m2	150
337170 LYONS RD (150.8m)		SAWTELL	m2	450
337170 LYONS RD (150.8m)		SAWTELL	m2	450
236906 BORONIA ST (34.4m)	FROM: TO: SAME NUMBER	SAWTELL	m2	1,500
236325 TWENTIETH AVE (37.5m) 337114 ARRAWARRA HDLND RD (893m	FROM: Crn Of First Ave House No 144 TO: To Lane Way	MULLAWAY	m2 m2	300 1,500
337074 SALTWATER CRESCENT (401.5i		CORINDI BEACH	m2	375
236728 OCEAN PDE (144.6m)	FROM: Crn Of Prince St TO: Crn Of Vincent St	COFFS HARBOUR	m2	1,800
236521 PACIFC HWY (206.7m)	FROM: Crn Of Deans Rd TO: To Bridge Western Side	BOAMBEE	m2	750
236521 PACIFC HWY (206.7m)	FROM: Crn Of Deans Rd TO: To Bridge Western Side	BOAMBEE	m2	1,500
236513 PACIFC HWY (280.7m)	FROM: 15Mtrs Short Of Bruce King Dr TO: Head South To	BOAMBEE EAST	m2	300
236516 LYONS RD (83.5m)	FROM: Lyons Rd Roundabout Head North TO: Toward H		m2	1,500
236509 PACIFC HWY (427.7m)	FROM: Sporting Fields Entrance South TO: Down Sawtell		m2	600
236508 PACIFC HWY (1482.5m) 236769 HOGBIN DR (360.2m)	FROM: Crn Of Stadium Dr South TO: Sporting Fields Ent FROM: Crn Of Christmas Bell Rd TO: Crn Of Howard St	COFFS HARBOUR	m2 m2	150 2,250
236769 HOGBIN DR (360.2m)	FROM: Crn Of Christmas Bell Rd TO: Crn Of Howard St	COFFS HARBOUR	m2	1,500
236769 HOGBIN DR (360.2m)	FROM: Crn Of Christmas Bell Rd TO: Crn Of Howard St	COFFS HARBOUR	m2	600
236769 HOGBIN DR (360.2m)	FROM: Crn Of Christmas Bell Rd TO: Crn Of Howard St	COFFS HARBOUR	m2	600
236769 HOGBIN DR (360.2m)	FROM: Crn Of Christmas Bell Rd TO: Crn Of Howard St	COFFS HARBOUR	m2	600
236769 HOGBIN DR (360.2m)	FROM: Crn Of Christmas Bell Rd TO: Crn Of Howard St	COFFS HARBOUR	m2	600
236769 HOGBIN DR (360.2m)	FROM: Crn Of Christmas Bell Rd TO: Crn Of Howard St	COFFS HARBOUR	m2	600
236769 HOGBIN DR (360.2m)	FROM: Crn Of Christmas Bell Rd TO: Crn Of Howard St	COFFS HARBOUR	m2	2,250
236769 HOGBIN DR (360.2m)	FROM: Crn Of Christmas Bell Rd TO: Crn Of Howard St FROM: Crn Of Christmas Bell Rd TO: Crn Of Howard St	COFFS HARBOUR COFFS HARBOUR	m2 m2	600
236769 HOGBIN DR (360.2m) 236769 HOGBIN DR (360.2m)	FROM: Crn Of Christmas Bell Rd TO: Crn Of Howard St	COFFS HARBOUR	m2	600 450
236769 HOGBIN DR (360.2m)	FROM: Crn Of Christmas Bell Rd TO: Crn Of Howard St	COFFS HARBOUR	m2	450
236769 HOGBIN DR (360.2m)	FROM: Crn Of Christmas Bell Rd TO: Crn Of Howard St	COFFS HARBOUR	m2	600
236770 HOGBIN DR (1337m)	FROM: Crn Of Christmas Bell Rd TO: Crn Of Airport Dr	COFFS HARBOUR	m2	1,500
236770 HOGBIN DR (1337m)	FROM: Crn Of Christmas Bell Rd TO: Crn Of Airport Dr	COFFS HARBOUR	m2	600
236770 HOGBIN DR (1337m)	FROM: Crn Of Christmas Bell Rd TO: Crn Of Airport Dr	COFFS HARBOUR	m2	600
236770 HOGBIN DR (1337m)	FROM: Crn Of Christmas Bell Rd TO: Crn Of Airport Dr	COFFS HARBOUR	m2	600
236770 HOGBIN DR (1337m)	FROM: Crn Of Christmas Bell Rd TO: Crn Of Airport Dr	COFFS HARBOUR	m2	600
236770 HOGBIN DR (1337m) 236770 HOGBIN DR (1337m)	FROM: Crn Of Christmas Bell Rd TO: Crn Of Airport Dr FROM: Crn Of Christmas Bell Rd TO: Crn Of Airport Dr	COFFS HARBOUR COFFS HARBOUR	m2 m2	600 600
236770 HOGBIN DR (1337m)	FROM: Crn Of Christmas Bell Rd TO: Crn Of Airport Dr	COFFS HARBOUR	m2	600
236770 HOGBIN DR (1337m)	FROM: Crn Of Christmas Bell Rd TO: Crn Of Airport Dr	COFFS HARBOUR	m2	600
236770 HOGBIN DR (1337m)	FROM: Crn Of Christmas Bell Rd TO: Crn Of Airport Dr	COFFS HARBOUR	m2	600
236770 HOGBIN DR (1337m)	FROM: Crn Of Christmas Bell Rd TO: Crn Of Airport Dr	COFFS HARBOUR	m2	600
236770 HOGBIN DR (1337m)	FROM: Crn Of Christmas Bell Rd TO: Crn Of Airport Dr	COFFS HARBOUR	m2	2,250
236770 HOGBIN DR (1337m)	FROM: Crn Of Christmas Bell Rd TO: Crn Of Airport Dr	COFFS HARBOUR	m2	600
236770 HOGBIN DR (1337m)	FROM: Crn Of Christmas Bell Rd TO: Crn Of Airport Dr	COFFS HARBOUR	m2	600
236770 HOGBIN DR (1337m) 236770 HOGBIN DR (1337m)	FROM: Crn Of Christmas Bell Rd TO: Crn Of Airport Dr FROM: Crn Of Christmas Bell Rd TO: Crn Of Airport Dr	COFFS HARBOUR COFFS HARBOUR	m2 m2	600 600
236770 HOGBIN DR (1337m)	FROM: Crn Of Christmas Bell Rd TO: Crn Of Airport Dr	COFFS HARBOUR	m2	600
236770 HOGBIN DR (1337m)	FROM: Crn Of Christmas Bell Rd TO: Crn Of Airport Dr	COFFS HARBOUR	m2	600
236770 HOGBIN DR (1337m)	FROM: Crn Of Christmas Bell Rd TO: Crn Of Airport Dr	COFFS HARBOUR	m2	600
236770 HOGBIN DR (1337m)	FROM: Crn Of Christmas Bell Rd TO: Crn Of Airport Dr	COFFS HARBOUR	m2	600
236770 HOGBIN DR (1337m)	FROM: Crn Of Christmas Bell Rd TO: Crn Of Airport Dr	COFFS HARBOUR	m2	600
236770 HOGBIN DR (1337m)	FROM: Crn Of Christmas Bell Rd TO: Crn Of Airport Dr	COFFS HARBOUR	m2	600
236770 HOGBIN DR (1337m)	FROM: Crn Of Christmas Bell Rd TO: Crn Of Airport Dr	COFFS HARBOUR	m2	600
236770 HOGBIN DR (1337m) 236770 HOGBIN DR (1337m)	FROM: Crn Of Christmas Bell Rd TO: Crn Of Airport Dr FROM: Crn Of Christmas Bell Rd TO: Crn Of Airport Dr	COFFS HARBOUR COFFS HARBOUR	m2 m2	600 600
236770 HOGBIN DR (1337m)	FROM: Crn Of Christmas Bell Rd TO: Crn Of Airport Dr	COFFS HARBOUR	m2	600
236770 HOGBIN DR (1337m)	FROM: Crn Of Christmas Bell Rd TO: Crn Of Airport Dr	COFFS HARBOUR	m2	600
236770 HOGBIN DR (1337m)	FROM: Crn Of Christmas Bell Rd TO: Crn Of Airport Dr	COFFS HARBOUR	m2	600
236770 HOGBIN DR (1337m)	FROM: Crn Of Christmas Bell Rd TO: Crn Of Airport Dr	COFFS HARBOUR	m2	600
236770 HOGBIN DR (1337m)	FROM: Crn Of Christmas Bell Rd TO: Crn Of Airport Dr	COFFS HARBOUR	m2	600
236770 HOGBIN DR (1337m)	FROM: Crn Of Christmas Bell Rd TO: Crn Of Airport Dr	COFFS HARBOUR	m2	600
236770 HOGBIN DR (1337m)	FROM: Crn Of Christmas Bell Rd TO: Crn Of Airport Dr	COFFS HARBOUR	m2	600
236770 HOGBIN DR (1337m) 236770 HOGBIN DR (1337m)	FROM: Crn Of Christmas Bell Rd TO: Crn Of Airport Dr FROM: Crn Of Christmas Bell Rd TO: Crn Of Airport Dr	COFFS HARBOUR COFFS HARBOUR	m2 m2	600 600
236770 HOGBIN DR (1337m)	FROM: Crn Of Christmas Bell Rd TO: Crn Of Airport Dr	COFFS HARBOUR	m2	600
236770 HOGBIN DR (1337m)	FROM: Crn Of Christmas Bell Rd TO: Crn Of Airport Dr	COFFS HARBOUR	m2	600
236770 HOGBIN DR (1337m)	FROM: Crn Of Christmas Bell Rd TO: Crn Of Airport Dr	COFFS HARBOUR	m2	600
236770 HOGBIN DR (1337m)	FROM: Crn Of Christmas Bell Rd TO: Crn Of Airport Dr	COFFS HARBOUR	m2	600
236770 HOGBIN DR (1337m)	FROM: Crn Of Christmas Bell Rd TO: Crn Of Airport Dr	COFFS HARBOUR	m2	2,250
236770 HOGBIN DR (1337m)	FROM: Crn Of Christmas Bell Rd TO: Crn Of Airport Dr	COFFS HARBOUR	m2	600
236770 HOGBIN DR (1337m)	FROM: Crn Of Christmas Bell Rd TO: Crn Of Airport Dr	COFFS HARBOUR	m2	600
236770 HOGBIN DR (1337m) 236770 HOGBIN DR (1337m)	FROM: Crn Of Christmas Bell Rd TO: Crn Of Airport Dr FROM: Crn Of Christmas Bell Rd TO: Crn Of Airport Dr	COFFS HARBOUR COFFS HARBOUR	m2 m2	600 600
200770 HOODIN DR (1337III)	TROW. OIT OF OTHER HIS DELING TO, OIT OF All port DI	SOLL S LIMITEDUK	1112	000

236770 HOGBIN DR (1337m)	FROM: Crn Of Christmas Bell Rd TO: Crn Of Airport Dr COFFS HAR	BOUR m2	600
236770 HOGBIN DR (1337m)	FROM: Crn Of Christmas Bell Rd TO: Crn Of Airport Dr COFFS HAR	BOUR m2	600
236770 HOGBIN DR (1337m)	FROM: Crn Of Christmas Bell Rd TO: Crn Of Airport Dr COFFS HAR	BOUR m2	300
	·		
236770 HOGBIN DR (1337m)	FROM: Crn Of Christmas Bell Rd TO: Crn Of Airport Dr COFFS HAR	BOUR m2	600
236770 HOGBIN DR (1337m)	FROM: Crn Of Christmas Bell Rd TO: Crn Of Airport Dr COFFS HAR	BOUR m2	300
236770 HOGBIN DR (1337m)	FROM: Crn Of Christmas Bell Rd TO: Crn Of Airport Dr COFFS HAR	BOUR m2	600
` ,	Part of the second of the seco		
236770 HOGBIN DR (1337m)	FROM: Crn Of Christmas Bell Rd TO: Crn Of Airport Dr COFFS HAR	BOUR m2	300
236770 HOGBIN DR (1337m)	FROM: Crn Of Christmas Bell Rd TO: Crn Of Airport Dr COFFS HAR	BOUR m2	300
236770 HOGBIN DR (1337m)	FROM: Crn Of Christmas Bell Rd TO: Crn Of Airport Dr COFFS HAR	BOUR m2	600
	•		
236770 HOGBIN DR (1337m)	FROM: Crn Of Christmas Bell Rd TO: Crn Of Airport Dr COFFS HAR	BOUR m2	600
236770 HOGBIN DR (1337m)	FROM: Crn Of Christmas Bell Rd TO: Crn Of Airport Dr COFFS HAR	BOUR m2	600
236770 HOGBIN DR (1337m)	FROM: Crn Of Christmas Bell Rd TO: Crn Of Airport Dr COFFS HAR	BOUR m2	600
, ,	·		
236770 HOGBIN DR (1337m)	FROM: Crn Of Christmas Bell Rd TO: Crn Of Airport Dr COFFS HAR	BOUR m2	600
236770 HOGBIN DR (1337m)	FROM: Crn Of Christmas Bell Rd TO: Crn Of Airport Dr COFFS HAR	BOUR m2	600
236770 HOGBIN DR (1337m)	FROM: Crn Of Christmas Bell Rd TO: Crn Of Airport Dr COFFS HAR	BOUR m2	600
	•		
236770 HOGBIN DR (1337m)	FROM: Crn Of Christmas Bell Rd TO: Crn Of Airport Dr COFFS HAR	BOUR m2	600
236770 HOGBIN DR (1337m)	FROM: Crn Of Christmas Bell Rd TO: Crn Of Airport Dr COFFS HAR	BOUR m2	600
236770 HOGBIN DR (1337m)	FROM: Crn Of Christmas Bell Rd TO: Crn Of Airport Dr COFFS HAR	BOUR m2	600
	•		
236770 HOGBIN DR (1337m)	FROM: Crn Of Christmas Bell Rd TO: Crn Of Airport Dr COFFS HAR	BOUR m2	750
236770 HOGBIN DR (1337m)	FROM: Crn Of Christmas Bell Rd TO: Crn Of Airport Dr COFFS HAR	BOUR m2	2,250
236771 HOGBIN DR (1593.2m)	FROM: Crn Of Airport Dr TO: Crn Of Doug Knight Dr COFFS HAR	BOUR m2	1,500
	, , , , , , , , , , , , , , , , , , , ,		
236771 HOGBIN DR (1593.2m)	FROM: Crn Of Airport Dr TO: Crn Of Doug Knight Dr COFFS HAR	BOUR m2	750
236771 HOGBIN DR (1593.2m)	FROM: Crn Of Airport Dr TO: Crn Of Doug Knight Dr COFFS HAR	BOUR m2	600
236771 HOGBIN DR (1593.2m)	FROM: Crn Of Airport Dr TO: Crn Of Doug Knight Dr COFFS HAR	BOUR m2	600
	1 3 3		
236771 HOGBIN DR (1593.2m)	FROM: Crn Of Airport Dr TO: Crn Of Doug Knight Dr COFFS HAR	BOUR m2	600
236771 HOGBIN DR (1593.2m)	FROM: Crn Of Airport Dr TO: Crn Of Doug Knight Dr COFFS HAR	BOUR m2	750
236771 HOGBIN DR (1593.2m)	FROM: Crn Of Airport Dr TO: Crn Of Doug Knight Dr COFFS HAR	BOUR m2	750
, ,			
236771 HOGBIN DR (1593.2m)	FROM: Crn Of Airport Dr TO: Crn Of Doug Knight Dr COFFS HAR	BOUR m2	3,750
236771 HOGBIN DR (1593.2m)	FROM: Crn Of Airport Dr TO: Crn Of Doug Knight Dr COFFS HAR	BOUR m2	600
236771 HOGBIN DR (1593.2m)	FROM: Crn Of Airport Dr TO: Crn Of Doug Knight Dr COFFS HAR	BOUR m2	750
236771 HOGBIN DR (1593.2m)	FROM: Crn Of Airport Dr TO: Crn Of Doug Knight Dr COFFS HAR	BOUR m2	2,250
236771 HOGBIN DR (1593.2m)	FROM: Crn Of Airport Dr TO: Crn Of Doug Knight Dr COFFS HAR	BOUR m2	600
236771 HOGBIN DR (1593.2m)	FROM: Crn Of Airport Dr TO: Crn Of Doug Knight Dr COFFS HAR	BOUR m2	600
236771 HOGBIN DR (1593.2m)	FROM: Crn Of Airport Dr TO: Crn Of Doug Knight Dr COFFS HAR	BOUR m2	600
236771 HOGBIN DR (1593.2m)	FROM: Crn Of Airport Dr TO: Crn Of Doug Knight Dr COFFS HAR	BOUR m2	900
236771 HOGBIN DR (1593.2m)	FROM: Crn Of Airport Dr TO: Crn Of Doug Knight Dr COFFS HAR	BOUR m2	900
236771 HOGBIN DR (1593.2m)	FROM: Crn Of Airport Dr TO: Crn Of Doug Knight Dr COFFS HAR	BOUR m2	600
236771 HOGBIN DR (1593.2m)	FROM: Crn Of Airport Dr TO: Crn Of Doug Knight Dr COFFS HAR	BOUR m2	600
236771 HOGBIN DR (1593.2m)	FROM: Crn Of Airport Dr TO: Crn Of Doug Knight Dr COFFS HAR	BOUR m2	2,250
236771 HOGBIN DR (1593.2m)	FROM: Crn Of Airport Dr TO: Crn Of Doug Knight Dr COFFS HAR	BOUR m2	2,250
236771 HOGBIN DR (1593.2m)	FROM: Crn Of Airport Dr TO: Crn Of Doug Knight Dr COFFS HAR	BOUR m2	600
236771 HOGBIN DR (1593.2m)	FROM: Crn Of Airport Dr TO: Crn Of Doug Knight Dr COFFS HAR	BOUR m2	1,200
236771 HOGBIN DR (1593.2m)	FROM: Crn Of Airport Dr TO: Crn Of Doug Knight Dr COFFS HAR	BOUR m2	600
236771 HOGBIN DR (1593.2m)	FROM: Crn Of Airport Dr TO: Crn Of Doug Knight Dr COFFS HAR	BOUR m2	600
236771 HOGBIN DR (1593.2m)	FROM: Crn Of Airport Dr TO: Crn Of Doug Knight Dr COFFS HAR	BOUR m2	600
236771 HOGBIN DR (1593.2m)	FROM: Crn Of Airport Dr TO: Crn Of Doug Knight Dr COFFS HAR	BOUR m2	600
236771 HOGBIN DR (1593.2m)	FROM: Crn Of Airport Dr TO: Crn Of Doug Knight Dr COFFS HAR	BOUR m2	600
236771 HOGBIN DR (1593.2m)	FROM: Crn Of Airport Dr TO: Crn Of Doug Knight Dr COFFS HAR	BOUR m2	600
` ,	, , ,		
236771 HOGBIN DR (1593.2m)	FROM: Crn Of Airport Dr TO: Crn Of Doug Knight Dr COFFS HAR	BOUR m2	300
236771 HOGBIN DR (1593.2m)	FROM: Crn Of Airport Dr TO: Crn Of Doug Knight Dr COFFS HAR	BOUR m2	3,750
236771 HOGBIN DR (1593.2m)	FROM: Crn Of Airport Dr TO: Crn Of Doug Knight Dr COFFS HAR	BOUR m2	2,250
			•
236771 HOGBIN DR (1593.2m)	FROM: Crn Of Airport Dr TO: Crn Of Doug Knight Dr COFFS HAR	BOUR m2	600
236771 HOGBIN DR (1593.2m)	FROM: Crn Of Airport Dr TO: Crn Of Doug Knight Dr COFFS HAR	BOUR m2	300
236771 HOGBIN DR (1593.2m)	FROM: Crn Of Airport Dr TO: Crn Of Doug Knight Dr COFFS HAR	BOUR m2	2,250
236771 HOGBIN DR (1593.2m)	1 3 3		600
236771 HOGBIN DR (1593.2m)	FROM: Crn Of Airport Dr TO: Crn Of Doug Knight Dr COFFS HAR	BOUR m2	2,250
236771 HOGBIN DR (1593.2m)	FROM: Crn Of Airport Dr TO: Crn Of Doug Knight Dr COFFS HAR	BOUR m2	600
	1 3 3		600
236771 HOGBIN DR (1593.2m)	FROM: Crn Of Airport Dr TO: Crn Of Doug Knight Dr COFFS HAR		
236771 HOGBIN DR (1593.2m)	FROM: Crn Of Airport Dr TO: Crn Of Doug Knight Dr COFFS HAR	BOUR m2	600
236771 HOGBIN DR (1593.2m)	FROM: Crn Of Airport Dr TO: Crn Of Doug Knight Dr COFFS HAR	BOUR m2	1,500
			7,500
236771 HOGBIN DR (1593.2m)			
236771 HOGBIN DR (1593.2m)	FROM: Crn Of Airport Dr TO: Crn Of Doug Knight Dr COFFS HAR	BOUR m2	750
236771 HOGBIN DR (1593.2m)	FROM: Crn Of Airport Dr TO: Crn Of Doug Knight Dr COFFS HAR	BOUR m2	600
236771 HOGBIN DR (1593.2m)	FROM: Crn Of Airport Dr TO: Crn Of Doug Knight Dr COFFS HAR		600
236771 HOGBIN DR (1593.2m)	FROM: Crn Of Airport Dr TO: Crn Of Doug Knight Dr COFFS HAR	BOUR m2	3,000
236771 HOGBIN DR (1593.2m)	FROM: Crn Of Airport Dr TO: Crn Of Doug Knight Dr COFFS HAR	BOUR m2	600
236771 HOGBIN DR (1593.2m)	FROM: Crn Of Airport Dr TO: Crn Of Doug Knight Dr COFFS HAR		600
236771 HOGBIN DR (1593.2m)	FROM: Crn Of Airport Dr TO: Crn Of Doug Knight Dr COFFS HAR	BOUR m2	600
236771 HOGBIN DR (1593.2m)	FROM: Crn Of Airport Dr TO: Crn Of Doug Knight Dr COFFS HAR	BOUR m2	600
236771 HOGBIN DR (1593.2m)	FROM: Crn Of Airport Dr TO: Crn Of Doug Knight Dr COFFS HAR		600
236771 HOGBIN DR (1593.2m)	FROM: Crn Of Airport Dr TO: Crn Of Doug Knight Dr COFFS HAR	BOUR m2	3,750
236772 HOGBIN DR (1483.3m)	FROM: Crn Of Doug Knight Dr TO: To Start Of Bridge Saw COFFS HAR	BOUR m2	600
236772 HOGBIN DR (1483.3m)	FROM: Crn Of Doug Knight Dr TO: To Start Of Bridge Saw COFFS HAR		600
	5 5		
236772 HOGBIN DR (1483.3m)	FROM: Crn Of Doug Knight Dr TO: To Start Of Bridge Saw COFFS HAR	BOUR m2	600

236772 HOGBIN DR (1483.3m)	FROM: Crn Of Doug Knight Dr TO: To Start Of Bridge Saw COFFS HARBOUR	m2	600		
236772 HOGBIN DR (1483.3m)	FROM: Crn Of Doug Knight Dr TO: To Start Of Bridge Saw COFFS HARBOUR	m2	600		
236772 HOGBIN DR (1483.3m)	FROM: Crn Of Doug Knight Dr TO: To Start Of Bridge Saw COFFS HARBOUR	m2	600		
236772 HOGBIN DR (1483.3m)	FROM: Crn Of Doug Knight Dr TO: To Start Of Bridge Saw COFFS HARBOUR	m2	600		
236772 HOGBIN DR (1483.3m)	FROM: Crn Of Doug Knight Dr TO: To Start Of Bridge Saw COFFS HARBOUR	m2	300		
236772 HOGBIN DR (1483.3m)	FROM: Crn Of Doug Knight Dr TO: To Start Of Bridge Saw COFFS HARBOUR	m2	600		
236772 HOGBIN DR (1483.3m)	FROM: Crn Of Doug Knight Dr TO: To Start Of Bridge Saw COFFS HARBOUR	m2	600		
236772 HOGBIN DR (1483.3m)	FROM: Crn Of Doug Knight Dr TO: To Start Of Bridge Saw COFFS HARBOUR	m	150		
236772 HOGBIN DR (1483.3m)	FROM: Crn Of Doug Knight Dr TO: To Start Of Bridge Saw COFFS HARBOUR	m2	900		
236772 HOGBIN DR (1483.3m)	FROM: Crn Of Doug Knight Dr TO: To Start Of Bridge Saw COFFS HARBOUR	m2	1,200		
236772 HOGBIN DR (1483.3m)	FROM: Crn Of Doug Knight Dr TO: To Start Of Bridge Saw COFFS HARBOUR	m2	600		
236772 HOGBIN DR (1483.3m)	FROM: Crn Of Doug Knight Dr TO: To Start Of Bridge Saw COFFS HARBOUR	m2	900		
236772 HOGBIN DR (1483.3m)	FROM: Crn Of Doug Knight Dr TO: To Start Of Bridge Saw COFFS HARBOUR	m2	900		
236772 HOGBIN DR (1483.3m)	FROM: Crn Of Doug Knight Dr TO: To Start Of Bridge Saw COFFS HARBOUR	m2	900		
236772 HOGBIN DR (1483.3m)	FROM: Crn Of Doug Knight Dr TO: To Start Of Bridge Saw COFFS HARBOUR	m2	900		
236772 HOGBIN DR (1483.3m)	FROM: Crn Of Doug Knight Dr TO: To Start Of Bridge Saw COFFS HARBOUR	m2	1,200		
236772 HOGBIN DR (1483.3m)	FROM: Crn Of Doug Knight Dr TO: To Start Of Bridge Saw COFFS HARBOUR	m2	600		
236772 HOGBIN DR (1483.3m)	FROM: Crn Of Doug Knight Dr TO: To Start Of Bridge Saw COFFS HARBOUR	m2	600		
236772 HOGBIN DR (1483.3m)	FROM: Crn Of Doug Knight Dr TO: To Start Of Bridge Saw COFFS HARBOUR	m2	1,500	150,000	year 8
236772 HOGBIN DR (1483.3m)	FROM: Crn Of Doug Knight Dr TO: To Start Of Bridge Saw COFFS HARBOUR	m2	3,000		,
236772 HOGBIN DR (1483.3m)	FROM: Crn Of Doug Knight Dr TO: To Start Of Bridge Saw COFFS HARBOUR	m2	600		
236772 HOGBIN DR (1483.3m)	FROM: Crn Of Doug Knight Dr TO: To Start Of Bridge Saw COFFS HARBOUR	m2	600		
236772 HOGBIN DR (1483.3m)	FROM: Crn Of Doug Knight Dr TO: To Start Of Bridge Saw COFFS HARBOUR	m2	3,000		
236772 HOGBIN DR (1483.3m)	FROM: Crn Of Doug Knight Dr TO: To Start Of Bridge Saw COFFS HARBOUR	m2	600		
236772 HOGBIN DR (1483.3m)	FROM: Crn Of Doug Knight Dr TO: To Start Of Bridge Saw COFFS HARBOUR	m2	600		
236772 HOGBIN DR (1483.3m)	FROM: Crn Of Doug Knight Dr TO: To Start Of Bridge Saw COFFS HARBOUR	m2	600		
236772 HOGBIN DR (1483.3m)	FROM: Crn Of Doug Knight Dr TO: To Start Of Bridge Saw COFFS HARBOUR	m2	600		
236772 HOGBIN DR (1483.3m)	FROM: Crn Of Doug Knight Dr TO: To Start Of Bridge Saw COFFS HARBOUR	m2	600		
	FROM: Crn Of Doug Knight Dr TO: To Start Of Bridge Saw COFFS HARBOUR	m2	600		
236772 HOGBIN DR (1483.3m)			600		
236772 HOGBIN DR (1483.3m)	FROM: Crn Of Doug Knight Dr. TO: To Start Of Bridge Saw COFFS HARBOUR	m2	600		
236772 HOGBIN DR (1483.3m)	FROM: Crn Of Doug Knight Dr. TO: To Start Of Bridge Saw COFFS HARBOUR	m2			
236772 HOGBIN DR (1483.3m)	FROM: Crn Of Doug Knight Dr. TO: To Start Of Bridge Saw COFFS HARBOUR	m2	600		
236772 HOGBIN DR (1483.3m)	FROM: Crn Of Doug Knight Dr. TO: To Start Of Bridge Saw COFFS HARBOUR	m2	4,500		
236772 HOGBIN DR (1483.3m)	FROM: Crn Of Doug Knight Dr. TO: To Start Of Bridge Saw COFFS HARBOUR	m2	600		
236772 HOGBIN DR (1483.3m)	FROM: Crn Of Doug Knight Dr. TO: To Start Of Bridge Saw COFFS HARBOUR	m2	600		
236772 HOGBIN DR (1483.3m)	FROM: Crn Of Doug Knight Dr. TO: To Start Of Bridge Saw COFFS HARBOUR	m2	600		
236772 HOGBIN DR (1483.3m)	FROM: Crn Of Doug Knight Dr TO: To Start Of Bridge Saw COFFS HARBOUR	m2	600		
236772 HOGBIN DR (1483.3m)	FROM: Crn Of Doug Knight Dr TO: To Start Of Bridge Saw COFFS HARBOUR	m2	600		
236772 HOGBIN DR (1483.3m)	FROM: Crn Of Doug Knight Dr TO: To Start Of Bridge Saw COFFS HARBOUR	m2	3,000		
236772 HOGBIN DR (1483.3m)	FROM: Crn Of Doug Knight Dr TO: To Start Of Bridge Saw COFFS HARBOUR	m2	1,200		
236772 HOGBIN DR (1483.3m)	FROM: Crn Of Doug Knight Dr TO: To Start Of Bridge Saw COFFS HARBOUR	m2	1,200		
236772 HOGBIN DR (1483.3m)	FROM: Crn Of Doug Knight Dr TO: To Start Of Bridge Saw COFFS HARBOUR	m2	300		
236772 HOGBIN DR (1483.3m)	FROM: Crn Of Doug Knight Dr TO: To Start Of Bridge Saw COFFS HARBOUR	m2	600		
236772 HOGBIN DR (1483.3m)	FROM: Crn Of Doug Knight Dr TO: To Start Of Bridge Saw COFFS HARBOUR	m2	600		
236772 HOGBIN DR (1483.3m)	FROM: Crn Of Doug Knight Dr TO: To Start Of Bridge Saw COFFS HARBOUR	m2	1,500		
236772 HOGBIN DR (1483.3m)	FROM: Crn Of Doug Knight Dr TO: To Start Of Bridge Saw COFFS HARBOUR	m2	2,250		
236772 HOGBIN DR (1483.3m)	FROM: Crn Of Doug Knight Dr TO: To Start Of Bridge Saw COFFS HARBOUR	m2	2,250		
236429 HOGBIN DR (711m)	FROM: Crn Of Rex Hardarce Lane TO: Head North TowarcTOORMINA	m2	150		
236429 HOGBIN DR (711m)	FROM: Crn Of Rex Hardarce Lane TO: Head North Towarc TOORMINA	m2	600		
236429 HOGBIN DR (711m)	FROM: Crn Of Rex Hardarce Lane TO: Head North TowarcTOORMINA	m2	300		
236429 HOGBIN DR (711m)	FROM: Crn Of Rex Hardarce Lane TO: Head North TowarcTOORMINA	m2	600		
236429 HOGBIN DR (711m)	FROM: Crn Of Rex Hardarce Lane TO: Head North TowarcTOORMINA	m2	600		
236429 HOGBIN DR (711m)	FROM: Crn Of Rex Hardarce Lane TO: Head North Towarc TOORMINA	m2	600		
236429 HOGBIN DR (711m)	FROM: Crn Of Rex Hardarce Lane TO: Head North TowarcTOORMINA	m2	600		
236429 HOGBIN DR (711m)	FROM: Crn Of Rex Hardarce Lane TO: Head North Towarc TOORMINA	m2	1,200		
236429 HOGBIN DR (711m)	FROM: Crn Of Rex Hardarce Lane TO: Head North TowarcTOORMINA	m2	600		
236429 HOGBIN DR (711m)	FROM: Crn Of Rex Hardarce Lane TO: Head North TowarcTOORMINA	m2	1,800		
236429 HOGBIN DR (711m)	FROM: Crn Of Rex Hardarce Lane TO: Head North TowarcTOORMINA	m2	1,200		
236429 HOGBIN DR (711m)	FROM: Crn Of Rex Hardarce Lane TO: Head North TowarcTOORMINA	m2	600		
236429 HOGBIN DR (711m)	FROM: Crn Of Rex Hardarce Lane TO: Head North TowarcTOORMINA	m2	600		
236429 HOGBIN DR (711m)	FROM: Crn Of Rex Hardarce Lane TO: Head North TowarcTOORMINA	m2	600		
236429 HOGBIN DR (711m)	FROM: Crn Of Rex Hardarce Lane TO: Head North Towarc TOORMINA	m2	600		
236429 HOGBIN DR (711m)	FROM: Crn Of Rex Hardarce Lane TO: Head North TowarcTOORMINA	m2	600		
236429 HOGBIN DR (711m)	FROM: Crn Of Rex Hardarce Lane TO: Head North TowarcTOORMINA	m2	600		
236429 HOGBIN DR (711m)	FROM: Crn Of Rex Hardarce Lane TO: Head North TowarcTOORMINA	m2	600		
236429 HOGBIN DR (711m)	FROM: Crn Of Rex Hardarce Lane TO: Head North TowarcTOORMINA	m2	1,200		
236429 HOGBIN DR (711m)	FROM: Crn Of Rex Hardarce Lane TO: Head North Towarc TOORMINA	m2	1,200		
236429 HOGBIN DR (711m)	FROM: Crn Of Rex Hardarce Lane TO: Head North Towarc TOORMINA	m2	600		
236429 HOGBIN DR (711m)	FROM: Crn Of Rex Hardarce Lane TO: Head North TowarcTOORMINA	m2	600		
236429 HOGBIN DR (711m)	FROM: Crn Of Rex Hardarce Lane TO: Head North TowarcTOORMINA	m2	600		
236429 HOGBIN DR (711m)	FROM: Crn Of Rex Hardarce Lane TO: Head North TowarcTOORMINA	m2	600		
236429 HOGBIN DR (711m)	FROM: Crn Of Rex Hardarce Lane TO: Head North TowarcTOORMINA	m2	600		
236429 HOGBIN DR (711m)	FROM: Crn Of Rex Hardarce Lane TO: Head North Towarc TOORMINA	m2	600		
236429 HOGBIN DR (711m)	FROM: Crn Of Rex Hardarce Lane TO: Head North TowarcTOORMINA	m2	1,200		

236429 HOGBIN DR (711m)	FROM: Crn Of Rex Hardarce Lane TO: Head North Towar	cTOORMINA	m2	600
236429 HOGBIN DR (711m)	FROM: Crn Of Rex Hardarce Lane TO: Head North Towar	c TOORMINA	m2	600
236429 HOGBIN DR (711m)	FROM: Crn Of Rex Hardarce Lane TO: Head North Towar	c TOORMINA	m2	600
236429 HOGBIN DR (711m)	FROM: Crn Of Rex Hardarce Lane TO: Head North Towar	c TOORMINA	m2	600
236429 HOGBIN DR (711m)	FROM: Crn Of Rex Hardarce Lane TO: Head North Towar	r TOORMINA	m2	600
236429 HOGBIN DR (711m)	FROM: Crn Of Rex Hardarce Lane TO: Head North Towar		m2	1,200
236428 HOGBIN DR (202.1m)	FROM: Crn Of Rex Hardarce Lane TO: Head South	TOORMINA	m2	600
236428 HOGBIN DR (202.1m)	FROM: Crn Of Rex Hardarce Lane TO: Head South	TOORMINA	m2	600
236428 HOGBIN DR (202.1m)	FROM: Crn Of Rex Hardarce Lane TO: Head South	TOORMINA	m2	600
236428 HOGBIN DR (202.1m)	FROM: Crn Of Rex Hardarce Lane TO: Head South	TOORMINA	m	150
236428 HOGBIN DR (202.1m)	FROM: Crn Of Rex Hardarce Lane TO: Head South	TOORMINA	m2	600
236428 HOGBIN DR (202.1m)	FROM: Crn Of Rex Hardarce Lane TO: Head South	TOORMINA	m2	600
236428 HOGBIN DR (202.1m)	FROM: Crn Of Rex Hardarce Lane TO: Head South	TOORMINA	m2	600
` ,				
236428 HOGBIN DR (202.1m)	FROM: Crn Of Rex Hardarce Lane TO: Head South	TOORMINA	m2	600
236428 HOGBIN DR (202.1m)	FROM: Crn Of Rex Hardarce Lane TO: Head South	TOORMINA	m2	600
236428 HOGBIN DR (202.1m)	FROM: Crn Of Rex Hardarce Lane TO: Head South	TOORMINA	m2	600
236427 HOGBIN DR (381.2m)	FROM: Crn Of Barcoo Court TO: Start Of Football Oval	TOORMINA	m2	300
337107 GRAFTON ST L (480.5m)		NANA GLEN	m2	300
337107 GRAFTON ST L (480.5m)		NANA GLEN	m2	1,500
337108 GRAFTON ST L (72.2m)		NANA GLEN	m2	300
337108 GRAFTON ST L (72.2m)				
, ,		NANA GLEN	m2	150
337096 VISTA CLOSE (238.1m)		WOOLGOOLGA	m2	300
337096 VISTA CLOSE (238.1m)		WOOLGOOLGA	m2	300
337096 VISTA CLOSE (238.1m)		WOOLGOOLGA	m2	900
337096 VISTA CLOSE (238.1m)		WOOLGOOLGA	m2	300
337100 PACIFC HWY W (233.2m)		WOOLGOOLGA	m2	1
337100 PACIFC HWY W (233.2m)		WOOLGOOLGA	m2	1
337106 PANDANUS PL (37.2m)			m2	1
	FROM A CLE LO . B . LTO TL . LB	WOOLGOOLGA		
237495 CARRINGTON ST (449m)	FROM: Carrington St End Grass Road TO: Through Reser		m2	600
236473 OCEAN ST (148m)	FROM: Crn Of Arthur St TO: House No 41	WOOLGOOLGA	m	150
237432 BOUNDARY ST (119.6m)	FROM: House No 6 TO: Start Of Car park No 18	WOOLGOOLGA	m2	600
237393 NIGHTINGALE ST (68.5m)	FROM: Crn Of Nelson St TO: Crn Of Waterloo St	WOOLGOOLGA	m2	300
237393 NIGHTINGALE ST (68.5m)	FROM: Crn Of Nelson St TO: Crn Of Waterloo St	WOOLGOOLGA	m2	300
237393 NIGHTINGALE ST (68.5m)	FROM: Crn Of Nelson St TO: Crn Of Waterloo St	WOOLGOOLGA	m2	300
237393 NIGHTINGALE ST (68.5m)	FROM: Crn Of Nelson St TO: Crn Of Waterloo St	WOOLGOOLGA	m2	300
237392 NIGHTINGALE ST (129.1m)	FROM: Crn Of Trafalgar St TO: Crn Of Nelson St	WOOLGOOLGA	m2	300
237392 NIGHTINGALE ST (129.1m)	FROM: Crn Of Trafalgar St TO: Crn Of Nelson St	WOOLGOOLGA	m2	300
237392 NIGHTINGALE ST (129.1m)	FROM: Crn Of Trafalgar St TO: Crn Of Nelson St	WOOLGOOLGA	m2	300
237392 NIGHTINGALE ST (129.1m)	FROM: Crn Of Trafalgar St TO: Crn Of Nelson St	WOOLGOOLGA	m2	150
237392 NIGHTINGALE ST (129.1m)	FROM: Crn Of Trafalgar St TO: Crn Of Nelson St	WOOLGOOLGA	m2	600
237392 NIGHTINGALE ST (129.1m)	FROM: Crn Of Trafalgar St TO: Crn Of Nelson St	WOOLGOOLGA	m2	150
237392 NIGHTINGALE ST (129.1m)	FROM: Crn Of Trafalgar St TO: Crn Of Nelson St	WOOLGOOLGA	m2	300
	_			
237392 NIGHTINGALE ST (129.1m)	FROM: Crn Of Trafalgar St TO: Crn Of Nelson St	WOOLGOOLGA	m2	300
236711 NIGHTINGALE ST (130.2m)	FROM: Crn Of Market St TO: Crn of Trafalgar St	WOOLGOOLGA	m2	300
236711 NIGHTINGALE ST (130.2m)	FROM: Crn Of Market St TO: Crn of Trafalgar St	WOOLGOOLGA	m2	750
236710 MARKET ST (198.1m)	FROM: Northern Side Of Market St TO: Corner To Corner	WOOLGOOLGA	m2	600
337119 DARKUM RD (54.3m)		MULLAWAY	m2	6,000
380474 OUTRIGGER PLACE (130.9m)	OUTRIGGER PLACE	SAFETY BEACH	m2	300
380476 ADMIRALTY DRIVE (229.3m)	ADMIRALTY DRIVE	SAFETY BEACH	m2	300
380476 ADMIRALTY DRIVE (229.3m)	ADMIRALTY DRIVE	SAFETY BEACH	m2	300
380476 ADMIRALTY DRIVE (229.3m)	ADMIRALTY DRIVE	SAFETY BEACH	m2	300
237497 ELLEM CL (618.1m)	FROM: Behide House No 12 In Res TO: Head North Into	FARRAWARRA	m2	600
237496 ELLEM CL (45.9m)	FROM: Next To House No 12 TO: Into Res	ARRAWARRA	m2	300
337093 COWRIE CLOSE (112.8m)		CORINDI BEACH	hours	300
337072 PACIFIC STREET (533.7m)		CORINDI BEACH	m2	900
337072 PACIFIC STREET (533.7m)		CORINDI BEACH	m2	600
236537 LOMANDRA CT (185.7m)	FDOM: House No. 4. TO: House No. 24			
, ,	FROM: House No 4 TO: House No 24	CORINDI BEACH	m2	300
337083 SIMON ST (289.3m)		CORINDI BEACH	m2	300
337083 SIMON ST (289.3m)		CORINDI BEACH	m2	300
337095 MATTHEWS PDE (104.1m)		CORINDI BEACH	m2	600
237139 MATHEWS PDE (238.3m)	FROM: House No 87 TO: House No 59	CORINDI BEACH	m2	150
237139 MATHEWS PDE (238.3m)	FROM: House No 87 TO: House No 59	CORINDI BEACH	m2	300
237139 MATHEWS PDE (238.3m)	FROM: House No 87 TO: House No 59	CORINDI BEACH	m2	600
337074 SALTWATER CRESCENT (401.5i		CORINDI BEACH	m2	750
·				
337074 SALTWATER CRESCENT (401.5)		CORINDI BEACH	m2	600
337074 SALTWATER CRESCENT (401.5)		CORINDI BEACH	m2	750
337074 SALTWATER CRESCENT (401.5	n)	CORINDI BEACH	m2	300
337074 SALTWATER CRESCENT (401.5r	n)	CORINDI BEACH	m2	750
337074 SALTWATER CRESCENT (401.5)	n)	CORINDI BEACH	m2	1,500
337074 SALTWATER CRESCENT (401.5r		CORINDI BEACH	m2	300
337075 SALTWATER CRESCENT (219.5i		CORINDI BEACH	m2	1,500
337075 SALTWATER CRESCENT (219.5i		CORINDI BEACH	m2	600
•				
237085 MATHEWS PDE (162.4m)	FROM: Next To House No 67 TO: Onto Pacific St	CORINDI BEACH	m2	300
237085 MATHEWS PDE (162.4m)	FROM: Next To House No 67 TO: Onto Pacific St	CORINDI BEACH	m2	300

237085 MATHEWS PDE (162.4m)	FROM: Next To House No 67 TO: Onto Pacific St	CORINDI BEACH	m2	450
236650 PACIFIC ST (905.1m)	FROM: Crn Of Coral St TO: House No 95	CORINDI BEACH	m2	750
236650 PACIFIC ST (905.1m)	FROM: Crn Of Coral St TO: House No 95	CORINDI BEACH	m2	300
236714 SCARBOROUGH ST (254.4m)	FROM: Crn Of Beach St Eastern Side TO: Crn Of Hastings	s WOOLGOOLGA	m2	150
236714 SCARBOROUGH ST (254.4m)	FROM: Crn Of Beach St Eastern Side TO: Crn Of Hastings	s WOOLGOOLGA	m	150
236714 SCARBOROUGH ST (254.4m)	FROM: Crn Of Beach St Eastern Side TO: Crn Of Hastings	s WOOLGOOLGA	m2	300
236714 SCARBOROUGH ST (254.4m)	FROM: Crn Of Beach St Eastern Side TO: Crn Of Hasting:		m2	300
236714 SCARBOROUGH ST (254.4m)	FROM: Crn Of Beach St Eastern Side TO: Crn Of Hasting:		m2	150
, ,	5			
236716 SHORT ST (128.5m)	FROM: Crn Of Beach St North Side TO: Crn Of Scarborou	•	m2	300
236716 SHORT ST (128.5m)	FROM: Crn Of Beach St North Side TO: Crn Of Scarborou	iç WOOLGOOLGA	m	150
237279 SAYE CL (34.2m)		SANDY BEACH	m2	600
237279 SAYE CL (34.2m)		SANDY BEACH	m2	600
237279 SAYE CL (34.2m)		SANDY BEACH	m2	600
237279 SAYE CL (34.2m)		SANDY BEACH	m2	600
237358 SAYE CL (17.9m)	FROM: Same Number TO:	SANDY BEACH	m2	600
237358 SAYE CL (17.9m)	FROM: Same Number TO:	SANDY BEACH	m2	600
236455 DIAMOND HEAD DR (109.7m)	FROM: 100 Diamond Head Dr TO: Ironbark Ave	SANDY BEACH	m2	300
236455 DIAMOND HEAD DR (109.7m)	FROM: 100 Diamond Head Dr TO: Ironbark Ave	SANDY BEACH	m2	300
236455 DIAMOND HEAD DR (109.7m)	FROM: 100 Diamond Head Dr TO: Ironbark Ave	SANDY BEACH	m2	300
236455 DIAMOND HEAD DR (109.7m)	FROM: 100 Diamond Head Dr TO: Ironbark Ave	SANDY BEACH	m2	300
236454 DIAMOND HEAD DR (370.1m)	FROM: Pacific Hwy TO: No 100 Diamond Head Dr	SANDY BEACH	m2	300
236455 DIAMOND HEAD DR (109.7m)	FROM: 100 Diamond Head Dr TO: Ironbark Ave	SANDY BEACH	m2	300
236454 DIAMOND HEAD DR (370.1m)	FROM: Pacific Hwy TO: No 100 Diamond Head Dr	SANDY BEACH	m2	300
236454 DIAMOND HEAD DR (370.1m)	-	SANDY BEACH	m2	300
	FROM: Pacific Hwy TO: No 100 Diamond Head Dr			
236454 DIAMOND HEAD DR (370.1m)	FROM: Pacific Hwy TO: No 100 Diamond Head Dr	SANDY BEACH	m2	300
236454 DIAMOND HEAD DR (370.1m)	FROM: Pacific Hwy TO: No 100 Diamond Head Dr	SANDY BEACH	m2	300
236454 DIAMOND HEAD DR (370.1m)	FROM: Pacific Hwy TO: No 100 Diamond Head Dr	SANDY BEACH	m2	300
236454 DIAMOND HEAD DR (370.1m)	FROM: Pacific Hwy TO: No 100 Diamond Head Dr	SANDY BEACH	m2	300
236454 DIAMOND HEAD DR (370.1m)	FROM: Pacific Hwy TO: No 100 Diamond Head Dr	SANDY BEACH	m2	300
236454 DIAMOND HEAD DR (370.1m)	FROM: Pacific Hwy TO: No 100 Diamond Head Dr	SANDY BEACH	m2	300
236454 DIAMOND HEAD DR (370.1m)	FROM: Pacific Hwy TO: No 100 Diamond Head Dr	SANDY BEACH	m2	300
	-			
236454 DIAMOND HEAD DR (370.1m)	FROM: Pacific Hwy TO: No 100 Diamond Head Dr	SANDY BEACH	m2	300
236454 DIAMOND HEAD DR (370.1m)	FROM: Pacific Hwy TO: No 100 Diamond Head Dr	SANDY BEACH	m2	150
237282 SANDY BEACH DR (66.7m)	FROM: Opp House No 100 TO: Down To Boat Ramp	SANDY BEACH	hours	300
236832 DIAMOND HEAD DR (77.7m)	FROM: Mahogany Ave TO: Highway Overpass western S	i SANDY BEACH	m2	300
236831 DIAMOND HEAD DR (210.2m)	FROM: Coral Dr TO: Mahogany Ave	SANDY BEACH	m2	300
236831 DIAMOND HEAD DR (210.2m)	FROM: Coral Dr TO: Mahogany Ave	SANDY BEACH	m2	300
236831 DIAMOND HEAD DR (210.2m)	FROM: Coral Dr TO: Mahogany Ave	SANDY BEACH	m2	150
236831 DIAMOND HEAD DR (210.2m)	FROM: Coral Dr TO: Mahogany Ave	SANDY BEACH	m2	300
236831 DIAMOND HEAD DR (210.2m)	FROM: Coral Dr TO: Mahogany Ave	SANDY BEACH	m2	300
, ,	3 3			
236831 DIAMOND HEAD DR (210.2m)	FROM: Coral Dr TO: Mahogany Ave	SANDY BEACH	m2	300
236831 DIAMOND HEAD DR (210.2m)	FROM: Coral Dr TO: Mahogany Ave	SANDY BEACH	m2	300
236831 DIAMOND HEAD DR (210.2m)	FROM: Coral Dr TO: Mahogany Ave	SANDY BEACH	m2	300
236831 DIAMOND HEAD DR (210.2m)	FROM: Coral Dr TO: Mahogany Ave	SANDY BEACH	m2	300
236487 BLUFF RD (135.8m)	FROM: Outside House No 70 TO: Outside House No 76	EMERALD BEACH	m2	750
236487 BLUFF RD (135.8m)	FROM: Outside House No 70 TO: Outside House No 76	EMERALD BEACH	m2	600
236438 FIDDAMAN RD (195.2m)	FROM: Crn Of Islandview St TO: Crn Of Fishermans Dr	EMERALD BEACH	m	150
236438 FIDDAMAN RD (195.2m)	FROM: Crn Of Islandview St TO: Crn Of Fishermans Dr	EMERALD BEACH		150
` '			m2	
236438 FIDDAMAN RD (195.2m)	FROM: Crn Of Islandview St TO: Crn Of Fishermans Dr	EMERALD BEACH	hours	150
236438 FIDDAMAN RD (195.2m)	FROM: Crn Of Islandview St TO: Crn Of Fishermans Dr	EMERALD BEACH	m2	300
237557 ESTUARY DRIVE (13m)		MOONEE BEACH	Item	150
237559 MOONEE BEACH RD (266m)	FROM: Crn Of Woodhouse Rd TO: Crn Of Wansborough	A MOONEE BEACH	m2	300
237558 MOONEE BEACH RD (114.2m)	FROM: Crn Of North Solitary Dr TO: Crn Of Woodhouse	FMOONEE BEACH	m2	750
237558 MOONEE BEACH RD (114.2m)	FROM: Crn Of North Solitary Dr TO: Crn Of Woodhouse	FMOONEE BEACH	m2	300
237472 PAPERBARK ST (17.7m)	FROM: House No 8 TO: House No 8	SAPPHIRE BEACH	m2	300
237262 SPLIT SOLITARY RD (66.6m)	FROM: House No 2 TO: House No 18	SAPPHIRE BEACH	m2	450
237261 SPLIT SOLITARY RD (34.2m)	FROM: House No 1 TO: Crn Of San Simeon Circuit	SAPPHIRE BEACH	m2	300
237261 SPLIT SOLITARY RD (34.2m)	FROM: House No 1 TO: Crn Of San Simeon Circuit	SAPPHIRE BEACH	m2	300
103558 CRYSTAL DR (46.8m)		SAPPHIRE BEACH	hours	150
237256 FIRMAN DR (211.3m)	FROM: North Of Resort Into Res TO: Head Towards The	ECOFFS HARBOUR	m2	150
237256 FIRMAN DR (211.3m)	FROM: North Of Resort Into Res TO: Head Towards The	ECOFFS HARBOUR	hours	150
237256 FIRMAN DR (211.3m)	FROM: North Of Resort Into Res TO: Head Towards The	ECOFFS HARBOUR	m2	600
236553 MEADOWI ANDS CRS PWAY (52	n FROM: Next To House No 6 TO: Rear Of House No 6	COFFS HARBOUR	hours	75
,	n FROM: Next To House No 6 TO: Rear Of House No 6	COFFS HARBOUR	hours	300
•				
237265 FIRMAN DR (173.3m)	FROM: 75 Mtrs Past Timbertops Dr North TO: Behide Ho		hours	600
236554 FIRMAN DR (81.1m)	FROM: 75 Mtrs Past Timbertops Dr North TO: Backs Onto		hours	450
236547 FERNLEIGH/DAINTREE (63.6m)	FROM: House No 22 Fernleight Ave TO: House No 19 Da	ir KORORA	m2	600
236548 PINE BRUSH CRES (28.5m)	FROM: Next To House No 5 TO: Into The Res	KORORA	hours	300
237209 BREAKERS WAY (44.9m)	FROM: Behind No 30 in Res TO: Rear Of House No 30 In	n KORORA	m	150
237208 BREAKERS WAY (26.4m)	FROM: House No 30 TO: 26m Into Res	KORORA	m2	300
237213 JAMES SMALL DR (107.6m)	FROM: House No 39 TO: House No 29	KORORA	m2	150
237213 JAMES SMALL DR (107.6m)	FROM: House No 39 TO: House No 29	KORORA	m2	900
237100 JAMES SMALL DR (224.1m)	FROM: House No 125 TO: House No 95	KORORA	m2	600
237206 BALLANTIVE DR (154.9m)	FROM: From No 19 Ballantine Dr TO: To Tranquility Dr T	IINUKUKA	hours	150

237206 BALLANTIVE DR (154.9m)	FROM: From No 19 Ballantine Dr TO: To Tranquility Dr T	r κ∩R∩RΔ	hours	150	
237206 BALLANTIVE DR (154.9m)	FROM: From No 19 Ballantine Dr TO: To Tranquility Dr Ti				
` ,			hours	150	
237207 BALLANTINE DR (223.5m)	FROM: House No 1 TO: House No 19	KORORA	hours	300	
236555 DRIFTWOOD/TIMBERTOP (106r	nFROM: House No 26 Driftwood Court TO: House No 21Ti	COFFS HARBOUR	hours	150	
236504 PACIFC HWY (42.2m)	FROM: Ambulance Station TO: To HWY Crossing	COFFS HARBOUR	hours	150	
236784 PACIFIC HWY (103.4m)	FROM: Crn Of Cook Dr TO: House No 251A	COFFS HARBOUR	m2	600	
· · · ·					
237089 PACIFC HWY (260.8m)	FROM: Rear Of No 10 Ray Mccarthy Dr TO: House No 25		m2	600	
237089 PACIFC HWY (260.8m)	FROM: Rear Of No 10 Ray Mccarthy Dr TO: House No 25	1COFFS HARBOUR	m2	600	
237089 PACIFC HWY (260.8m)	FROM: Rear Of No 10 Ray Mccarthy Dr TO: House No 25	1COFFS HARBOUR	m2	600	
337133 PACIFC HWY (303m)	, ,	NORTH BOAMBEE V	'Al m2	150	
337133 PACIFC HWY (303m)		NORTH BOAMBEE V	'Al m2	300	
337133 PACIFC HWY (303m)		NORTH BOAMBEE V	'Al m2	300	
337132 PACIFC HWY (80.1m)		NORTH BOAMBEE V	'Al m2	150	
236507 PACIFC HWY (84.1m)	FROM: Crn Of Pacific Hwy Western Side TO: Crn Of Engla	NORTH BOAMBEE V	'Al m2	750	
237205 HALLS RD (130.4m)	FROM: House No 26 TO: House No 5 Lophostemon Dr	NORTH BOAMBEE V	'Al m2	300	
237205 HALLS RD (130.4m)	FROM: House No 26 TO: House No 5 Lophostemon Dr	NORTH BOAMBEE V	'Al m2	600	
237205 HALLS RD (130.4m)	FROM: House No 26 TO: House No 5 Lophostemon Dr	NORTH BOAMBEE V	'Al m2	300	
237203 LOPHOSTEMON DR (96m)	FROM: Crn Of House No 2 Ellis Crs TO: House No 15	NORTH BOAMBEE V	'Al m2	300	
237204 ELLIS CRES (150m)	FROM: Crn Of Lophostemon Sr TO: House No 14	NORTH BOAMBEE V		300	
237204 ELLIS CRES (150m)	FROM: Crn Of Lophostemon Sr TO: House No 14	NORTH BOAMBEE V	'Al m2	150	
237204 ELLIS CRES (150m)	FROM: Crn Of Lophostemon Sr TO: House No 14	NORTH BOAMBEE V	'Al m2	300	
237204 ELLIS CRES (150m)	FROM: Crn Of Lophostemon Sr TO: House No 14	NORTH BOAMBEE V	'Al m2	300	
	•				
236781 PACIFIC HWY (150.1m)	FROM: Crn Of Halls Rd TO: House No 168 (Big Windmill)			450	
236781 PACIFIC HWY (150.1m)	FROM: Crn Of Halls Rd TO: House No 168 (Big Windmill)	NORTH BOAMBEE V	'Al m2	300	
236781 PACIFIC HWY (150.1m)	FROM: Crn Of Halls Rd TO: House No 168 (Big Windmill)	NORTH BOAMBEE V	'Al m2	1,200	
236781 PACIFIC HWY (150.1m)	FROM: Crn Of Halls Rd TO: House No 168 (Big Windmill)	NORTH BOAMBEE V	'Al m2	300	
· · · ·					
236780 PACIFIC HWY (248.2m)	FROM: House No 168 (Big Windmill) TO: Up The Hill	COFFS HARBOUR	m2	1,350	
236778 BELLINGEN RD (305.9m)	FROM: Starts at Azalea TO: Bellingen Rd 306m	COFFS HARBOUR	m2	1,200	
236778 BELLINGEN RD (305.9m)	FROM: Starts at Azalea TO: Bellingen Rd 306m	COFFS HARBOUR	m2	1,200	
236778 BELLINGEN RD (305.9m)	FROM: Starts at Azalea TO: Bellingen Rd 306m	COFFS HARBOUR	m2	900	
·					
236778 BELLINGEN RD (305.9m)	FROM: Starts at Azalea TO: Bellingen Rd 306m	COFFS HARBOUR	m2	600	
237363 BELLINGEN RD (314.4m)	FROM: House No 44 Bellingen Rd TO: Combine St	COFFS HARBOUR	m2	900	
236881 ELIZABETH ST (137.2m)	FROM: Combine St TO: Toormina Place	COFFS HARBOUR	m2	750	
236881 ELIZABETH ST (137.2m)	FROM: Combine St TO: Toormina Place	COFFS HARBOUR	m2	300	
236881 ELIZABETH ST (137.2m)	FROM: Combine St TO: Toormina Place	COFFS HARBOUR	m2	300	
236881 ELIZABETH ST (137.2m)	FROM: Combine St TO: Toormina Place	COFFS HARBOUR	m2	600	
236881 ELIZABETH ST (137.2m)	FROM: Combine St TO: Toormina Place	COFFS HARBOUR	m2	300	
236881 ELIZABETH ST (137.2m)	FROM: Combine St TO: Toormina Place	COFFS HARBOUR	m2	300	
237306 MCLEAN ST (110.9m)	FROM: Crn Of Meadow St TO: Crn Of Azalea Ave	COFFS HARBOUR	m2	150	
236467 COMBINE ST (158.1m)	FROM: SAME TO: NUMBER	COFFS HARBOUR	m	150	
236443 COMBINE ST (113.5m)	FROM: Azalea Ave TO: To Meadow St	COFFS HARBOUR	m2	300	
236443 COMBINE ST (113.5m)	FROM: Azalea Ave TO: To Meadow St	COFFS HARBOUR	m2	300	
236443 COMBINE ST (113.5m)	FROM: Azalea Ave TO: To Meadow St	COFFS HARBOUR	m2	300	
, ,					
236441 COMBINE ST (127.6m)	FROM: Elizabeth St TO: to Hill St	COFFS HARBOUR	m2	300	
236441 COMBINE ST (127.6m)	FROM: Elizabeth St TO: to Hill St	COFFS HARBOUR	m	150	
337156 ELIZABETH ST (295.8m)		COFFS HARBOUR	m2	150	
	FROM: Next To House No 7 TO: Into The Res	COFFS HARBOUR	hours	300	
•					
236599 CEANOTHUS CL (257.8m)	FROM: House No 1 TO: House No 24	COFFS HARBOUR	m2	600	
236599 CEANOTHUS CL (257.8m)	FROM: House No 1 TO: House No 24	COFFS HARBOUR	m2	450	
237250 GILLON ST (100.2m)	FROM: House No 11 TO: House No 19	COFFS HARBOUR	m2	600	
237253 ROSELANDS DR (178.9m)	FROM: Crn Of Barnet Close TO: House No 60	COFFS HARBOUR	m2	150	
237252 BARNET ST/CARRALL CL (184.3		COFFS HARBOUR	m2	300	
•					
236484 SHEPHARDS LNE (374.9m)	FROM: House No 145 TO: House No 167	COFFS HARBOUR	m2	300	
236617 CORIEDALE DR (49.2m)	FROM: House No 64 TO: House No 68 Coriedale Dr	COFFS HARBOUR	m2	150	
236434 HAMPSHIRE CL (67.2m)	FROM: House No 1 TO: Crn Of Merino Dr	COFFS HARBOUR	m2	750	
236434 HAMPSHIRE CL (67.2m)	FROM: House No 1 TO: Crn Of Merino Dr	COFFS HARBOUR	m2	450	
•	FROM: Next To House No 8 TO: Into The Res	COFFS HARBOUR	hours	150	
236846 DONN-PATTERSON DR (303.3m	FROM: Griffith Ave TO: Mackays St	COFFS HARBOUR	m2	300	
236860 BERYL ST/JACK LADD S (87.7m)	FROM: Beryl St At House No 116 TO: Outside No 25 Jack	I COFFS HARBOUR	hours	150	
236858 JEAN ST (64.7m)	FROM: House No 11 TO: House No 23	COFFS HARBOUR	m	150	
236867 CORAMBA RD (72.2m)	FROM: House No 34 TO: House No 42	COFFS HARBOUR	m2	150	
236869 CORAMBA RD (451.4m)	FROM: Robin St TO: 30Mtrs Past House No 55	COFFS HARBOUR	m2	300	
236866 CORAMBA RD (298.4m)	FROM: House No 42 TO: Lane Way 100 East Of Shephard	COFFS HARBOUR	m	150	
236869 CORAMBA RD (451.4m)	FROM: Robin St TO: 30Mtrs Past House No 55	COFFS HARBOUR	hours	300	
236869 CORAMBA RD (451.4m)	FROM: Robin St TO: 30Mtrs Past House No 55	COFFS HARBOUR	hours	300	
· · ·					
236869 CORAMBA RD (451.4m)	FROM: Robin St TO: 30Mtrs Past House No 55	COFFS HARBOUR	m	150	
236869 CORAMBA RD (451.4m)	FROM: Robin St TO: 30Mtrs Past House No 55	COFFS HARBOUR	hours	300	
237142 KORFF ST (32.9m)	FROM: Korff St Lane TO: Down To The Bridge	COFFS HARBOUR	item	150	
236871 GUNDAGAI ST/SCARBA S (384.4	· · · · · · · · · · · · · · · · · · ·	COFFS HARBOUR	m2	900	
•					
380479 MARCIA STREET (224m)	MARCIA STREET	COFFS HARBOUR	hours	300	
236567 PACIFIC HWY (20.4m)	FROM: Crn Of HWY TO: Cnr Of Mastracolas Rd	COFFS HARBOUR	m2	150	
237349 PACIFIC HWY (157.2m)	FROM: Turning Lane Into Homebse TO: Crn Of Mastracol	COFFS HARBOUR	m2	900	
237349 PACIFIC HWY (157.2m)	FROM: Turning Lane Into Homebse TO: Crn Of Mastracol		m2	750	
· · · ·		COFFS HARBOUR	m2	4,200	100,000
337173 PACIFIC HWY (235.4m)		NUUGARII CTIOC	1112	4,200	100,000

337173 PACIFIC HWY (235.4m)		COFFS HARBOUR	m2	7,500
337173 PACIFIC HWY (235.4m)		COFFS HARBOUR	m2	1,500
337173 PACIFIC HWY (235.4m)		COFFS HARBOUR	m2	600
237348 TALOUMBI RD (58.3m)	FROM: House No 92 Driveway TO: House No 94 Drivewa		m2	300
237114 MYUNA PL (158m)	FROM: End Of Namoi Place TO: Next To House No 18 Hu	COFFS HARBOUR	m2	1,200
237345 BRAY ST (75.5m)	FROM: Michelle CI TO: To Katherine CI	COFFS HARBOUR	hours	150
237345 BRAY ST (75.5m)	FROM: Michelle CI TO: To Katherine CI	COFFS HARBOUR	m	150
236794 BRAY ST (77.7m)	FROM: Katherine Cl TO: To Frederrick St	COFFS HARBOUR	m2	750
236794 BRAY ST (77.7m)	FROM: Katherine Cl TO: To Frederrick St	COFFS HARBOUR	hours	150
236928 BRAY ST (134m)	FROM: Opp Side Of No 50 TO: Opp Side Of No 40	COFFS HARBOUR	m2	300
236928 BRAY ST (134m)	FROM: Opp Side Of No 50 TO: Opp Side Of No 40	COFFS HARBOUR	m2	300
236928 BRAY ST (134m)	FROM: Opp Side Of No 50 TO: Opp Side Of No 40	COFFS HARBOUR	m2	300
236318 BRAY ST (135.3m)	FROM: 15 Mtrs Pass Bridge West TO: Opp Side Of No 40		m2	750 300
236318 BRAY ST (135.3m) 103637 PERRY DRIVE (169.3m)	FROM: 15 Mtrs Pass Bridge West TO: Opp Side Of No 40 FROM: At Play Ground TO: Next To 52 Mackay Rd	COFFS HARBOUR	m2 item	300 150
236898 BRAY ST (180.2m)	FROM: Peter Cl TO: Hooson St	COFFS HARBOUR	m m	150
236427 HOGBIN DR (381.2m)	FROM: Crn Of Barcoo Court TO: Start Of Football Oval	TOORMINA	hours	600
236427 HOGBIN DR (381.2m)	FROM: Crn Of Barcoo Court TO: Start Of Football Oval	TOORMINA	hours	150
236650 PACIFIC ST (905.1m)	FROM: Crn Of Coral St TO: House No 95	CORINDI BEACH	metres	180
237090 HOWARD ST (771.9m)	FROM: End Of Howard Near Sewage Work TO: End In Ca		m2	15,000
237229 JORDAN ESP (316.1m)	FROM: End Of Loop Near Sun Dial TO: Head North Towar	COFFS HARBOUR	m2	150
237224 JORDAN ESP (563.1m)	FROM: 20Mtrs South Of Sun Dial TO: Boat Ramp Car Parl	COFFS HARBOUR	m2	750
237230 JORDAN ESP (200.9m)	FROM: From Last Shelter North TO: To Start Of Jetty	COFFS HARBOUR	m	600
237104 ORLANDO ST (726.5m)	FROM: From Bridge Under Train Track TO: Along Beach T	COFFS HARBOUR	m2	600
236817 HOGBIN DR NORTH (215.1m)	FROM: 200 Mtrs North Of Roundabout TO: Crn Of Prince	COFFS HARBOUR	m2	3,000
236578 HOGBIN DR NORTH (113.8m)	FROM: Crn Of Boultwood St Head North TO: 40Mtrs Shor		m2	7,500
237376 HOGBIN DR NORTH (124.4m)	FROM: Prince St Roundabout Head North TO: Crn Of Bou		m2	600
237405 HOGBIN DR NORTH (476.2m)	FROM: 90Mtrs From Park Beach Rd Roundabout TO: Hea		m2	150
237405 HOGBIN DR NORTH (476.2m)	FROM: 90Mtrs From Park Beach Rd Roundabout TO: Hea		m2	150
237405 HOGBIN DR NORTH (476.2m)	FROM: 90Mtrs From Park Beach Rd Roundabout TO: Hea		m2	150
•	nFROM: End Of Colombus Crt. TO: 177Mtrs. Into ParkTowa		m2	750 750
·	nFROM: End Of Colombus Crt TO: 177Mtrs Into ParkTowa nFROM: End Of Colombus Crt TO: 177Mtrs Into ParkTowa		m2 m2	750 150
237407 PARK BEACH RD (391.4m)	FROM: House No 71 TO: Plaza Entrance Eastern side	COFFS HARBOUR	m2	300
236571 PARK BEACH RD (183.5m)	FROM: Crn Of HWY North Side TO: Plaza Entrance	COFFS HARBOUR	m2	150
236571 PARK BEACH RD (183.5m)	FROM: Crn Of HWY North Side TO: Plaza Entrance	COFFS HARBOUR	m2	300
237221 PARK BEACH RD (32.9m)	FROM: East Side Of Walter Morris Cl. TO: Crn Of Roundab		m2	450
237407 PARK BEACH RD (391.4m)	FROM: House No 71 TO: Plaza Entrance Eastern side	COFFS HARBOUR	m2	300
237407 PARK BEACH RD (391.4m)	FROM: House No 71 TO: Plaza Entrance Eastern side	COFFS HARBOUR	m2	1,200
237407 PARK BEACH RD (391.4m)	FROM: House No 71 TO: Plaza Entrance Eastern side	COFFS HARBOUR	m2	450
237407 PARK BEACH RD (391.4m)	FROM: House No 71 TO: Plaza Entrance Eastern side	COFFS HARBOUR	m2	300
237407 PARK BEACH RD (391.4m)	FROM: House No 71 TO: Plaza Entrance Eastern side	COFFS HARBOUR	m2	600
237407 PARK BEACH RD (391.4m)	FROM: House No 71 TO: Plaza Entrance Eastern side	COFFS HARBOUR	m2	1,200
237407 PARK BEACH RD (391.4m)	FROM: House No 71 TO: Plaza Entrance Eastern side	COFFS HARBOUR	m2	300
237407 PARK BEACH RD (391.4m)	FROM: House No 71 TO: Plaza Entrance Eastern side	COFFS HARBOUR	m2	300
237412 PARK BEACH RD (235.2m)	FROM: House No 103 TO: West To Northside Shopping C		m2	300
237412 PARK BEACH RD (235.2m) 236952 WEST HIGHT ST (148.3m)	FROM: House No 103 TO: West To Northside Shopping C FROM: Crn Of Gundagai Place TO: Crn Of Murdock St	COFFS HARBOUR	m2 m2	300 600
236953 WEST HIGHT ST (146.5III)	FROM: Crn Of Gundagai Place TO: House No 33	COFFS HARBOUR	m2	750
237049 ELBOW ST (46.9m)	FROM: House No 100 TO: House no 100	COFFS HARBOUR	m2	3,000
237236 OCEAN PDE (242.1m)	FROM: Crn Of Surf Club Road Entrance TO: Head North 2		m2	600
237111 OCEAN PDE (351.6m)	FROM: Surf Club Road Entrance TO: To Car Park Eastern		m2	750
236320 ORLANDO ST (93.5m)	FROM: Crn Of Mildura St TO: House No 15	COFFS HARBOUR	m2	150
236776 THOMPSONS RD (369.3m)	FROM: Crn Of Fairway Place TO: Crn Of Raleigh St	COFFS HARBOUR	m2	300
236776 THOMPSONS RD (369.3m)	FROM: Crn Of Fairway Place TO: Crn Of Raleigh St	COFFS HARBOUR	m	150
237422 THOMPSONS RD (188.7m)	FROM: House No 46 TO: Crn Of Fairway Place	COFFS HARBOUR	m2	300
237193 THOMPSONS RD (106.1m)	FROM: Crn Of Aubrey Crs TO: Crn Of Redwood St	COFFS HARBOUR	m2	150
236588 HARBOUR DR (60.5m)	FROM: Moore St TO: Nile St Lane	COFFS HARBOUR	m2	600
236961 BENT ST (25.6m)	FROM: Starts At House No 20 TO: Outside House No 20		m2	900
236745 VICTORIA ST (231.6m)	FROM: House No 54 TO: House No 76	COFFS HARBOUR	m2	1,200
236885 VICTORIA ST (220m)	FROM: Crn Of Dibbs St TO: Crn Of Boambee St	COFFS HARBOUR	m2	750
236585 HARBOUR DR (259.8m)	FROM: Dibbs St. TO: Boambee St	COFFS HARBOUR	m2	225
237097 HIGH ST (63.1m) 236751 CURACOA ST (98.8m)	FROM: Crn Of Hogbin Dr TO: Crn Of Barrie St Northern S FROM: Harbour Dr TO: House No 19	COFFS HARBOUR	m2 m2	150 750
337154 ALBANY ST (210.7m)	TROW. Halbour Di To. House No 17	COFFS HARBOUR	m2	750
236763 EARL ST (118.5m)	FROM: Bovnille St TO: Avenve St Western Side	COFFS HARBOUR	m2	300
236754 EARL ST (115.2m)	FROM: Albany St TO: Bonville St Western Side	COFFS HARBOUR	m2	750
236754 EARL ST (115.2m)	FROM: Albany St TO: Bonville St Western Side	COFFS HARBOUR	m2	1,350
236759 GORDON ST (113.6m)	FROM: Bonville St TO: Southern Side Of Church CarPark		m2	150
237374 ALBANY ST (158m)	FROM: 63 Albany TO: Corner of Earl	COFFS HARBOUR	m2	900
236762 MARKET ST (112.3m)	FROM: Crn Of Albany St Eastern Side TO: Crn Of Little St	COFFS HARBOUR	m	300
236762 MARKET ST (112.3m)	FROM: Crn Of Albany St Eastern Side TO: Crn Of Little St	COFFS HARBOUR	m2	900
236764 GRAFTON ST (255m)	FROM: Albany St TO: Market St	COFFS HARBOUR	m2	750
236761 DALLEY ST (94.5m)	FROM: Albany St TO: Little St East Side	COFFS HARBOUR	m	150

236761 DALLEY ST (94.5m)						
22/7/1 DALLEY CT (04 E)	FROM: Albany St TO: Little St East Side	COFFS HARBOUR	m2	450		
236761 DALLEY ST (94.5m)	FROM: Albany St TO: Little St East Side	COFFS HARBOUR	m	150		
236451 SAWTELL RD (285.7m)	FROM: Crn Of Wirrabilla Dr TO: Crn Of Toormina Rd	TOORMINA	m2	300		
337167 BORONIA ST (177.1m)		SAWTELL	m2	300		
	FDOM T F' . A . TO F' . L					
237380 FIRST AVE (165m)	FROM: Twenty First Ave TO: Eighteenth Ave	SAWTELL	m2	750		
337162 ELEVENTH AVE (78.1m)		SAWTELL	m2	300		
236470 ELIZABETH ST (387.9m)	FROM: Eleventh Ave TO: Second Ave Eastern side	SAWTELL	m2	150		
236356 ALEXANDRA CRT (94.9m)	FROM: 5A Alexandra Crt TO: 26 Bangalow Terrace	SAWTELL	metres	150		
	· ·					
236411 AMAROO/JEMALONG (106.2m)	FROM: 35 Amaroo Cr TO: 25 Jemalong Crt	TOORMINA	m2	300		
236411 AMAROO/JEMALONG (106.2m)	FROM: 35 Amaroo Cr TO: 25 Jemalong Crt	TOORMINA	m2	300		
236412 JEMALONG/KINTORIE (109.2m)	FROM: Next To House 30 Jemalong TO: Next To 17 Kinto	TOORMINA	m2	300		
236414 MIRROOLA CRES (39.3m)	FROM: Next To House No 24 TO: Into The Res	TOORMINA	m2	450		
236343 ANDERSON ST (224.7m)	FROM: Hobbs Cr South side TO: To Hobbs Cr South side		metres	150		
236333 HOBBS CR (196.6m)	FROM: Crn Of Graff Ave TO: House No 44	TOORMINA	metres	150		
236345 HULBERTS LN (156.9m)	FROM: Next To House No 2 Tait Close TO: Next To House	e TOORMINA	metres	150		
237087 DEWS AVE (209.1m)	FROM: Next To House No 59 TO: Into Res Ends Near Pre		m2	1,200		
237087 DEWS AVE (209.1m)	FROM: Next To House No 59 TO: Into Res Ends Near Pre	STOORMINA	m2	600		
236367 FRIENDSHIP CL (109.7m)	FROM: Next To House No 7 TO: House No 8 Soren Larser	n BOAMBEE EAST	m2	750		
236371 EGRET CL (75.4m)	FROM: Next To House No 10 TO: Next To House No 26 H	BOAMBEE EAST	metres	150		
236373 SUNRISE DR (249.3m)	FROM: Next To House No 38 TO: Head Toward Water To		hours	150		
236374 WOODSWALLOW CL (72.1m)	FROM: House No 14 TO: House No 16 Kookaburra Close	BOAMBEE EAST	m2	750		
236374 WOODSWALLOW CL (72.1m)	FROM: House No 14 TO: House No 16 Kookaburra Close	BOAMBEE EAST	m2	900		
236374 WOODSWALLOW CL (72.1m)	FROM: House No 14 TO: House No 16 Kookaburra Close	BOAMBEE EAST	m2	1,200		
236374 WOODSWALLOW CL (72.1m)	FROM: House No 14 TO: House No 16 Kookaburra Close		m2	1,500		
236641 WORLAND DR (390.9m)	FROM: House No 25 TO: Crn Of Lambert Rd	BOAMBEE EAST	m2	150		
236380 CORDWELL GROVE (68.1m)	FROM: Next To House No 18 TO: Into The Res	BOAMBEE EAST	m2	300		
236378 JABIRU CT (176.4m)	FROM: Next To House No 11 TO: House No 17 Kestrel Pla	aBOAMBEE EAST	m2	900		
236377 NIGHTJAR PL (65m)	FROM: Next To House No 6 TO: Next To House No 5 Pitta		m2	600		
236377 NIGHTJAR PL (65m)	FROM: Next To House No 6 TO: Next To House No 5 Pitts		m2	750		
236384 WHIPBIRD PL (76.9m)	FROM: Next To House No 5 TO: House No 39 Wedgetail	CBOAMBEE EAST	m2	900		
236384 WHIPBIRD PL (76.9m)	FROM: Next To House No 5 TO: House No 39 Wedgetail	CBOAMBEE EAST	m2	750		
337140 LILLY PILLY TCE (43.5m)		BOAMBEE EAST	m2	750		
	FROM N. I.T. N. O. O. C. A. TO II. N. (III.					
236402 CORRIGAN/ HESKETT (79.2m)	FROM: Next To No 24 Corrigan Ave TO: House No 6 Hes	SI TOORMINA	m2	300		
236401 BARDSLEY/ MAKINSON (89.3m)	FROM: Bardsley St opp No 10 TO: Makinson Cl next to No	TOORMINA	m2	300		
236398 KINCHELA AVE (40.5m)	FROM: House No 35 TO: Into The Res	TOORMINA	m2	300		
236459 DUNLOP DR (380.2m)	FROM: House No 11 TO: House No 37 The Whole Loop	BOAMBEE EAST	m2	300		
	•					
236657 BRUCE KING DR (418.1m)	FROM: Linden Ave TO: Community Village	BOAMBEE EAST	metres	150		
236657 BRUCE KING DR (418.1m)	FROM: Linden Ave TO: Community Village	BOAMBEE EAST	metres	150		
236836 LADY BELMORE DR-PATH (122.)	3 FROM: Beside House No 40 TO: Into Res Past Dam To Ki	cTOORMINA	m2	750		
236659 LADY BELMORE DR (333.8m)	FROM: House No 51 TO: Crn Of Linden Ave	BOAMBEE EAST	metres	150		
236385 SILVEREYE CL (74.6m)	FROM: Next To House No 20 TO: Next To House No 12 L		m2	600		
236385 SILVEREYE CL (74.6m)	FROM: Next To House No 20 TO: Next To House No 12 L	(BOAMBEE EAST	m2	600		
236385 SILVEREYE CL (74.6m) 236383 BRONZEWING PL (83.6m)	FROM: Next To House No 20 TO: Next To House No 12 L FROM: Bronzewing PI No 7 TO: Wedgetail Cr No 10	BOAMBEE EAST	m2 m2	600 900		
236383 BRONZEWING PL (83.6m)	FROM: Bronzewing PI No 7 TO: Wedgetail Cr No 10	BOAMBEE EAST	m2	900		
236383 BRONZEWING PL (83.6m) 236383 BRONZEWING PL (83.6m)	FROM: Bronzewing PI No 7 TO: Wedgetail Cr No 10 FROM: Bronzewing PI No 7 TO: Wedgetail Cr No 10	BOAMBEE EAST BOAMBEE EAST	m2 m2	900 750		
236383 BRONZEWING PL (83.6m)	FROM: Bronzewing PI No 7 TO: Wedgetail Cr No 10	BOAMBEE EAST BOAMBEE EAST BOAMBEE EAST	m2	900 750 750		
236383 BRONZEWING PL (83.6m) 236383 BRONZEWING PL (83.6m)	FROM: Bronzewing PI No 7 TO: Wedgetail Cr No 10 FROM: Bronzewing PI No 7 TO: Wedgetail Cr No 10	BOAMBEE EAST BOAMBEE EAST	m2 m2	900 750		
236383 BRONZEWING PL (83.6m) 236383 BRONZEWING PL (83.6m) 236383 BRONZEWING PL (83.6m)	FROM: Bronzewing PI No 7 TO: Wedgetail Cr No 10 FROM: Bronzewing PI No 7 TO: Wedgetail Cr No 10 FROM: Bronzewing PI No 7 TO: Wedgetail Cr No 10	BOAMBEE EAST BOAMBEE EAST BOAMBEE EAST	m2 m2 m2	900 750 750		
236383 BRONZEWING PL (83.6m) 236383 BRONZEWING PL (83.6m) 236383 BRONZEWING PL (83.6m) 236351 EUNGELLA ST (94.9m) 236351 EUNGELLA ST (94.9m)	FROM: Bronzewing PI No 7 TO: Wedgetail Cr No 10 FROM: Bronzewing PI No 7 TO: Wedgetail Cr No 10 FROM: Bronzewing PI No 7 TO: Wedgetail Cr No 10 FROM: House No 6 TO: House No 12 FROM: House No 6 TO: House No 12	BOAMBEE EAST BOAMBEE EAST BOAMBEE EAST TOORMINA TOORMINA	m2 m2 m2 m2 metres	900 750 750 750 150		
236383 BRONZEWING PL (83.6m) 236383 BRONZEWING PL (83.6m) 236383 BRONZEWING PL (83.6m) 236351 EUNGELLA ST (94.9m) 236351 EUNGELLA ST (94.9m) 103613 JANE CIRCUIT (323.2m)	FROM: Bronzewing PI No 7 TO: Wedgetail Cr No 10 FROM: Bronzewing PI No 7 TO: Wedgetail Cr No 10 FROM: Bronzewing PI No 7 TO: Wedgetail Cr No 10 FROM: House No 6 TO: House No 12 FROM: House No 6 TO: House No 12 FROM: 50Mtr Off Cavanba Rd TO: Next To House No 17	BOAMBEE EAST BOAMBEE EAST BOAMBEE EAST TOORMINA TOORMINA	m2 m2 m2 m2 metres m2	900 750 750 750 150		
236383 BRONZEWING PL (83.6m) 236383 BRONZEWING PL (83.6m) 236383 BRONZEWING PL (83.6m) 236351 EUNGELLA ST (94.9m) 236351 EUNGELLA ST (94.9m) 103613 JANE CIRCUIT (323.2m) 103613 JANE CIRCUIT (323.2m)	FROM: Bronzewing PI No 7 TO: Wedgetail Cr No 10 FROM: Bronzewing PI No 7 TO: Wedgetail Cr No 10 FROM: Bronzewing PI No 7 TO: Wedgetail Cr No 10 FROM: House No 6 TO: House No 12 FROM: House No 6 TO: House No 12 FROM: 50Mtr Off Cavanba Rd TO: Next To House No 17 FROM: 50Mtr Off Cavanba Rd TO: Next To House No 17	BOAMBEE EAST BOAMBEE EAST BOAMBEE EAST TOORMINA TOORMINA .TOORMINA	m2 m2 m2 m2 metres m2 metres	900 750 750 750 150 150		
236383 BRONZEWING PL (83.6m) 236383 BRONZEWING PL (83.6m) 236383 BRONZEWING PL (83.6m) 236351 EUNGELLA ST (94.9m) 236351 EUNGELLA ST (94.9m) 103613 JANE CIRCUIT (323.2m)	FROM: Bronzewing PI No 7 TO: Wedgetail Cr No 10 FROM: Bronzewing PI No 7 TO: Wedgetail Cr No 10 FROM: Bronzewing PI No 7 TO: Wedgetail Cr No 10 FROM: House No 6 TO: House No 12 FROM: House No 6 TO: House No 12 FROM: 50Mtr Off Cavanba Rd TO: Next To House No 17	BOAMBEE EAST BOAMBEE EAST BOAMBEE EAST TOORMINA TOORMINA .TOORMINA	m2 m2 m2 m2 metres m2	900 750 750 750 150		
236383 BRONZEWING PL (83.6m) 236383 BRONZEWING PL (83.6m) 236383 BRONZEWING PL (83.6m) 236351 EUNGELLA ST (94.9m) 236351 EUNGELLA ST (94.9m) 103613 JANE CIRCUIT (323.2m) 103613 JANE CIRCUIT (323.2m)	FROM: Bronzewing PI No 7 TO: Wedgetail Cr No 10 FROM: Bronzewing PI No 7 TO: Wedgetail Cr No 10 FROM: Bronzewing PI No 7 TO: Wedgetail Cr No 10 FROM: House No 6 TO: House No 12 FROM: House No 6 TO: House No 12 FROM: 50Mtr Off Cavanba Rd TO: Next To House No 17 FROM: 50Mtr Off Cavanba Rd TO: Next To House No 17	BOAMBEE EAST BOAMBEE EAST BOAMBEE EAST TOORMINA TOORMINA .TOORMINA .TOORMINA	m2 m2 m2 m2 metres m2 metres	900 750 750 750 150 150		
236383 BRONZEWING PL (83.6m) 236383 BRONZEWING PL (83.6m) 236383 BRONZEWING PL (83.6m) 236351 EUNGELLA ST (94.9m) 236351 EUNGELLA ST (94.9m) 103613 JANE CIRCUIT (323.2m) 103613 JANE CIRCUIT (323.2m) 237170 AMAROO CR (419.5m)	FROM: Bronzewing PI No 7 TO: Wedgetail Cr No 10 FROM: Bronzewing PI No 7 TO: Wedgetail Cr No 10 FROM: Bronzewing PI No 7 TO: Wedgetail Cr No 10 FROM: House No 6 TO: House No 12 FROM: House No 6 TO: House No 12 FROM: 50Mtr Off Cavanba Rd TO: Next To House No 17 FROM: 50Mtr Off Cavanba Rd TO: Next To House No 17 FROM: 50M Down Nariah Northside TO: 420m In Res rea	BOAMBEE EAST BOAMBEE EAST BOAMBEE EAST TOORMINA TOORMINA .TOORMINA it TOORMINA it TOORMINA	m2 m2 m2 m2 metres m2 metres m2	900 750 750 750 150 150 150 300		
236383 BRONZEWING PL (83.6m) 236383 BRONZEWING PL (83.6m) 236383 BRONZEWING PL (83.6m) 236351 EUNGELLA ST (94.9m) 236351 EUNGELLA ST (94.9m) 103613 JANE CIRCUIT (323.2m) 103613 JANE CIRCUIT (323.2m) 237170 AMAROO CR (419.5m) 237170 AMAROO CR (419.5m) 237170 AMAROO CR (419.5m)	FROM: Bronzewing PI No 7 TO: Wedgetail Cr No 10 FROM: Bronzewing PI No 7 TO: Wedgetail Cr No 10 FROM: Bronzewing PI No 7 TO: Wedgetail Cr No 10 FROM: House No 6 TO: House No 12 FROM: House No 6 TO: House No 12 FROM: 50Mtr Off Cavanba Rd TO: Next To House No 17 FROM: 50Mtr Off Cavanba Rd TO: Next To House No 17 FROM: 50M Down Nariah Northside TO: 420m In Res rea FROM: 50M Down Nariah Northside TO: 420m In Res rea FROM: 50M Down Nariah Northside TO: 420m In Res rea FROM: 50M Down Nariah Northside TO: 420m In Res rea	BOAMBEE EAST BOAMBEE EAST TOORMINA TOORMINA .TOORMINA .TOORMINA it TOORMINA it TOORMINA it TOORMINA	m2 m2 m2 m2 metres m2 metres m2 metres m2 metres	900 750 750 750 150 150 150 300 150		
236383 BRONZEWING PL (83.6m) 236383 BRONZEWING PL (83.6m) 236383 BRONZEWING PL (83.6m) 236351 EUNGELLA ST (94.9m) 236351 EUNGELLA ST (94.9m) 103613 JANE CIRCUIT (323.2m) 103613 JANE CIRCUIT (323.2m) 237170 AMAROO CR (419.5m) 237170 AMAROO CR (419.5m) 237170 AMAROO CR (419.5m) 236914 TOORMINA RD (93.6m)	FROM: Bronzewing PI No 7 TO: Wedgetail Cr No 10 FROM: Bronzewing PI No 7 TO: Wedgetail Cr No 10 FROM: Bronzewing PI No 7 TO: Wedgetail Cr No 10 FROM: House No 6 TO: House No 12 FROM: House No 6 TO: House No 12 FROM: 50Mtr Off Cavanba Rd TO: Next To House No 17 FROM: 50Mtr Off Cavanba Rd TO: Next To House No 17 FROM: 50M Down Nariah Northside TO: 420m In Res rea FROM: 50M Down Nariah Northside TO: 420m In Res rea FROM: 50M Down Nariah Northside TO: 420m In Res rea FROM: 50M Down Nariah Northside TO: 420m In Res rea FROM: 50M Down Nariah Northside TO: 420m In Res rea FROM: Crn Of Bangalee Crs TO: Crn Of Amaroo Crs	BOAMBEE EAST BOAMBEE EAST TOORMINA TOORMINA .TOORMINA .TOORMINA it TOORMINA it TOORMINA it TOORMINA it TOORMINA TOORMINA	m2 m2 m2 m2 metres m2 metres m2 metres metres m2tres	900 750 750 750 150 150 150 300 150 150 750		
236383 BRONZEWING PL (83.6m) 236383 BRONZEWING PL (83.6m) 236383 BRONZEWING PL (83.6m) 236351 EUNGELLA ST (94.9m) 236351 EUNGELLA ST (94.9m) 103613 JANE CIRCUIT (323.2m) 103613 JANE CIRCUIT (323.2m) 237170 AMAROO CR (419.5m) 237170 AMAROO CR (419.5m) 237170 AMAROO CR (419.5m) 236914 TOORMINA RD (93.6m) 237403 AMAROO CR (395.5m)	FROM: Bronzewing PI No 7 TO: Wedgetail Cr No 10 FROM: Bronzewing PI No 7 TO: Wedgetail Cr No 10 FROM: Bronzewing PI No 7 TO: Wedgetail Cr No 10 FROM: Bronzewing PI No 7 TO: Wedgetail Cr No 10 FROM: House No 6 TO: House No 12 FROM: House No 6 TO: House No 12 FROM: 50Mtr Off Cavanba Rd TO: Next To House No 17 FROM: 50Mtr Off Cavanba Rd TO: Next To House No 17 FROM: 50M Down Nariah Northside TO: 420m In Res rea FROM: 50M Down Nariah Northside TO: 420m In Res rea FROM: 50M Down Nariah Northside TO: 420m In Res rea FROM: Crn Of Bangalee Crs TO: Crn Of Amaroo Crs FROM: Nariah Cr TO: To Toormina Rd	BOAMBEE EAST BOAMBEE EAST TOORMINA TOORMINA .TOORMINA iTOORMINA iTOORMINA iTOORMINA iTOORMINA iTOORMINA TOORMINA TOORMINA TOORMINA TOORMINA	m2 m2 m2 m2 metres m2 metres m2 metres m2 metres	900 750 750 750 150 150 150 300 150		
236383 BRONZEWING PL (83.6m) 236383 BRONZEWING PL (83.6m) 236383 BRONZEWING PL (83.6m) 236351 EUNGELLA ST (94.9m) 236351 EUNGELLA ST (94.9m) 103613 JANE CIRCUIT (323.2m) 103613 JANE CIRCUIT (323.2m) 237170 AMAROO CR (419.5m) 237170 AMAROO CR (419.5m) 237170 AMAROO CR (419.5m) 236914 TOORMINA RD (93.6m)	FROM: Bronzewing PI No 7 TO: Wedgetail Cr No 10 FROM: Bronzewing PI No 7 TO: Wedgetail Cr No 10 FROM: Bronzewing PI No 7 TO: Wedgetail Cr No 10 FROM: House No 6 TO: House No 12 FROM: House No 6 TO: House No 12 FROM: 50Mtr Off Cavanba Rd TO: Next To House No 17 FROM: 50Mtr Off Cavanba Rd TO: Next To House No 17 FROM: 50M Down Nariah Northside TO: 420m In Res rea FROM: 50M Down Nariah Northside TO: 420m In Res rea FROM: 50M Down Nariah Northside TO: 420m In Res rea FROM: 50M Down Nariah Northside TO: 420m In Res rea FROM: 50M Down Nariah Northside TO: 420m In Res rea FROM: Crn Of Bangalee Crs TO: Crn Of Amaroo Crs	BOAMBEE EAST BOAMBEE EAST TOORMINA TOORMINA .TOORMINA .TOORMINA it TOORMINA it TOORMINA it TOORMINA it TOORMINA TOORMINA	m2 m2 m2 m2 metres m2 metres m2 metres metres m2tres	900 750 750 750 150 150 150 300 150 150 750		
236383 BRONZEWING PL (83.6m) 236383 BRONZEWING PL (83.6m) 236383 BRONZEWING PL (83.6m) 236351 EUNGELLA ST (94.9m) 236351 EUNGELLA ST (94.9m) 103613 JANE CIRCUIT (323.2m) 103613 JANE CIRCUIT (323.2m) 237170 AMAROO CR (419.5m) 237170 AMAROO CR (419.5m) 237170 AMAROO CR (419.5m) 236914 TOORMINA RD (93.6m) 237403 AMAROO CR (395.5m)	FROM: Bronzewing PI No 7 TO: Wedgetail Cr No 10 FROM: Bronzewing PI No 7 TO: Wedgetail Cr No 10 FROM: Bronzewing PI No 7 TO: Wedgetail Cr No 10 FROM: Bronzewing PI No 7 TO: Wedgetail Cr No 10 FROM: House No 6 TO: House No 12 FROM: House No 6 TO: House No 12 FROM: 50Mtr Off Cavanba Rd TO: Next To House No 17 FROM: 50Mtr Off Cavanba Rd TO: Next To House No 17 FROM: 50M Down Nariah Northside TO: 420m In Res rea FROM: 50M Down Nariah Northside TO: 420m In Res rea FROM: 50M Down Nariah Northside TO: 420m In Res rea FROM: Crn Of Bangalee Crs TO: Crn Of Amaroo Crs FROM: Nariah Cr TO: To Toormina Rd	BOAMBEE EAST BOAMBEE EAST TOORMINA TOORMINA .TOORMINA iTOORMINA iTOORMINA iTOORMINA iTOORMINA iTOORMINA TOORMINA TOORMINA TOORMINA TOORMINA	m2 m2 m2 m2 metres m2 metres m2 metres metres m2 metres	900 750 750 750 150 150 150 300 150 750 150		
236383 BRONZEWING PL (83.6m) 236383 BRONZEWING PL (83.6m) 236383 BRONZEWING PL (83.6m) 236351 EUNGELLA ST (94.9m) 103613 JANE CIRCUIT (323.2m) 103613 JANE CIRCUIT (323.2m) 237170 AMAROO CR (419.5m) 237170 AMAROO CR (419.5m) 237170 AMAROO CR (419.5m) 237170 AMAROO CR (419.5m) 236914 TOORMINA RD (93.6m) 237403 AMAROO CR (395.5m) 236410 BANGALEE CR (275.2m) 236913 TOORMINA RD (107.2m)	FROM: Bronzewing PI No 7 TO: Wedgetail Cr No 10 FROM: Bronzewing PI No 7 TO: Wedgetail Cr No 10 FROM: Bronzewing PI No 7 TO: Wedgetail Cr No 10 FROM: Bronzewing PI No 7 TO: Wedgetail Cr No 10 FROM: House No 6 TO: House No 12 FROM: House No 6 TO: House No 12 FROM: 50Mtr Off Cavanba Rd TO: Next To House No 17 FROM: 50Mtr Off Cavanba Rd TO: Next To House No 17 FROM: 50M Down Nariah Northside TO: 420m In Res rea FROM: 50M Down Nariah Northside TO: 420m In Res rea FROM: 50M Down Nariah Northside TO: 420m In Res rea FROM: 50M Down Nariah Northside TO: 420m In Res rea FROM: Crn Of Bangalee Crs TO: Crn Of Amaroo Crs FROM: Nariah Cr TO: To Toormina Rd FROM: Roby PI TO: To Toormina Rd FROM: Crn Of Coorabin Crs TO: Crn Of Bangalee Crs	BOAMBEE EAST BOAMBEE EAST TOORMINA	m2 m2 m2 m2 metres m2 metres m2 metres m2 metres m2 metres metres m2 metres	900 750 750 750 150 150 150 300 150 750 150 150		
236383 BRONZEWING PL (83.6m) 236383 BRONZEWING PL (83.6m) 236383 BRONZEWING PL (83.6m) 236351 EUNGELLA ST (94.9m) 236351 EUNGELLA ST (94.9m) 103613 JANE CIRCUIT (323.2m) 103613 JANE CIRCUIT (323.2m) 237170 AMAROO CR (419.5m) 237170 AMAROO CR (419.5m) 237170 AMAROO CR (419.5m) 237170 AMAROO CR (419.5m) 236914 TOORMINA RD (93.6m) 237403 AMAROO CR (395.5m) 236410 BANGALEE CR (275.2m) 236913 TOORMINA RD (107.2m) 236916 TOORMINA RD (192.9m)	FROM: Bronzewing PI No 7 TO: Wedgetail Cr No 10 FROM: Bronzewing PI No 7 TO: Wedgetail Cr No 10 FROM: Bronzewing PI No 7 TO: Wedgetail Cr No 10 FROM: Bronzewing PI No 7 TO: Wedgetail Cr No 10 FROM: House No 6 TO: House No 12 FROM: House No 6 TO: House No 12 FROM: 50Mtr Off Cavanba Rd TO: Next To House No 17 FROM: 50Mtr Off Cavanba Rd TO: Next To House No 17 FROM: 50M Down Nariah Northside TO: 420m In Res rea FROM: 50M Down Nariah Northside TO: 420m In Res rea FROM: 50M Down Nariah Northside TO: 420m In Res rea FROM: Crn Of Bangalee Crs TO: Crn Of Amaroo Crs FROM: Nariah Cr TO: To Toormina Rd FROM: Roby PI TO: To Toormina Rd FROM: Crn Of Coorabin Crs TO: Crn Of Bangalee Crs FROM: Crn Of Minorie Dr TO: Opp House No 14	BOAMBEE EAST BOAMBEE EAST TOORMINA	m2 m2 m2 metres m2 metres m2 metres m2 metres m2 metres metres metres metres metres	900 750 750 750 150 150 150 150 750 150 150 150 150		
236383 BRONZEWING PL (83.6m) 236383 BRONZEWING PL (83.6m) 236383 BRONZEWING PL (83.6m) 236351 EUNGELLA ST (94.9m) 236351 EUNGELLA ST (94.9m) 103613 JANE CIRCUIT (323.2m) 103613 JANE CIRCUIT (323.2m) 237170 AMAROO CR (419.5m) 237170 AMAROO CR (419.5m) 237170 AMAROO CR (419.5m) 236914 TOORMINA RD (93.6m) 237403 AMAROO CR (395.5m) 236410 BANGALEE CR (275.2m) 236913 TOORMINA RD (107.2m) 236916 TOORMINA RD (192.9m) 237398 TOORMINA RD (836.1m)	FROM: Bronzewing PI No 7 TO: Wedgetail Cr No 10 FROM: Bronzewing PI No 7 TO: Wedgetail Cr No 10 FROM: Bronzewing PI No 7 TO: Wedgetail Cr No 10 FROM: Bronzewing PI No 7 TO: Wedgetail Cr No 10 FROM: House No 6 TO: House No 12 FROM: House No 6 TO: House No 12 FROM: 50Mtr Off Cavanba Rd TO: Next To House No 17 FROM: 50Mtr Off Cavanba Rd TO: Next To House No 17 FROM: 50M Down Nariah Northside TO: 420m In Res rea FROM: 50M Down Nariah Northside TO: 420m In Res rea FROM: 50M Down Nariah Northside TO: 420m In Res rea FROM: Crn Of Bangalee Crs TO: Crn Of Amaroo Crs FROM: Nariah Cr TO: To Toormina Rd FROM: Crn Of Coorabin Crs TO: Crn Of Bangalee Crs FROM: Crn Of Minorie Dr TO: Opp House No 14 FROM: Crn Of Linden Ave TO: 15Mtrs South Of House No	BOAMBEE EAST BOAMBEE EAST BOAMBEE EAST TOORMINA	m2 m2 m2 m2 metres m2 metres m2 metres m2 metres metres m2 metres m2 metres metres m2 metres metres m2 metres metres metres metres metres metres metres	900 750 750 750 150 150 150 300 150 750 150 150 150 150 300		
236383 BRONZEWING PL (83.6m) 236383 BRONZEWING PL (83.6m) 236383 BRONZEWING PL (83.6m) 236351 EUNGELLA ST (94.9m) 236351 EUNGELLA ST (94.9m) 103613 JANE CIRCUIT (323.2m) 103613 JANE CIRCUIT (323.2m) 237170 AMAROO CR (419.5m) 237170 AMAROO CR (419.5m) 237170 AMAROO CR (419.5m) 237170 AMAROO CR (419.5m) 236914 TOORMINA RD (93.6m) 237403 AMAROO CR (395.5m) 236410 BANGALEE CR (275.2m) 236913 TOORMINA RD (107.2m) 236916 TOORMINA RD (192.9m)	FROM: Bronzewing PI No 7 TO: Wedgetail Cr No 10 FROM: Bronzewing PI No 7 TO: Wedgetail Cr No 10 FROM: Bronzewing PI No 7 TO: Wedgetail Cr No 10 FROM: Bronzewing PI No 7 TO: Wedgetail Cr No 10 FROM: House No 6 TO: House No 12 FROM: House No 6 TO: House No 12 FROM: 50Mtr Off Cavanba Rd TO: Next To House No 17 FROM: 50Mtr Off Cavanba Rd TO: Next To House No 17 FROM: 50M Down Nariah Northside TO: 420m In Res rea FROM: 50M Down Nariah Northside TO: 420m In Res rea FROM: 50M Down Nariah Northside TO: 420m In Res rea FROM: Crn Of Bangalee Crs TO: Crn Of Amaroo Crs FROM: Nariah Cr TO: To Toormina Rd FROM: Roby PI TO: To Toormina Rd FROM: Crn Of Coorabin Crs TO: Crn Of Bangalee Crs FROM: Crn Of Minorie Dr TO: Opp House No 14	BOAMBEE EAST BOAMBEE EAST BOAMBEE EAST TOORMINA	m2 m2 m2 metres m2 metres m2 metres m2 metres m2 metres metres metres metres metres	900 750 750 750 150 150 150 150 750 150 150 150 150		
236383 BRONZEWING PL (83.6m) 236383 BRONZEWING PL (83.6m) 236383 BRONZEWING PL (83.6m) 236351 EUNGELLA ST (94.9m) 236351 EUNGELLA ST (94.9m) 103613 JANE CIRCUIT (323.2m) 103613 JANE CIRCUIT (323.2m) 237170 AMAROO CR (419.5m) 237170 AMAROO CR (419.5m) 237170 AMAROO CR (419.5m) 236914 TOORMINA RD (93.6m) 237403 AMAROO CR (395.5m) 236410 BANGALEE CR (275.2m) 236913 TOORMINA RD (107.2m) 236916 TOORMINA RD (192.9m) 237398 TOORMINA RD (836.1m)	FROM: Bronzewing PI No 7 TO: Wedgetail Cr No 10 FROM: Bronzewing PI No 7 TO: Wedgetail Cr No 10 FROM: Bronzewing PI No 7 TO: Wedgetail Cr No 10 FROM: Bronzewing PI No 7 TO: Wedgetail Cr No 10 FROM: House No 6 TO: House No 12 FROM: House No 6 TO: House No 12 FROM: 50Mtr Off Cavanba Rd TO: Next To House No 17 FROM: 50Mtr Off Cavanba Rd TO: Next To House No 17 FROM: 50M Down Nariah Northside TO: 420m In Res rea FROM: 50M Down Nariah Northside TO: 420m In Res rea FROM: 50M Down Nariah Northside TO: 420m In Res rea FROM: Crn Of Bangalee Crs TO: Crn Of Amaroo Crs FROM: Nariah Cr TO: To Toormina Rd FROM: Crn Of Coorabin Crs TO: Crn Of Bangalee Crs FROM: Crn Of Minorie Dr TO: Opp House No 14 FROM: Crn Of Linden Ave TO: 15Mtrs South Of House No	BOAMBEE EAST BOAMBEE EAST BOAMBEE EAST TOORMINA	m2 m2 m2 m2 metres m2 metres m2 metres m2 metres metres m2 metres m2 metres metres m2 metres metres m2 metres metres metres metres metres metres metres	900 750 750 750 150 150 150 300 150 750 150 150 150 150 300		
236383 BRONZEWING PL (83.6m) 236383 BRONZEWING PL (83.6m) 236383 BRONZEWING PL (83.6m) 236351 EUNGELLA ST (94.9m) 236351 EUNGELLA ST (94.9m) 103613 JANE CIRCUIT (323.2m) 103613 JANE CIRCUIT (323.2m) 237170 AMAROO CR (419.5m) 237170 AMAROO CR (419.5m) 237170 AMAROO CR (419.5m) 237403 AMAROO CR (395.5m) 236914 TOORMINA RD (93.6m) 237403 AMAROO CR (275.2m) 236913 TOORMINA RD (107.2m) 236916 TOORMINA RD (107.2m) 237398 TOORMINA RD (836.1m) 237397 TOORMINA RD (336.4m)	FROM: Bronzewing PI No 7 TO: Wedgetail Cr No 10 FROM: Bronzewing PI No 7 TO: Wedgetail Cr No 10 FROM: Bronzewing PI No 7 TO: Wedgetail Cr No 10 FROM: Bronzewing PI No 7 TO: Wedgetail Cr No 10 FROM: House No 6 TO: House No 12 FROM: House No 6 TO: House No 12 FROM: 50Mtr Off Cavanba Rd TO: Next To House No 17 FROM: 50Mtr Off Cavanba Rd TO: Next To House No 17 FROM: 50M Down Nariah Northside TO: 420m In Res rea FROM: 50M Down Nariah Northside TO: 420m In Res rea FROM: 50M Down Nariah Northside TO: 420m In Res rea FROM: Crn Of Bangalee Crs TO: Crn Of Amaroo Crs FROM: Nariah Cr TO: To Toormina Rd FROM: Roby PI TO: To Toormina Rd FROM: Crn Of Coorabin Crs TO: Crn Of Bangalee Crs FROM: Crn Of Minorie Dr TO: Opp House No 14 FROM: Crn Of Linden Ave TO: 15Mtrs South Of House No 16 FROM: Crn Of Mirroola Crs TO: 15 Mtrs South Of House No 17 FROM: Crn Of Mirroola Crs TO: 15 Mtrs South Of House No 18 FROM: Crn Of Mirroola Crs TO: 15 Mtrs South Of House No 19 FROM: Crn Of Mirroola Crs TO: 15 Mtrs South Of House No 19 FROM: Crn Of Mirroola Crs TO: 15 Mtrs South Of House No 19 FROM: Crn Of Mirroola Crs TO: 15 Mtrs South Of House No 19 FROM: Crn Of Mirroola Crs TO: 15 Mtrs South Of House No 19 FROM: Crn Of Mirroola Crs TO: 15 Mtrs South Of House No 19 FROM: Crn Of Mirroola Crs TO: 15 Mtrs South Of House No 19 FROM: Crn Of Mirroola Crs TO: 15 Mtrs South Of House No 19 FROM: Crn Of Mirroola Crs TO: 15 Mtrs South Of House No 19 FROM: Crn Of Mirroola Crs TO: 15 Mtrs South Of House No 19 FROM: Crn Of Mirroola Crs TO: 15 Mtrs South Of House No 19 FROM: Crn Of Mirroola Crs TO: 15 Mtrs South Of House No 19 FROM: Crn Of Mirroola Crs TO: 15 Mtrs South Of House No 19 FROM: Crn Of Mirroola Crs TO: 15 Mtrs South Of House No 19 FROM: Crn Of Mirroola Crs TO: 15 Mtrs South Of House No 19 FROM: Crn Of Mirroola Crs TO: 15 Mtrs South Of House No 19 FROM: Crn Of Mirroola Crs TO: 15 Mtrs South Of House No 19 FROM: Crn Of Mirroola Crs TO: 15 Mtrs South Of House No 19 FROM: Crn Of Mirroola Crs TO: 15 Mtrs South Of House No 19 FROM: Crn Of Mirroola Crs	BOAMBEE EAST BOAMBEE EAST BOAMBEE EAST TOORMINA	m2 m2 m2 m2 metres m2 metres m2 metres m2 metres metres m2 metres metres m2 metres	900 750 750 750 150 150 150 150 750 150 150 150 300 300 300 225		
236383 BRONZEWING PL (83.6m) 236383 BRONZEWING PL (83.6m) 236383 BRONZEWING PL (83.6m) 236351 EUNGELLA ST (94.9m) 103613 JANE CIRCUIT (323.2m) 103613 JANE CIRCUIT (323.2m) 237170 AMAROO CR (419.5m) 237170 AMAROO CR (419.5m) 237170 AMAROO CR (419.5m) 237403 AMAROO CR (395.5m) 236914 TOORMINA RD (93.6m) 236914 TOORMINA RD (107.2m) 236915 TOORMINA RD (107.2m) 236916 TOORMINA RD (107.2m) 237398 TOORMINA RD (336.4m) 237397 TOORMINA RD (336.4m) 237397 TOORMINA RD (336.4m)	FROM: Bronzewing PI No 7 TO: Wedgetail Cr No 10 FROM: Bronzewing PI No 7 TO: Wedgetail Cr No 10 FROM: Bronzewing PI No 7 TO: Wedgetail Cr No 10 FROM: Bronzewing PI No 7 TO: Wedgetail Cr No 10 FROM: House No 6 TO: House No 12 FROM: House No 6 TO: House No 12 FROM: 50Mtr Off Cavanba Rd TO: Next To House No 17 FROM: 50Mtr Off Cavanba Rd TO: Next To House No 17 FROM: 50M Down Nariah Northside TO: 420m In Res rea FROM: 50M Down Nariah Northside TO: 420m In Res rea FROM: 50M Down Nariah Northside TO: 420m In Res rea FROM: Crn Of Bangalee Crs TO: Crn Of Amaroo Crs FROM: Nariah Cr TO: To Toormina Rd FROM: Roby PI TO: To Toormina Rd FROM: Crn Of Coorabin Crs TO: Crn Of Bangalee Crs FROM: Crn Of Minorie Dr TO: Opp House No 14 FROM: Crn Of Linden Ave TO: 15Mtrs South Of House No 18 FROM: Crn Of Mirroola Crs TO: 15 Mtrs South Of House No 19 FROM: Crn Of Mirroola Crs TO: 19 FROM: Crn Of Mirroola Crs TO: 19 FROM: Crn Of Mirro	BOAMBEE EAST BOAMBEE EAST BOAMBEE EAST TOORMINA	m2 m2 m2 m2 metres m2 metres m2 metres m2 metres metres m2 metres m2 metres metres m2 metres metres m2 metres metres m2 metres m2 m2 m2 m2 m2 m2 m2	900 750 750 750 150 150 150 150 150 150 150 150 150 300 300 225 300		
236383 BRONZEWING PL (83.6m) 236383 BRONZEWING PL (83.6m) 236383 BRONZEWING PL (83.6m) 236381 EUNGELLA ST (94.9m) 236351 EUNGELLA ST (94.9m) 103613 JANE CIRCUIT (323.2m) 103613 JANE CIRCUIT (323.2m) 237170 AMAROO CR (419.5m) 237170 AMAROO CR (419.5m) 237170 AMAROO CR (419.5m) 237403 AMAROO CR (395.5m) 236914 TOORMINA RD (93.6m) 237403 AMAROO CR (395.5m) 236913 TOORMINA RD (107.2m) 236916 TOORMINA RD (107.2m) 237398 TOORMINA RD (836.1m) 237397 TOORMINA RD (336.4m)	FROM: Bronzewing PI No 7 TO: Wedgetail Cr No 10 FROM: Bronzewing PI No 7 TO: Wedgetail Cr No 10 FROM: Bronzewing PI No 7 TO: Wedgetail Cr No 10 FROM: Bronzewing PI No 7 TO: Wedgetail Cr No 10 FROM: House No 6 TO: House No 12 FROM: House No 6 TO: House No 12 FROM: 50Mtr Off Cavanba Rd TO: Next To House No 17 FROM: 50Mtr Off Cavanba Rd TO: Next To House No 17 FROM: 50M Down Nariah Northside TO: 420m In Res rea FROM: 50M Down Nariah Northside TO: 420m In Res rea FROM: 50M Down Nariah Northside TO: 420m In Res rea FROM: 50M Down Nariah Northside TO: 420m In Res rea FROM: Crn Of Bangalee Crs TO: Crn Of Amaroo Crs FROM: Nariah Cr TO: To Toormina Rd FROM: Roby PI TO: To Toormina Rd FROM: Crn Of Coorabin Crs TO: Crn Of Bangalee Crs FROM: Crn Of Minorie Dr TO: Opp House No 14 FROM: Crn Of Minorie Crs TO: 15 Mtrs South Of House No FROM: Crn Of Mirroola Crs TO: 15 Mtrs	BOAMBEE EAST BOAMBEE EAST BOAMBEE EAST TOORMINA	m2 m2 m2 m2 metres m2 metres m2 metres m2 metres m2 metres m2 metres metres m2 metres m2 metres m2 metres m2 m2 m2 m2 m2 m2 m2 m2	900 750 750 750 150 150 150 150 750 150 150 150 300 300 225 300 150		
236383 BRONZEWING PL (83.6m) 236383 BRONZEWING PL (83.6m) 236383 BRONZEWING PL (83.6m) 236351 EUNGELLA ST (94.9m) 103613 JANE CIRCUIT (323.2m) 103613 JANE CIRCUIT (323.2m) 237170 AMAROO CR (419.5m) 237170 AMAROO CR (419.5m) 237170 AMAROO CR (419.5m) 237403 AMAROO CR (395.5m) 236914 TOORMINA RD (93.6m) 236914 TOORMINA RD (107.2m) 236915 TOORMINA RD (107.2m) 236916 TOORMINA RD (107.2m) 237398 TOORMINA RD (336.4m) 237397 TOORMINA RD (336.4m) 237397 TOORMINA RD (336.4m)	FROM: Bronzewing PI No 7 TO: Wedgetail Cr No 10 FROM: Bronzewing PI No 7 TO: Wedgetail Cr No 10 FROM: Bronzewing PI No 7 TO: Wedgetail Cr No 10 FROM: Bronzewing PI No 7 TO: Wedgetail Cr No 10 FROM: House No 6 TO: House No 12 FROM: House No 6 TO: House No 12 FROM: 50Mtr Off Cavanba Rd TO: Next To House No 17 FROM: 50Mtr Off Cavanba Rd TO: Next To House No 17 FROM: 50M Down Nariah Northside TO: 420m In Res rea FROM: 50M Down Nariah Northside TO: 420m In Res rea FROM: 50M Down Nariah Northside TO: 420m In Res rea FROM: Crn Of Bangalee Crs TO: Crn Of Amaroo Crs FROM: Nariah Cr TO: To Toormina Rd FROM: Roby PI TO: To Toormina Rd FROM: Crn Of Coorabin Crs TO: Crn Of Bangalee Crs FROM: Crn Of Minorie Dr TO: Opp House No 14 FROM: Crn Of Linden Ave TO: 15Mtrs South Of House No 16 FROM: Crn Of Mirroola Crs TO: 15 Mtrs South Of House No 17 FROM: Crn Of Mirroola Crs TO: 15 Mtrs South Of House No 18 FROM: Crn Of Mirroola Crs TO: 15 Mtrs South Of House No 19 FROM: Crn Of Mirroola Crs TO: 15 Mtrs South Of House No 19 FROM: Crn Of Mirroola Crs TO: 15 Mtrs South Of House No 19 FROM: Crn Of Mirroola Crs TO: 15 Mtrs South Of House No 19 FROM: Crn Of Mirroola Crs TO: 15 Mtrs South Of House No 19 FROM: Crn Of Mirroola Crs TO: 15 Mtrs South Of House No 19 FROM: Crn Of Mirroola Crs TO: 15 Mtrs South Of House No 19 FROM: Crn Of Mirroola Crs TO: 15 Mtrs South Of House No 19 FROM: Crn Of Mirroola Crs TO: 15 Mtrs South Of House No 19 FROM: Crn Of Mirroola Crs TO: 15 Mtrs South Of House No 19 FROM: Crn Of Mirroola Crs TO: 15 Mtrs South Of House No 19 FROM: Crn Of Mirroola Crs TO: 15 Mtrs South Of House No 19 FROM: Crn Of Mirroola Crs TO: 15 Mtrs South Of House No 19 FROM: Crn Of Mirroola Crs TO: 15 Mtrs South Of House No 19 FROM: Crn Of Mirroola Crs TO: 15 Mtrs South Of House No 19 FROM: Crn Of Mirroola Crs TO: 15 Mtrs South Of House No 19 FROM: Crn Of Mirroola Crs TO: 15 Mtrs South Of House No 19 FROM: Crn Of Mirroola Crs TO: 15 Mtrs South Of House No 19 FROM: Crn Of Mirroola Crs TO: 15 Mtrs South Of House No 19 FROM: Crn Of Mirroola Crs	BOAMBEE EAST BOAMBEE EAST BOAMBEE EAST TOORMINA	m2 m2 m2 m2 metres m2 metres m2 metres m2 metres metres m2 metres m2 metres metres m2 metres metres m2 metres metres m2 metres m2 m2 m2 m2 m2 m2 m2	900 750 750 750 150 150 150 150 150 150 150 150 150 300 300 225 300		
236383 BRONZEWING PL (83.6m) 236383 BRONZEWING PL (83.6m) 236383 BRONZEWING PL (83.6m) 236381 EUNGELLA ST (94.9m) 236351 EUNGELLA ST (94.9m) 103613 JANE CIRCUIT (323.2m) 103613 JANE CIRCUIT (323.2m) 237170 AMAROO CR (419.5m) 237170 AMAROO CR (419.5m) 237170 AMAROO CR (419.5m) 237403 AMAROO CR (395.5m) 236914 TOORMINA RD (93.6m) 237403 AMAROO CR (395.5m) 236913 TOORMINA RD (107.2m) 236916 TOORMINA RD (107.2m) 237398 TOORMINA RD (836.1m) 237397 TOORMINA RD (336.4m)	FROM: Bronzewing PI No 7 TO: Wedgetail Cr No 10 FROM: Bronzewing PI No 7 TO: Wedgetail Cr No 10 FROM: Bronzewing PI No 7 TO: Wedgetail Cr No 10 FROM: Bronzewing PI No 7 TO: Wedgetail Cr No 10 FROM: House No 6 TO: House No 12 FROM: House No 6 TO: House No 12 FROM: 50Mtr Off Cavanba Rd TO: Next To House No 17 FROM: 50Mtr Off Cavanba Rd TO: Next To House No 17 FROM: 50M Down Nariah Northside TO: 420m In Res rea FROM: 50M Down Nariah Northside TO: 420m In Res rea FROM: 50M Down Nariah Northside TO: 420m In Res rea FROM: 50M Down Nariah Northside TO: 420m In Res rea FROM: Crn Of Bangalee Crs TO: Crn Of Amaroo Crs FROM: Nariah Cr TO: To Toormina Rd FROM: Roby PI TO: To Toormina Rd FROM: Crn Of Coorabin Crs TO: Crn Of Bangalee Crs FROM: Crn Of Minorie Dr TO: Opp House No 14 FROM: Crn Of Minorie Crs TO: 15 Mtrs South Of House No FROM: Crn Of Mirroola Crs TO: 15 Mtrs	BOAMBEE EAST BOAMBEE EAST BOAMBEE EAST TOORMINA	m2 m2 m2 m2 metres m2 metres m2 metres m2 metres m2 metres m2 metres metres m2 metres m2 metres m2 metres m2 m2 m2 m2 m2 m2 m2 m2	900 750 750 750 150 150 150 150 750 150 150 150 300 300 225 300 150		
236383 BRONZEWING PL (83.6m) 236383 BRONZEWING PL (83.6m) 236383 BRONZEWING PL (83.6m) 236381 EUNGELLA ST (94.9m) 236351 EUNGELLA ST (94.9m) 103613 JANE CIRCUIT (323.2m) 103613 JANE CIRCUIT (323.2m) 237170 AMAROO CR (419.5m) 237170 AMAROO CR (419.5m) 237170 AMAROO CR (419.5m) 236914 TOORMINA RD (93.6m) 237403 AMAROO CR (395.5m) 236410 BANGALEE CR (275.2m) 236913 TOORMINA RD (107.2m) 236916 TOORMINA RD (107.2m) 237398 TOORMINA RD (836.1m) 237397 TOORMINA RD (336.4m) 237397 TOORMINA RD (482.3m) 236364 SHELTON CL (127.5m) 236357 LYONS RD (250.5m)	FROM: Bronzewing PI No 7 TO: Wedgetail Cr No 10 FROM: Bronzewing PI No 7 TO: Wedgetail Cr No 10 FROM: Bronzewing PI No 7 TO: Wedgetail Cr No 10 FROM: Bronzewing PI No 7 TO: Wedgetail Cr No 10 FROM: House No 6 TO: House No 12 FROM: House No 6 TO: House No 12 FROM: 50Mtr Off Cavanba Rd TO: Next To House No 17 FROM: 50Mt Down Nariah Northside TO: 420m In Res rea FROM: 50M Down Nariah Northside TO: 420m In Res rea FROM: 50M Down Nariah Northside TO: 420m In Res rea FROM: 50M Down Nariah Northside TO: 420m In Res rea FROM: 50M Down Nariah Northside TO: 420m In Res rea FROM: Crn Of Bangalee Crs TO: Crn Of Amaroo Crs FROM: Nariah Cr TO: To Toormina Rd FROM: Roby PI TO: To Toormina Rd FROM: Crn Of Coorabin Crs TO: Crn Of Bangalee Crs FROM: Crn Of Minorie Dr TO: Opp House No 14 FROM: Crn Of Mirroola Crs TO: 15 Mtrs South Of House No FROM: Crn Of Mirroola Crs TO: 15 M	BOAMBEE EAST BOAMBEE EAST BOAMBEE EAST TOORMINA	m2 m2 m2 m2 metres m2	900 750 750 750 150 150 150 150 150 150 150 150 150 1		
236383 BRONZEWING PL (83.6m) 236383 BRONZEWING PL (83.6m) 236383 BRONZEWING PL (83.6m) 236381 EUNGELLA ST (94.9m) 236351 EUNGELLA ST (94.9m) 103613 JANE CIRCUIT (323.2m) 103613 JANE CIRCUIT (323.2m) 237170 AMAROO CR (419.5m) 237170 AMAROO CR (419.5m) 237170 AMAROO CR (419.5m) 237403 AMAROO CR (395.5m) 236410 BANGALEE CR (275.2m) 236913 TOORMINA RD (107.2m) 236916 TOORMINA RD (192.9m) 237398 TOORMINA RD (336.4m) 237397 TOORMINA RD (336.4m) 236364 SHELTON CL (127.5m) 236355 BANGALOW TCE (92.4m)	FROM: Bronzewing PI No 7 TO: Wedgetail Cr No 10 FROM: Bronzewing PI No 7 TO: Wedgetail Cr No 10 FROM: Bronzewing PI No 7 TO: Wedgetail Cr No 10 FROM: Bronzewing PI No 7 TO: Wedgetail Cr No 10 FROM: House No 6 TO: House No 12 FROM: House No 6 TO: House No 12 FROM: 50Mtr Off Cavanba Rd TO: Next To House No 17 FROM: 50Mtr Off Cavanba Rd TO: Next To House No 17 FROM: 50M Down Nariah Northside TO: 420m In Res rea FROM: 50M Down Nariah Northside TO: 420m In Res rea FROM: 50M Down Nariah Northside TO: 420m In Res rea FROM: 50M Down Nariah Northside TO: 420m In Res rea FROM: Crn Of Bangalee Crs TO: Crn Of Amaroo Crs FROM: Nariah Cr TO: To Toormina Rd FROM: Roby PI TO: To Toormina Rd FROM: Crn Of Coorabin Crs TO: Crn Of Bangalee Crs FROM: Crn Of Minorie Dr TO: Opp House No 14 FROM: Crn Of Minorie Dr TO: 15 Mtrs South Of House No FROM: Crn Of Mirroola Crs TO: 15 Mtrs South Of House No FROM: Crn Of Mirroola Crs TO: 15 Mtrs South Of House No FROM: Crn Of Mirroola Crs TO: 15 Mtrs South Of House No FROM: Crn Of Mirroola Crs TO: 15 Mtrs South Of House No FROM: Crn Of Mirroola Crs TO: 15 Mtrs South Of House No FROM: Crn Of Mirroola Crs TO: 15 Mtrs South Of House No FROM: Crn Of Mirroola Crs TO: 15 Mtrs South Of House No FROM: Crn Of Mirroola Crs TO: 15 Mtrs South Of House No FROM: Crn Of Mirroola Crs TO: 15 Mtrs South Of House No FROM: Crn Of Mirroola Crs TO: 15 Mtrs South Of House No FROM: Next To House No 14 TO: Lyons Rd	BOAMBEE EAST BOAMBEE EAST BOAMBEE EAST TOORMINA	m2 m2 m2 m2 metres m2	900 750 750 750 150 150 150 150 150 150 150 150 150 1		
236383 BRONZEWING PL (83.6m) 236383 BRONZEWING PL (83.6m) 236383 BRONZEWING PL (83.6m) 236381 EUNGELLA ST (94.9m) 236351 EUNGELLA ST (94.9m) 103613 JANE CIRCUIT (323.2m) 103613 JANE CIRCUIT (323.2m) 237170 AMAROO CR (419.5m) 237170 AMAROO CR (419.5m) 237170 AMAROO CR (419.5m) 237403 AMAROO CR (395.5m) 236914 TOORMINA RD (93.6m) 237403 AMAROO CR (395.5m) 236913 TOORMINA RD (107.2m) 236913 TOORMINA RD (107.2m) 237398 TOORMINA RD (192.9m) 237398 TOORMINA RD (336.4m) 237397 TOORMINA RD (482.3m) 236364 SHELTON CL (127.5m) 236357 LYONS RD (250.5m) 236355 BANGALOW TCE (92.4m) 337019 SECOND AVE S (41m)	FROM: Bronzewing PI No 7 TO: Wedgetail Cr No 10 FROM: Bronzewing PI No 7 TO: Wedgetail Cr No 10 FROM: Bronzewing PI No 7 TO: Wedgetail Cr No 10 FROM: Bronzewing PI No 7 TO: Wedgetail Cr No 10 FROM: House No 6 TO: House No 12 FROM: House No 6 TO: House No 12 FROM: 50Mtr Off Cavanba Rd TO: Next To House No 17 FROM: 50Mt Down Nariah Northside TO: 420m In Res rea FROM: 50M Down Nariah Northside TO: 420m In Res rea FROM: 50M Down Nariah Northside TO: 420m In Res rea FROM: 50M Down Nariah Northside TO: 420m In Res rea FROM: 50M Down Nariah Northside TO: 420m In Res rea FROM: Crn Of Bangalee Crs TO: Crn Of Amaroo Crs FROM: Nariah Cr TO: To Toormina Rd FROM: Roby PI TO: To Toormina Rd FROM: Crn Of Coorabin Crs TO: Crn Of Bangalee Crs FROM: Crn Of Minorie Dr TO: Opp House No 14 FROM: Crn Of Mirroola Crs TO: 15 Mtrs South Of House No FROM: Crn Of Mirroola Crs TO: 15 M	BOAMBEE EAST BOAMBEE EAST BOAMBEE EAST TOORMINA	m2 m2 m2 m2 metres m2	900 750 750 750 150 150 150 150 150 150 150 150 150 1		
236383 BRONZEWING PL (83.6m) 236383 BRONZEWING PL (83.6m) 236383 BRONZEWING PL (83.6m) 236381 EUNGELLA ST (94.9m) 236351 EUNGELLA ST (94.9m) 103613 JANE CIRCUIT (323.2m) 103613 JANE CIRCUIT (323.2m) 237170 AMAROO CR (419.5m) 237170 AMAROO CR (419.5m) 237170 AMAROO CR (419.5m) 237403 AMAROO CR (395.5m) 236410 BANGALEE CR (275.2m) 236913 TOORMINA RD (107.2m) 236916 TOORMINA RD (192.9m) 237398 TOORMINA RD (336.4m) 237397 TOORMINA RD (336.4m) 236364 SHELTON CL (127.5m) 236355 BANGALOW TCE (92.4m)	FROM: Bronzewing PI No 7 TO: Wedgetail Cr No 10 FROM: Bronzewing PI No 7 TO: Wedgetail Cr No 10 FROM: Bronzewing PI No 7 TO: Wedgetail Cr No 10 FROM: Bronzewing PI No 7 TO: Wedgetail Cr No 10 FROM: House No 6 TO: House No 12 FROM: House No 6 TO: House No 12 FROM: 50Mtr Off Cavanba Rd TO: Next To House No 17 FROM: 50Mt Down Nariah Northside TO: 420m In Res rea FROM: 50M Down Nariah Northside TO: 420m In Res rea FROM: 50M Down Nariah Northside TO: 420m In Res rea FROM: 50M Down Nariah Northside TO: 420m In Res rea FROM: 50M Down Nariah Northside TO: 420m In Res rea FROM: Crn Of Bangalee Crs TO: Crn Of Amaroo Crs FROM: Nariah Cr TO: To Toormina Rd FROM: Roby PI TO: To Toormina Rd FROM: Crn Of Coorabin Crs TO: Crn Of Bangalee Crs FROM: Crn Of Minorie Dr TO: Opp House No 14 FROM: Crn Of Mirroola Crs TO: 15 Mtrs South Of House No FROM: Crn Of Mirroola Crs TO: 15 M	BOAMBEE EAST BOAMBEE EAST BOAMBEE EAST TOORMINA	m2 m2 m2 m2 metres m2	900 750 750 750 150 150 150 150 150 150 150 150 150 1		
236383 BRONZEWING PL (83.6m) 236383 BRONZEWING PL (83.6m) 236383 BRONZEWING PL (83.6m) 236381 EUNGELLA ST (94.9m) 236351 EUNGELLA ST (94.9m) 103613 JANE CIRCUIT (323.2m) 103613 JANE CIRCUIT (323.2m) 237170 AMAROO CR (419.5m) 237170 AMAROO CR (419.5m) 237170 AMAROO CR (419.5m) 237403 AMAROO CR (395.5m) 236914 TOORMINA RD (93.6m) 237403 AMAROO CR (395.5m) 236913 TOORMINA RD (107.2m) 236913 TOORMINA RD (107.2m) 237398 TOORMINA RD (192.9m) 237398 TOORMINA RD (336.4m) 237397 TOORMINA RD (482.3m) 236364 SHELTON CL (127.5m) 236357 LYONS RD (250.5m) 236355 BANGALOW TCE (92.4m) 337019 SECOND AVE S (41m)	FROM: Bronzewing PI No 7 TO: Wedgetail Cr No 10 FROM: Bronzewing PI No 7 TO: Wedgetail Cr No 10 FROM: Bronzewing PI No 7 TO: Wedgetail Cr No 10 FROM: Bronzewing PI No 7 TO: Wedgetail Cr No 10 FROM: House No 6 TO: House No 12 FROM: House No 6 TO: House No 12 FROM: 50Mtr Off Cavanba Rd TO: Next To House No 17 FROM: 50Mt Down Nariah Northside TO: 420m In Res rea FROM: 50M Down Nariah Northside TO: 420m In Res rea FROM: 50M Down Nariah Northside TO: 420m In Res rea FROM: 50M Down Nariah Northside TO: 420m In Res rea FROM: 50M Down Nariah Northside TO: 420m In Res rea FROM: Crn Of Bangalee Crs TO: Crn Of Amaroo Crs FROM: Nariah Cr TO: To Toormina Rd FROM: Roby PI TO: To Toormina Rd FROM: Crn Of Coorabin Crs TO: Crn Of Bangalee Crs FROM: Crn Of Minorie Dr TO: Opp House No 14 FROM: Crn Of Mirroola Crs TO: 15 Mtrs South Of House No FROM: Crn Of Mirroola Crs TO: 15 M	BOAMBEE EAST BOAMBEE EAST BOAMBEE EAST TOORMINA	m2 m2 m2 m2 metres m2	900 750 750 750 150 150 150 150 150 150 150 150 150 1		
236383 BRONZEWING PL (83.6m) 236383 BRONZEWING PL (83.6m) 236383 BRONZEWING PL (83.6m) 236381 EUNGELLA ST (94.9m) 236351 EUNGELLA ST (94.9m) 103613 JANE CIRCUIT (323.2m) 103613 JANE CIRCUIT (323.2m) 237170 AMAROO CR (419.5m) 237170 AMAROO CR (419.5m) 237170 AMAROO CR (419.5m) 237403 AMAROO CR (395.5m) 236914 TOORMINA RD (93.6m) 237403 AMAROO CR (395.5m) 236913 TOORMINA RD (107.2m) 236913 TOORMINA RD (107.2m) 237398 TOORMINA RD (336.4m) 237397 TOORMINA RD (326.4m) 237397 TOORMINA RD (336.4m) 237397 TOORMINA RD (336.4m) 237397 TOORMINA RD (482.3m) 236364 SHELTON CL (127.5m) 236355 BANGALOW TCE (92.4m) 337019 SECOND AVE S (41m) 337170 LYONS RD (150.8m)	FROM: Bronzewing PI No 7 TO: Wedgetail Cr No 10 FROM: Bronzewing PI No 7 TO: Wedgetail Cr No 10 FROM: Bronzewing PI No 7 TO: Wedgetail Cr No 10 FROM: Bronzewing PI No 7 TO: Wedgetail Cr No 10 FROM: House No 6 TO: House No 12 FROM: House No 6 TO: House No 12 FROM: 50Mtr Off Cavanba Rd TO: Next To House No 17 FROM: 50Mt Down Nariah Northside TO: 420m In Res rea FROM: 50M Down Nariah Northside TO: 420m In Res rea FROM: 50M Down Nariah Northside TO: 420m In Res rea FROM: 50M Down Nariah Northside TO: 420m In Res rea FROM: 50M Down Nariah Northside TO: 420m In Res rea FROM: Crn Of Bangalee Crs TO: Crn Of Amaroo Crs FROM: Nariah Cr TO: To Toormina Rd FROM: Roby PI TO: To Toormina Rd FROM: Crn Of Coorabin Crs TO: Crn Of Bangalee Crs FROM: Crn Of Minorie Dr TO: Opp House No 14 FROM: Crn Of Mirroola Crs TO: 15 Mtrs South Of House No FROM: Crn Of Mirroola Crs TO: 15 M	BOAMBEE EAST BOAMBEE EAST BOAMBEE EAST TOORMINA	m2 m2 m2 m2 metres m2	900 750 750 750 750 150 150 150 150 150 150 150 150 150 1		
236383 BRONZEWING PL (83.6m) 236383 BRONZEWING PL (83.6m) 236383 BRONZEWING PL (83.6m) 236381 EUNGELLA ST (94.9m) 236351 EUNGELLA ST (94.9m) 103613 JANE CIRCUIT (323.2m) 103613 JANE CIRCUIT (323.2m) 237170 AMAROO CR (419.5m) 237170 AMAROO CR (419.5m) 237170 AMAROO CR (419.5m) 237403 AMAROO CR (395.5m) 236914 TOORMINA RD (93.6m) 237403 AMAROO CR (395.5m) 236913 TOORMINA RD (107.2m) 236913 TOORMINA RD (107.2m) 237398 TOORMINA RD (192.9m) 237397 TOORMINA RD (336.4m) 337170 CRUINA RD (482.3m) 236355 BANGALOW TCE (92.4m) 337170 LYONS RD (150.8m) 337170 LYONS RD (150.8m) 337170 LYONS RD (150.8m)	FROM: Bronzewing PI No 7 TO: Wedgetail Cr No 10 FROM: Bronzewing PI No 7 TO: Wedgetail Cr No 10 FROM: Bronzewing PI No 7 TO: Wedgetail Cr No 10 FROM: Bronzewing PI No 7 TO: Wedgetail Cr No 10 FROM: House No 6 TO: House No 12 FROM: House No 6 TO: House No 12 FROM: 50Mtr Off Cavanba Rd TO: Next To House No 17 FROM: 50Mtr Off Cavanba Rd TO: Next To House No 17 FROM: 50M Down Nariah Northside TO: 420m In Res rea FROM: 50M Down Nariah Northside TO: 420m In Res rea FROM: 50M Down Nariah Northside TO: 420m In Res rea FROM: 50M Down Nariah Northside TO: 420m In Res rea FROM: Crn Of Bangalee Crs TO: Crn Of Amaroo Crs FROM: Nariah Cr TO: To Toormina Rd FROM: Roby PI TO: To Toormina Rd FROM: Crn Of Coorabin Crs TO: Crn Of Bangalee Crs FROM: Crn Of Minorie Dr TO: Opp House No 14 FROM: Crn Of Minroola Crs TO: 15 Mtrs South Of House No FROM: Crn Of Mirroola Crs TO: 15 Mtr	BOAMBEE EAST BOAMBEE EAST BOAMBEE EAST TOORMINA	m2 m2 m2 m2 metres m2	900 750 750 750 750 150 150 150 300 150 150 150 300 300 225 300 150 300 150 300 300 1,500 300 450		
236383 BRONZEWING PL (83.6m) 236383 BRONZEWING PL (83.6m) 236383 BRONZEWING PL (83.6m) 236381 EUNGELLA ST (94.9m) 236351 EUNGELLA ST (94.9m) 103613 JANE CIRCUIT (323.2m) 103613 JANE CIRCUIT (323.2m) 237170 AMAROO CR (419.5m) 237170 AMAROO CR (419.5m) 237170 AMAROO CR (419.5m) 237403 AMAROO CR (395.5m) 236914 TOORMINA RD (93.6m) 237403 AMAROO CR (395.5m) 236913 TOORMINA RD (107.2m) 236913 TOORMINA RD (107.2m) 237398 TOORMINA RD (336.4m) 237397 TOORMINA RD (336.4m) 337157 TOORMINA RD (482.3m) 236364 SHELTON CL (127.5m) 236355 BANGALOW TCE (92.4m) 337109 SECOND AVE S (41m) 337170 LYONS RD (150.8m) 337170 LYONS RD (150.8m) 337170 LYONS RD (150.8m) 337170 LYONS RD (150.8m) 236906 BORONIA ST (34.4m)	FROM: Bronzewing PI No 7 TO: Wedgetail Cr No 10 FROM: Bronzewing PI No 7 TO: Wedgetail Cr No 10 FROM: Bronzewing PI No 7 TO: Wedgetail Cr No 10 FROM: Bronzewing PI No 7 TO: Wedgetail Cr No 10 FROM: House No 6 TO: House No 12 FROM: House No 6 TO: House No 12 FROM: 50Mtr Off Cavanba Rd TO: Next To House No 17 FROM: 50Mtr Off Cavanba Rd TO: Next To House No 17 FROM: 50M Down Nariah Northside TO: 420m In Res rea FROM: 50M Down Nariah Northside TO: 420m In Res rea FROM: 50M Down Nariah Northside TO: 420m In Res rea FROM: 50M Down Nariah Northside TO: 420m In Res rea FROM: To 10 Bangalee Crs TO: Crn Of Amaroo Crs FROM: Nariah Cr TO: To Toormina Rd FROM: Roby PI TO: To Toormina Rd FROM: Crn Of Coorabin Crs TO: Crn Of Bangalee Crs FROM: Crn Of Minorie Dr TO: Opp House No 14 FROM: Crn Of Minorie Dr TO: 15 Mtrs South Of House No FROM: Crn Of Mirroola Crs TO: 15 Mtrs S	BOAMBEE EAST BOAMBEE EAST BOAMBEE EAST TOORMINA	m2 m2 m2 m2 metres m2	900 750 750 750 750 150 150 150 150 150 150 150 150 150 1		
236383 BRONZEWING PL (83.6m) 236383 BRONZEWING PL (83.6m) 236383 BRONZEWING PL (83.6m) 236381 EUNGELLA ST (94.9m) 236351 EUNGELLA ST (94.9m) 103613 JANE CIRCUIT (323.2m) 103613 JANE CIRCUIT (323.2m) 237170 AMAROO CR (419.5m) 237170 AMAROO CR (419.5m) 237170 AMAROO CR (419.5m) 237403 AMAROO CR (395.5m) 236914 TOORMINA RD (93.6m) 237403 AMAROO CR (395.5m) 236913 TOORMINA RD (107.2m) 236913 TOORMINA RD (107.2m) 237398 TOORMINA RD (192.9m) 237397 TOORMINA RD (336.4m) 337170 CRUINA RD (482.3m) 236355 BANGALOW TCE (92.4m) 337170 LYONS RD (150.8m) 337170 LYONS RD (150.8m) 337170 LYONS RD (150.8m)	FROM: Bronzewing PI No 7 TO: Wedgetail Cr No 10 FROM: Bronzewing PI No 7 TO: Wedgetail Cr No 10 FROM: Bronzewing PI No 7 TO: Wedgetail Cr No 10 FROM: Bronzewing PI No 7 TO: Wedgetail Cr No 10 FROM: House No 6 TO: House No 12 FROM: House No 6 TO: House No 12 FROM: 50Mtr Off Cavanba Rd TO: Next To House No 17 FROM: 50Mtr Off Cavanba Rd TO: Next To House No 17 FROM: 50M Down Nariah Northside TO: 420m In Res rea FROM: 50M Down Nariah Northside TO: 420m In Res rea FROM: 50M Down Nariah Northside TO: 420m In Res rea FROM: 50M Down Nariah Northside TO: 420m In Res rea FROM: To 10 Bangalee Crs TO: Crn Of Amaroo Crs FROM: Nariah Cr TO: To Toormina Rd FROM: Roby PI TO: To Toormina Rd FROM: Crn Of Coorabin Crs TO: Crn Of Bangalee Crs FROM: Crn Of Minorie Dr TO: Opp House No 14 FROM: Crn Of Minorie Dr TO: 15 Mtrs South Of House No FROM: Crn Of Mirroola Crs TO: 15 Mtrs S	BOAMBEE EAST BOAMBEE EAST BOAMBEE EAST TOORMINA	m2 m2 m2 m2 metres m2	900 750 750 750 750 150 150 150 300 150 150 150 300 300 225 300 150 300 150 300 300 1,500 300 450	200,000	year 10
236383 BRONZEWING PL (83.6m) 236383 BRONZEWING PL (83.6m) 236383 BRONZEWING PL (83.6m) 236381 EUNGELLA ST (94.9m) 236351 EUNGELLA ST (94.9m) 103613 JANE CIRCUIT (323.2m) 103613 JANE CIRCUIT (323.2m) 237170 AMAROO CR (419.5m) 237170 AMAROO CR (419.5m) 237170 AMAROO CR (419.5m) 237403 AMAROO CR (395.5m) 236914 TOORMINA RD (93.6m) 237403 AMAROO CR (395.5m) 236913 TOORMINA RD (107.2m) 236913 TOORMINA RD (107.2m) 237398 TOORMINA RD (336.4m) 237397 TOORMINA RD (336.4m) 337157 TOORMINA RD (482.3m) 236364 SHELTON CL (127.5m) 236355 BANGALOW TCE (92.4m) 337109 SECOND AVE S (41m) 337170 LYONS RD (150.8m) 337170 LYONS RD (150.8m) 337170 LYONS RD (150.8m) 337170 LYONS RD (150.8m) 236906 BORONIA ST (34.4m)	FROM: Bronzewing PI No 7 TO: Wedgetail Cr No 10 FROM: Bronzewing PI No 7 TO: Wedgetail Cr No 10 FROM: Bronzewing PI No 7 TO: Wedgetail Cr No 10 FROM: Bronzewing PI No 7 TO: Wedgetail Cr No 10 FROM: House No 6 TO: House No 12 FROM: House No 6 TO: House No 12 FROM: 50Mtr Off Cavanba Rd TO: Next To House No 17 FROM: 50Mtr Off Cavanba Rd TO: Next To House No 17 FROM: 50M Down Nariah Northside TO: 420m In Res rea FROM: 50M Down Nariah Northside TO: 420m In Res rea FROM: 50M Down Nariah Northside TO: 420m In Res rea FROM: 50M Down Nariah Northside TO: 420m In Res rea FROM: To 10 Bangalee Crs TO: Crn Of Amaroo Crs FROM: Nariah Cr TO: To Toormina Rd FROM: Roby PI TO: To Toormina Rd FROM: Crn Of Coorabin Crs TO: Crn Of Bangalee Crs FROM: Crn Of Minorie Dr TO: Opp House No 14 FROM: Crn Of Minorie Dr TO: 15 Mtrs South Of House No FROM: Crn Of Mirroola Crs TO: 15 Mtrs S	BOAMBEE EAST BOAMBEE EAST BOAMBEE EAST TOORMINA	m2 m2 m2 m2 metres m2	900 750 750 750 750 150 150 150 150 150 150 150 150 150 1	200,000	year 10
236383 BRONZEWING PL (83.6m) 236383 BRONZEWING PL (83.6m) 236383 BRONZEWING PL (83.6m) 236381 EUNGELLA ST (94.9m) 236351 EUNGELLA ST (94.9m) 103613 JANE CIRCUIT (323.2m) 103613 JANE CIRCUIT (323.2m) 237170 AMAROO CR (419.5m) 237170 AMAROO CR (419.5m) 237170 AMAROO CR (419.5m) 237403 AMAROO CR (395.5m) 236914 TOORMINA RD (93.6m) 237403 AMAROO CR (395.5m) 236913 TOORMINA RD (107.2m) 236913 TOORMINA RD (107.2m) 237398 TOORMINA RD (336.4m) 237397 TOORMINA RD (3636.4m) 337157 TOORMINA RD (360.4m) 337157 TOORMINA RD (360.4m) 337157 TOORMINA RD (482.3m) 236355 BANGALOW TCE (92.4m) 337019 SECOND AVE S (41m) 337170 LYONS RD (150.8m) 337170 LYONS RD (150.8m) 236906 BORONIA ST (34.4m) 337114 ARRAWARRA HDLND RD (893m)	FROM: Bronzewing PI No 7 TO: Wedgetail Cr No 10 FROM: Bronzewing PI No 7 TO: Wedgetail Cr No 10 FROM: Bronzewing PI No 7 TO: Wedgetail Cr No 10 FROM: Bronzewing PI No 7 TO: Wedgetail Cr No 10 FROM: House No 6 TO: House No 12 FROM: House No 6 TO: House No 12 FROM: 50Mtr Off Cavanba Rd TO: Next To House No 17 FROM: 50Mtr Off Cavanba Rd TO: Next To House No 17 FROM: 50M Down Nariah Northside TO: 420m In Res rea FROM: 50M Down Nariah Northside TO: 420m In Res rea FROM: 50M Down Nariah Northside TO: 420m In Res rea FROM: 50M Down Nariah Northside TO: 420m In Res rea FROM: To 10 Bangalee Crs TO: Crn Of Amaroo Crs FROM: Nariah Cr TO: To Toormina Rd FROM: Nariah Cr TO: To Toormina Rd FROM: Crn Of Coorabin Crs TO: Crn Of Bangalee Crs FROM: Crn Of Minorie Dr TO: Opp House No 14 FROM: Crn Of Minorie Dr TO: 15 Mtrs South Of House No FROM: Crn Of Mirroola Crs TO: 15 Mtrs	BOAMBEE EAST BOAMBEE EAST BOAMBEE EAST TOORMINA SAWTELL SAWTELL SAWTELL SAWTELL SAWTELL SAWTELL SAWTELL SAWTELL	m2 m2 m2 m2 metres m2 metres m2 metres m2 metres metres m2 metres metres m2 metres metres m2	900 750 750 750 750 150 150 150 300 150 150 150 150 300 150 150 300 300 225 300 150 300 150 300 450 600 189,000	200,000	year 10

10 year guardrail renewal program

Category Name	Asset Number	Road Name	Condition Index	Replacement Cost	available funds with srv \$	year
Guard Rails (alh)	236192	HOGBIN DR	4.5	\$10,927	30,000	year 1
Guard Rails (alh)	236193	HOGBIN DR	4.5	\$13,112		·
Guard Rails (alh)	236245	ISLAND LOOP RD NTH	4.5	\$9,179	60,000	year 2
Guard Rails (alh)	236246	ISLAND LOOP RD NTH	4.5	\$8,742		•
Guard Rails (alh)	236182	LOWER BUCCA ROAD	4	\$71,681	110,000	year 3
Guard Rails (alh)	236230	OLD BUCCA RD	4	\$30,596		•
Guard Rails (alh)	236249	CORAMBA RD	3	\$32,344	110,000	year 4
Guard Rails (alh)	236250	CORAMBA RD	3	\$158,223		•
Guard Rails (alh)	236151	EASTBANK RD	3	\$9,179	110,000	year 5
Guard Rails (alh)	236152	EASTBANK RD	3	\$14,861		
Guard Rails (alh)	236203	FOURTH AVE	3	\$3,497		
Guard Rails (alh)	236167	MANNING AVE	3	\$5,682		
Guard Rails (alh)	236208	SHEPHARDS LANE	3	\$20,980		
Guard Rails (alh)	236125	CORAMBA RD	2	\$100,091	110,000	year 6
Guard Rails (alh)	236126	CORAMBA RD	2	\$129,813	110,000	year 7
Guard Rails (alh)	236204	CORAMBA RD	2	\$34,966	110,000	year 8
Guard Rails (alh)	236214	CORAMBA RD	2	\$162,594	110,000	year 9
Guard Rails (alh)	236215	CORAMBA RD	2	\$13,987		
Guard Rails (alh)	236217	CORAMBA RD	2	\$27,973		
Guard Rails (alh)	236218	CORAMBA RD	2	\$62,940	110,000	year 10
Guard Rails (alh)	236221	CORAMBA RD	2	\$32,344		
Guard Rails (alh)	236222	CORAMBA RD	2	\$67,310		
Guard Rails (alh)	236209	JAMES SMALL DR	2	\$5,245		
Guard Rails (alh)	236210	JAMES SMALL DR	2	\$5,682		
Guard Rails (alh)	236144	LOWER BUCCA ROAD	2	\$10,927	note: with	out the
Guard Rails (alh)	236145	LOWER BUCCA ROAD	2	\$10,490		
Guard Rails (alh)	236146	LOWER BUCCA ROAD	2	\$18,357	srv, no gi	uard rail
Guard Rails (alh)	236147	LOWER BUCCA ROAD	2	\$17,046	could be i	eplaced
Guard Rails (alh)	236148	LOWER BUCCA ROAD	2	\$14,424		•
Guard Rails (alh)	236180	LOWER BUCCA ROAD	2	\$59,006	without o	
Guard Rails (alh)	236181	LOWER BUCCA ROAD	2	\$52,887	other fu	ındıng
Guard Rails (alh)	236238	MOUNT BROWNE RD	2	\$5,245		
Guard Rails (alh)	236239	MOUNT BROWNE RD	2	\$5,682		
Guard Rails (alh)	236120	PACIFC HWY	2	\$6,993		
Guard Rails (alh)	236121	PACIFC HWY	2	\$28,847		
Guard Rails (alh)	236123	SAWTELL RD	2	\$36,278		
Guard Rails (alh)	236206	SHEPHARDS LANE	2	\$2,622		
Guard Rails (alh)	236168	CENTRAL BUCCA RD	1	\$14,424		
Guard Rails (alh)	236169	CENTRAL BUCCA RD	1	\$13,987		
Guard Rails (alh)	236170	CENTRAL BUCCA RD	1	\$3,934		
Guard Rails (alh)	236171	CENTRAL BUCCA RD	1	\$3,497		
Guard Rails (alh)	236172	CENTRAL BUCCA RD	1	\$27,099		
Guard Rails (alh)	236173	CENTRAL BUCCA RD	1	\$34,092		
Guard Rails (alh)	236174	CENTRAL BUCCA RD	1	\$17,046		
Guard Rails (alh)	236175	CENTRAL BUCCA RD	1	\$79,986		
Guard Rails (alh)	236198	COFFS	1	\$57,695		
Guard Rails (alh)	236199	COFFS	1	\$1,748		
Guard Rails (alh)	236200	COFFS	1	\$20,980		
Guard Rails (alh)	236312	COFFS	1	\$20,543		
Guard Rails (alh)	236127	CORAMBA RD	1	\$58,569		
Guard Rails (alh)	236128	CORAMBA RD	1	\$35,403		
Guard Rails (alh)	236129	CORAMBA RD	1	\$16,172		